

Section 8-37bb Report

October 1, 2010 to September 30, 2011

Planning and Research Winter 2011

1	Single Family Home Mortgage Loan Activity by Municipality
2	Single Family Home Mortgage Borrower Income and Ethnic Distribution
3	Single Family Downpayment Assistance Program (DAP) Loan Activity by Municipality
4	Single Family Downpayment Assistance Program (DAP) Borrower Income and Ethnic Distribution
5	Single Family New Construction and Rehabilitation Multifamily Developments Placed-in-Service
6	Multifamily Portfolio Developments' Tenants Profile Private Housing Portfolio
7	Multifamily Portfolio Developments' Tenants Profile State Financed Housing Portfolio
8	Promotion of Fair Housing Choice and Racial and Economic Integration

CHFA Report on Fair Housing Choice, Racial & Economic Integration

October 1, 2010 to September 30, 2011

Single Family Program Activity



Through the Homebuyer Mortgage Program, *CHFA made 1,558 home mortgage loans, totaling \$243.5 million*, in 130 of Connecticut's 169 municipalities. This program provides mortgage assistance loans to low- and moderate-income households purchasing their first home; 37 of these mortgage loans were for newly constructed homes. The Authority continues to focus on increasing homeownership opportunities through special

homeownership programs among military personnel, teachers, and police officers as well as through the Home-of-Your-Own (HOYO) program that allows individuals with dishabilles achieve the dream of homeownership. Of the 1,558 mortgages purchased, **43** loans were to Military, Teacher's, and Police' homebuyer programs that CHFA developed.

Background data on these loans include:

- Military Homeownership Program 19 loans totaling \$3.5 million were made under the Military Homeownership Program to members serving or have had served in the U.S. military. The average loan amount was \$185,734 and the average income was \$62,906.
- Teacher's Mortgage Assistance Program 22 loans totaling \$3.9 million were made under the Teacher's Mortgage Assistance Program to teachers working in priority or transitional school districts or teaching in a subject matter shortage area. The average loan amount was \$179,645 and the average income was \$63,464.
- Police Homeownership Mortgage Program 2 loans totaling \$367,363 were made under the Police Homeownership Mortgage Program fashioned to encourage law enforcement officers to live in the communities where they work by offering home loans at below-market interest rates. The average loan amount was \$183,682 and the average income was \$70,296.
- Home-of-Your-Own (HOYO) Program 1 loan totaling \$150,096 was made under this special program; the average income of the borrower was \$49,056.

Continued:

• The average family income was \$63,046 for borrowers in the Homebuyer Mortgage Program.



66% of all loans were to households below 100% of the Area Median Income (AMI); 39% of all loans were to households with incomes less than 80% of the AMI; minority households make up 35% (553 loans) of all single family home mortgages at CHFA.

 The Downpayment Assistance Program (DAP – 845 loans totaling \$8.9 million. DAP loans provide second mortgages to borrowers, playing a major role in helping CHFA borrowers attain homeownership. The average DAP loan

was \$10,592. The average income of families receiving a DAP loan was \$62,553. Of all DAP second mortgage loans purchased, 68% were provided to households with incomes less than 100% of the AMI; 38% of all loans provided were to households with incomes at or less 80% of the AMI; 38% (323 loans) of all DAP second mortgages were made to minority households.

Single Family Outreach / Marketing Efforts

- Authority staff promoted CHFA Homebuyer Programs with 31 seminars and/or outreach events attended by more than 2,700 individuals. CHFA offered homebuyer training and counseling to educate borrowers on how to apply for CHFA offered programs to help them obtain safe, decent, and affordable housing.
- Authority staff assisted with **11 Legislative-Sponsored Senior Fairs attended by over 1,110** individuals, distributing Reverse Annuity Mortgage (RAM), Homebuyer, and Foreclosure prevention program brochures. Staff also participated in **ten foreclosure prevention fairs and expositions** that were attended by over 3,900 individuals.
- Through the Federal Emergency Homeowners' Loan Program (FEHLP), a foreclosure prevention program launched by the Department of Urban Development (HUD) in April 2010, CHFA was able to assist 968 Connecticut homeowners in in danger of losing their home with \$55 million in allocated funds.

Continued:

• The Authority's' Call Center made **2,340 referrals to housing counseling agencies** for foreclosure prevention counseling services. CHFA's network of counseling agencies served 4,346 clients: 2,137 for pre-purchase counseling and 2,209 for foreclosure prevention counseling.

Multifamily Portfolio

- During this reporting period, **3,461 residents** moved into a CHFA financed multi-family development. Eighty-three percent (83%) were at or below 80% AMI, 66% were at or below 50%, AMI and 51% percent were minority residents.
- As of September 30, 2010, 91% of households in CHFAfinanced rental housing had incomes at or below 80%
 AMI, with 77% at or below 50% AMI and 63% were minority households.




Public State Assisted Portfolio

- Of the **1,436 residents** that moved into a CHFA State Financed Housing development, 99% were at or below 80% of the AMI with 93% of the households at or below 50% AMI. Minority residents accounted for 34% of all households.
- In CHFA's State Financed Housing Portfolio, 99% had incomes at or below 80% AMI with 93% of all households at or below 50% AMI. Minority residents accounted for 32% of all households, as of September 30, 2011.

Additional Activity

 In January 2010, Authority staff completed their yearly revision of the Standards of Design and Construction project manual. The 160-page publication outlines and defines the design process and specific requirements for multifamily developments financed through the Authority. The publication ensures that design and construction documents for each Authority-finance development comply with all Fair Housing Laws.



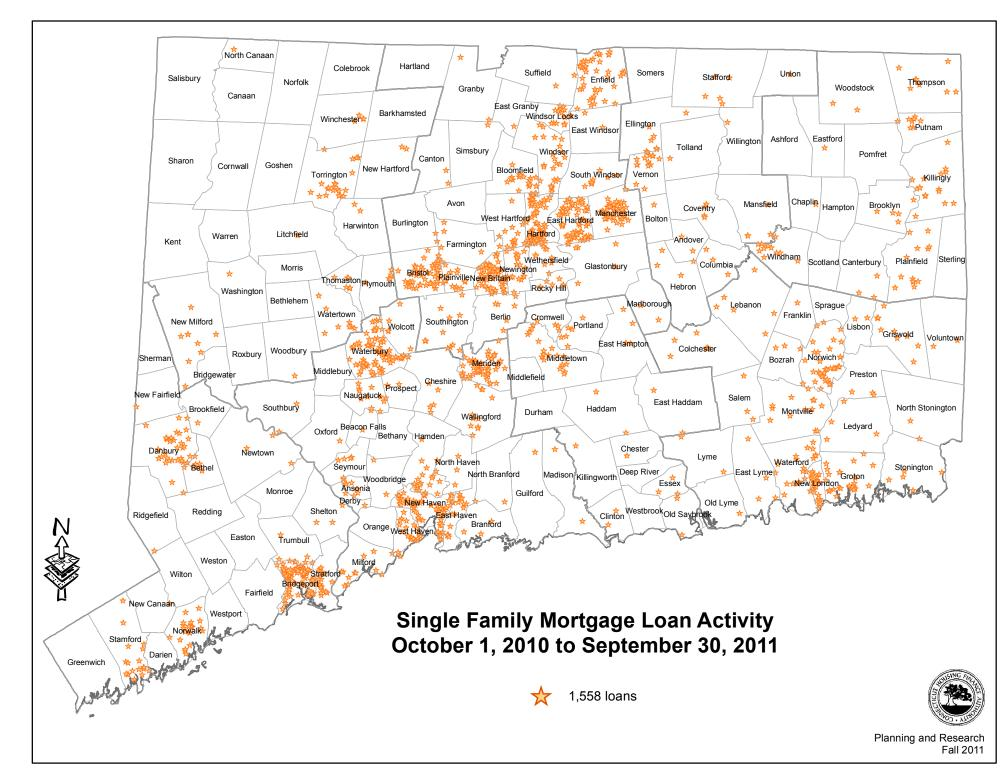
Section One

Single Family

Home Mortgage Loan Activity by Municipality

Section One includes a map showing the location of the 1,558 single-family mortgage loans purchased, followed by a breakdown of the number of loans and the total loan amount within each municipality by census tract.

- Davidhalissing and an an an an an



<u>Municipality</u>	<u>Census Tract</u>	<u># loans</u>	<u>Loan Amount (\$)</u>
Andover	5281	2	\$338,126
Andover Total		2	\$338,126
Ansonia	1251	1	\$163,741
Ansonia	1252	2	\$314,767
Ansonia	1253	4	\$682,789
Ansonia	1254	1	\$201,200
Ansonia Total		8	\$1,362,497
Beacon Falls	3411	2	\$280,500
Beacon Falls Total		2	\$280,500
Porlin	4001	2	660E 202
Berlin Berlin	4001	3 2	\$605,292 \$400,100
Berlin	4002	2	\$383,450
Berlin Total	4003	7	\$1,388,842
Derini Total		,	J1,300,0 4 2
Bethel	2001	1	\$198,828
Bethel	2002	6	\$1,116,226
Bethel Total		7	\$1,315,054
Bloomfield	4711	3	\$362,487
Bloomfield	4712	7	\$1,153,620
Bloomfield	4713	6	\$1,068,570
Bloomfield	4714	2	\$433,301
Bloomfield Total		18	\$3,017,978
Bolton	5291	2	\$372,483
Bolton Total		2	\$372,483
	7404	2	6506 007
Bozrah	7131	3	\$526,297
Bozrah Total		3	\$526,297
Branford	1842	1	\$155,944
Branford	1844	1	\$253,044
Branford	1845	1	\$181,800
Branford Total		3	\$590,788
			. ,
Bridgeport	701	1	\$276,937
Bridgeport	702	2	\$335,278
Bridgeport	706	1	\$76,000
Bridgeport	710	1	\$230,602
Bridgeport	711	2	\$379,700
Bridgeport	719	2	\$296,258
Bridgeport	720	1	\$166,822
Bridgeport	721	2	\$324,512
Bridgeport	722	5	\$627,256
Bridgeport	723	4	\$722,845
Bridgeport	724	2	\$318,366

Bridgeport	725	9	\$1,144,840
Bridgeport	726	6	\$743,117
Bridgeport	727	2	\$275,466
Bridgeport	728	8	\$1,080,197
Bridgeport	729	5	\$763,999
Bridgeport	730	3	\$280,800
Bridgeport	731	9	\$1,025,534
Bridgeport	732	2	\$267,437
Bridgeport	733	3	\$356,420
Bridgeport	734	3	\$431,650
Bridgeport	735	2	\$223,650
Bridgeport	737	2	\$205,715
Bridgeport	738	1	\$136,100
Bridgeport	743	1	\$38,000
Bridgeport	744	6	\$851,475
Bridgeport Total		85	\$11,578,977
Bristol	4051	5	\$782,900
Bristol	4052	4	\$567,006
Bristol	4053	9	\$1,463,343
Bristol	4054	10	\$1,151,130
Bristol	4055	5	\$616,581
Bristol	4056	7	\$962,050
Bristol	4057	1	\$136,900
Bristol	4058	4	\$671,100
Bristol	4059	3	\$584,700
Bristol	4060.01	2	\$296,293
Bristol	4060.02	3	\$526,416
Bristol	4061	1	\$119,800
Bristol Total		54	\$7,878,219
Brookfield	2053	1	\$80,000
Brookfield Total		1	\$80,000
Brooklyn	9051	5	\$867,492
Brooklyn Total		5	\$867,492
Burlington	4101	2	\$278,500
Burlington Total		2	\$278,500
Canterbury	9061	3	\$564,699
Canturbury Total		3	\$564,699
Canton	4641	2	\$320,649
Canton Total		2	\$320,649
Chanlin	8150	1	\$168,516
Chaplin Chaplin Total	0100	1	\$168,516
		Ŧ	910,910
Cheshire	3433	1	\$124,250
Cheshire	3434	4	\$792,405
Cheshire Total		5	\$916,655

Chester	6001	1	\$217,806
Chester Total		1	\$217,806
Clinton	6101	1	\$221,190
Clinton	6103	1	\$209,549
Clinton Total		2	\$430,739
Colchester	7141.01	3	\$577,100
Colchester	7141.02	1	\$130,115
Colchester	7141.03	1	\$152,900
Colchester	7141.04	1	\$180,150
Colchester Total		6	\$1,040,265
Columbia	8601	3	\$563,250
Columbia Total		3	\$563,250
Coventry	8502	4	\$606,428
Coventry Total		4	\$606,428
Cromwell	5701	1	\$141,250
Cromwell	5703	3	\$532,765
Cromwell Total		4	\$674,015
Danbury	2101	1	\$160,000
Danbury	2101	1	\$100,000
Danbury	2102	4	\$674,918
Danbury	2103	4	\$1,206,375
Danbury	2104	2	\$352,000
Danbury	2105	2	\$332,000
Danbury	2100	3	\$615,516
Danbury	2107	6	\$1,003,997
Danbury	2100	0 1	\$296,000
Danbury	2105	1	\$160,000
Danbury	2110	5	\$655,748
Danbury	2112	2	\$438,422
Danbury	2113	3	\$506,800
Danbury Total		37	\$6,473,289
		••	<i>+c)c)</i>
Derby	1201	1	\$209,500
Derby	1202	1	\$154,481
Derby Total		2	\$363,981
			. ,
Eastford	9022	1	\$121,241
Eastford Total		1	\$121,241
	-		
East Granby	4701	1	\$136,249
East Granby Total		1	\$136,249
East Haddam	5951	2	\$434,730
East Haddam Total		2	\$434,730
		-	÷.3-,,,00

East Hampton	5501	2	\$419,250
East Hampton	5502	1	\$207,550
East Hampton Total		3	\$626,800
East Hartford	5101	7	\$1,149,008
East Hartford	5102	1	\$151,000
East Hartford	5103	6	\$870,433
East Hartford	5104	3	\$337,597
East Hartford	5105	4	\$636,903
East Hartford	5106	5	\$567,242
East Hartford	5107	10	\$1,236,425
East Hartford	5108	3	\$349,138
East Hartford	5109	9	\$1,332,826
East Hartford	5110	6	\$955,560
ast Hartford	5111	4	\$741,016
East Hartford	5112	2	\$272,062
ast Hartford	5113	3	\$383,757
East Hartford	5114	6	\$1,062,281
ast Hartford Total		69	\$10,045,248
ast Haven	1802	5	\$800,417
East Haven	1802	1	\$165,700
East Haven	1803	2	\$429,780
ast Haven	1804	2	\$42,780
ast Haven	1806.01	3	\$523,268
ast Haven	1806.02	5	\$598,827
ast Haven Total	1800.02		\$2,762,542
ast naven rotai		10	<i>32,102,3</i> 42
ast Lyme	7161.01	1	\$257,247
ast Lyme	7161.02	1	\$203,650
ast Lyme	7162	2	\$265,150
ast Lyme Total		4	\$726,047
ast Windsor	4841	3	\$421,537
ast Windsor	4842	3	\$389,054
ast Windsor Total		6	\$810,591
llington	5351	1	\$149,900
Illington	5351	6	\$1,035,558
Ilington Total	3332	7	\$1,185,458
Enfield	4802	6	\$943,231
nfield	4803	3	\$459,050
nfield	4804	1	\$151,000
nfield	4805	6	\$820,900
nfield	4806	3	\$408,730
nfield	4807	2	\$293,250
nfield	4808	4	\$662,321
Infield	4809	4	\$639,607
Enfield	4810	2	\$383,298
Infield	4811	3	\$439,629
nfield	4812	5	\$801,093

Enfield Total42\$6,447,609Essex63013\$784,372Essex Total3\$784,372Farmington46012\$423,750Farmington4602,012\$365,650Farmington46034\$534,865Farnington Total46038\$1,324,265Franklin71211\$208,565Fanklin Total1\$208,565Glastonbury5202,011\$172,508Glastonbury5202,021\$226,200Glastonbury52032\$474,900Glastonbury52041\$220,825Glastonbury52051\$132,310Glastonbury52051\$132,310Granby4681.011\$201,700Granby4681.021\$233,900Griswold70916\$960,429Griswold70916\$960,429Griswold70911\$1,692,392Groton7022,012\$174,400Groton70232\$230,800Groton70232\$230,800Groton70242\$230,800Groton70254\$550,280Groton70261\$202,707Groton70271\$14,00,710Groton70281\$202,707Groton70281\$202,707Groton70281\$202,707Groton70301\$202,7	Enfield	4813	3	\$445,500
Essex Total 3 \$784,372 Farmington 4601 2 \$423,750 Farmington 4603 4 \$533,865 Farmington Total 4603 8 \$11,324,265 Franklin 7121 1 \$208,565 Franklin Total 1 \$208,565 Glastonbury 5202,01 1 \$172,508 Glastonbury 5202,02 1 \$226,200 Glastonbury 5203 2 \$474,900 Glastonbury 5204 1 \$226,202 Glastonbury 5204 1 \$226,203 Glastonbury 5204 1 \$226,743 Granby 4681.01 1 \$201,700 Granby 4681.02 1 \$223,900 Granby 4681.02 1 \$204,932 Griswold 7091 6 \$960,429 Griswold 7092 5 \$731,963 Griswold Total 11 \$1,692,392 \$731,963	Enfield Total		42	\$6,447,609
Essex Total 3 \$784,372 Farmington 4601 2 \$423,750 Farmington 4603 4 \$533,865 Farmington Total 4603 8 \$11,324,265 Franklin 7121 1 \$208,565 Franklin Total 1 \$208,565 Glastonbury 5202,01 1 \$172,508 Glastonbury 5202,02 1 \$226,200 Glastonbury 5203 2 \$474,900 Glastonbury 5204 1 \$226,202 Glastonbury 5204 1 \$226,203 Glastonbury 5204 1 \$226,743 Granby 4681.01 1 \$201,700 Granby 4681.02 1 \$223,900 Granby 4681.02 1 \$204,932 Griswold 7091 6 \$960,429 Griswold 7092 5 \$731,963 Griswold Total 11 \$1,692,392 \$731,963	Essex	6301	3	\$784.372
Farmington 4601 2 \$423,750 Farmington 4603 4 \$534,865 Farmington Total 4603 8 \$1,324,265 Franklin 7121 1 \$208,565 Franklin Total 7121 1 \$208,565 Glastonbury 5202.01 1 \$172,508 Glastonbury 5202.02 1 \$226,200 Glastonbury 5203 2 \$474,900 Glastonbury 5205 1 \$1220,825 Glastonbury 5205 1 \$123,210 Granby 4681.01 1 \$201,700 Granby 4681.02 1 \$223,825 Granby 4681.02 1 \$233,900 Granby 4681.02 1 \$204,700 Griswold 7091 6 \$960,429 Griswold 7092 5 \$731,963 Griswold 7092 2 \$230,800 Groton 7022,01 2 \$230,				
Farmington 4602.01 2 \$365,650 Farmington Total 4603 4 \$534,865 Farmington Total 4603 8 \$1,324,265 Franklin 7121 1 \$208,565 Franklin Total 1 \$208,565 Glastonbury 5202.01 1 \$172,508 Glastonbury 5202.02 1 \$226,200 Glastonbury 5203 2 \$474,900 Glastonbury 5204 1 \$220,825 Glastonbury 5205 1 \$132,310 Granby 4681.02 1 \$201,700 Granby 4681.02 1 \$201,700 Granby 4681.02 1 \$21,26,743 Griswold 7091 6 \$960,429 Griswold 7092 5 \$731,963 Griswold 7092 5 \$731,963 Griswold 7092 5 \$731,963 Griswold 7092 5 \$731,963 <				
Farmington 4603 4 \$534,865 Farmington Total 4603 8 \$1,324,265 Franklin 7121 1 \$208,565 Glastonbury 5202.01 1 \$172,508 Glastonbury 5202.02 1 \$226,200 Glastonbury 5203 2 \$474,900 Glastonbury 5204 1 \$226,202 Glastonbury 5203 2 \$474,900 Glastonbury 5204 1 \$220,825 Glastonbury 5205 1 \$132,310 Glastonbury 5205 1 \$233,900 Granby 4681.01 1 \$201,700 Granby Total 2 \$433,600 \$343,600 Griswold 7091 6 \$960,429 Griswold 7092 5 \$731,963 Griswold 7092 5 \$731,963 Groton 7022,01 2 \$174,400 Groton 7023 2 \$2	Farmington	4601	2	\$423,750
Farmington Total 4603 8 \$1,324,265 Franklin 7121 1 \$208,565 Glastonbury 5202.01 1 \$172,508 Glastonbury 5202.02 1 \$226,200 Glastonbury 5203 2 \$474,900 Glastonbury 5203 2 \$474,900 Glastonbury 5205 1 \$132,310 Glastonbury 5205 1 \$132,310 Glastonbury Total 6 \$1,226,743 Granby 4681.01 1 \$201,700 Granby 4681.02 1 \$233,900 Granby Total 2 \$435,600 Griswold 7091 6 \$960,429 Griswold 7092 5 \$731,963 Griswold 7091 6 \$960,429 Griswold 7092 \$5 \$731,963 Groton 7022,01 2 \$174,400 Groton 7023 2 \$230,600	Farmington	4602.01	2	\$365,650
Franklin 7121 1 \$208,565 Franklin Total 1 \$208,565 Glastonbury 5202.02 1 \$226,200 Glastonbury 5203 2 \$474,900 Glastonbury 5203 2 \$474,900 Glastonbury 5203 2 \$474,900 Glastonbury 5204 1 \$220,825 Glastonbury 5205 1 \$132,310 Glastonbury 5205 1 \$132,310 Glastonbury Total 6 \$1,226,743 Granby 4681.02 1 \$233,900 Granby 4681.02 1 \$233,900 Granby Total 2 \$435,600 Griswold 7091 6 \$960,429 Griswold 7092 5 \$731,963 Griswold Total 11 \$1,692,392 Groton 7022.01 2 \$320,600 Groton 7022 1 \$180,250 Groton 7027	Farmington	4603	4	\$534 <i>,</i> 865
Franklin Total 1 \$208,565 Glastonbury 5202.02 1 \$172,508 Glastonbury 5203 2 \$474,900 Glastonbury 5203 2 \$474,900 Glastonbury 5204 1 \$220,825 Glastonbury 5205 1 \$132,310 Granby 4681.01 1 \$201,700 Granby 4681.02 1 \$233,900 Granby 7021 3 \$497,900 Groton 7022.01 2 \$230,800	Farmington Total	4603	8	\$1,324,265
Glastonbury 5202.01 1 \$172,508 Glastonbury 5203 2 \$474,900 Glastonbury 5204 1 \$226,200 Glastonbury 5204 1 \$226,203 Glastonbury 5205 1 \$132,310 Glastonbury Total 6 \$1,226,743 Granby 4681.01 1 \$201,700 Granby 4681.02 1 \$233,900 Granby 7091 6 \$960,429 Griswold 7092 5 \$731,963 Griswold Total 11 \$1,692,392 Groton 7021 3 \$497,900 Groton 7023 2 \$230,800 Groton	Franklin	7121	1	\$208,565
Glastonbury 5202.02 1 \$226,200 Glastonbury 5203 2 \$474,900 Glastonbury 5204 1 \$220,825 Glastonbury 5205 1 \$132,310 Glastonbury Total 6 \$1,226,743 Granby 4681.01 1 \$201,700 Granby 4681.02 1 \$233,900 Granby Total 2 \$4435,600 Griswold 7091 6 \$960,429 Griswold 7092 5 \$731,963 Groton 7021 3 \$497,900 Groton 7022.01 2 \$174,400 Groton 7023 2 \$320,600 Groton 7024 2 \$230,800 Groton 7027 1 \$180,250 Groton 7027 1 \$180,250 Groton 7028 11 \$1,400,710 Groton 7030 1 \$202,676 Groton 7033	Franklin Total		1	\$208,565
Glastonbury 5202.02 1 \$226,200 Glastonbury 5203 2 \$474,900 Glastonbury 5204 1 \$220,825 Glastonbury 5205 1 \$132,310 Glastonbury Total 6 \$1,226,743 Granby 4681.01 1 \$201,700 Granby 4681.02 1 \$233,900 Granby Total 2 \$4435,600 Griswold 7091 6 \$960,429 Griswold 7092 5 \$731,963 Groton 7021 3 \$497,900 Groton 7022.01 2 \$174,400 Groton 7023 2 \$320,600 Groton 7024 2 \$230,800 Groton 7027 1 \$180,250 Groton 7027 1 \$180,250 Groton 7028 11 \$1,400,710 Groton 7030 1 \$202,676 Groton 7033				
Glastonbury 5203 2 \$474,900 Glastonbury 5204 1 \$220,825 Glastonbury 5205 1 \$132,310 Glastonbury Total 6 \$1,226,743 Granby 4681.01 1 \$201,700 Granby 4681.02 1 \$233,900 Granby Total 2 \$4435,600 Griswold 7091 6 \$960,429 Griswold 7092 5 \$731,963 Groton 7021 3 \$497,900 Groton 7022.01 2 \$174,400 Groton 7023 2 \$230,800 Groton 7024 2 \$230,800 Groton 7027 1 \$180,250 Groton 7028 11 \$1,400,710 Groton 7030 1 \$202,707 Groton 7033 1 \$204,676 Groton 7030 1 \$204,676 Groton 7033	Glastonbury	5202.01	1	\$172,508
Glastonbury 5204 1 \$220,825 Glastonbury Total 6 \$132,310 Granby 4681.01 1 \$201,700 Granby 4681.02 1 \$233,900 Granby Total 2 \$435,600 Griswold 7091 6 \$960,429 Griswold 7092 5 \$731,963 Groton 7021 3 \$497,900 Groton 7022.01 2 \$174,400 Groton 7022,01 2 \$174,400 Groton 7023 2 \$230,800 Groton 7024 2 \$230,800 Groton 7025 4 \$550,280 Groton 7027 1 \$180,250 Groton 7030 1 \$202,707 Groton 7030 1 \$204,676 Groton 7030 1 \$204,676 Groton 7033 1 \$116,850 Haddam 5901 3 </td <td>Glastonbury</td> <td>5202.02</td> <td>1</td> <td>\$226,200</td>	Glastonbury	5202.02	1	\$226,200
Glastonbury 5205 1 \$132,310 Glastonbury Total 6 \$1,226,743 Granby 4681.01 1 \$201,700 Granby 4681.02 1 \$233,900 Granby Total 2 \$435,600 Griswold 7091 6 \$960,429 Griswold 7092 5 \$731,963 Griswold Total 11 \$1,692,392 Groton 7021 3 \$497,900 Groton 7022.01 2 \$174,400 Groton 7023 2 \$320,600 Groton 7024 2 \$230,800 Groton 7025 4 \$550,280 Groton 7027 1 \$180,250 Groton 7028 11 \$1,400,710 Groton 7030 1 \$202,707 Groton 7030 1 \$204,676 Groton 7030 1 \$16,850 Haddam 5901 3	Glastonbury	5203	2	\$474,900
Glastonbury Total 6 \$1,226,743 Granby 4681.01 1 \$201,700 Granby 4681.02 1 \$233,900 Granby Total 2 \$435,600 Griswold 7091 6 \$960,429 Griswold 7092 5 \$731,963 Griswold 7092 5 \$731,963 Griswold Total 11 \$1,692,392 Groton 7022.01 2 \$174,400 Groton 7023 2 \$320,600 Groton 7024 2 \$230,800 Groton 7025 4 \$550,280 Groton 7027 1 \$180,250 Groton 7028 11 \$1,400,710 Groton 7030 1 \$204,676 Groton 7053 1 \$204,676 Groton Total 27 \$3,762,323 Guilford 1903.03 1 \$116,850 Haddam 5901 3 \$632	Glastonbury	5204	1	\$220,825
Granby 4681.01 1 \$201,700 Granby 4681.02 1 \$233,900 Granby Total 2 \$435,600 Griswold 7091 6 \$960,429 Griswold 7092 5 \$731,963 Griswold 7092 5 \$731,963 Griswold Total 11 \$1,692,392 Groton 7021 3 \$497,900 Groton 7022.01 2 \$174,400 Groton 7023 2 \$320,600 Groton 7024 2 \$230,800 Groton 7025 4 \$550,280 Groton 7027 1 \$180,250 Groton 7028 11 \$1,400,710 Groton 7030 1 \$202,707 Groton 7033 1 \$204,676 Groton 7053 1 \$204,676 Guilford 1903.03 1 \$116,850 Haddam 5901 3		5205	1	\$132,310
Granby 4681.02 1 \$233,900 Granby Total 2 \$435,600 Griswold 7091 6 \$960,429 Griswold 7092 5 \$731,963 Griswold Total 11 \$1,692,392 Groton 7021 3 \$497,900 Groton 7022.01 2 \$174,400 Groton 7023 2 \$320,600 Groton 7024 2 \$230,800 Groton 7025 4 \$550,280 Groton 7027 1 \$180,250 Groton 7028 11 \$1,400,710 Groton 7030 1 \$202,707 Groton 7030 1 \$202,707 Groton Total 27 \$3,762,323 Guilford 1903.03 1 \$116,850 Guilford Total 1 \$116,850 \$632,238 Haddam 5901 3 \$632,238 Hamden 1651 1	Glastonbury Total		6	\$1,226,743
Granby 4681.02 1 \$233,900 Granby Total 2 \$435,600 Griswold 7091 6 \$960,429 Griswold 7092 5 \$731,963 Griswold Total 11 \$1,692,392 Groton 7021 3 \$497,900 Groton 7022.01 2 \$174,400 Groton 7023 2 \$320,600 Groton 7024 2 \$230,800 Groton 7025 4 \$550,280 Groton 7027 1 \$180,250 Groton 7028 11 \$1,400,710 Groton 7030 1 \$202,707 Groton 7030 1 \$202,707 Groton Total 27 \$3,762,323 Guilford 1903.03 1 \$116,850 Guilford Total 1 \$116,850 \$632,238 Haddam 5901 3 \$632,238 Hamden 1651 1		1001.01		6204 7 00
Granby Total 2 \$435,600 Griswold 7091 6 \$960,429 Griswold 7092 5 \$731,963 Griswold Total 11 \$1,692,392 Groton 7021 3 \$497,900 Groton 7022.01 2 \$174,400 Groton 7023 2 \$320,600 Groton 7024 2 \$230,800 Groton 7025 4 \$550,280 Groton 7027 1 \$180,250 Groton 7028 11 \$1,400,710 Groton 7030 1 \$202,707 Groton 7053 1 \$204,676 Groton Total 27 \$3,762,323 Guilford 1903.03 1 \$116,850 Haddam 5901 3 \$632,238 Haddam 5901 3 \$632,238 Haddam 1651 1 \$133,100 Hamden 1652 1 \$25				
Griswold 7091 6 \$960,429 Griswold 7092 5 \$731,963 Griswold Total 11 \$1,692,392 Groton 7021 3 \$497,900 Groton 7021 2 \$174,400 Groton 7022.01 2 \$174,400 Groton 7023 2 \$320,600 Groton 7024 2 \$230,800 Groton 7025 4 \$550,280 Groton 7027 1 \$180,250 Groton 7028 11 \$1,400,710 Groton 7030 1 \$202,707 Groton 7033 1 \$204,676 Groton 7053 1 \$204,676 Groton Total 27 \$3,762,323 Guilford 1903.03 1 \$116,850 Haddam 5901 3 \$632,238 Haddam 5901 3 \$632,238 Hamden 1651 1		4681.02		
Griswold 7092 5 \$731,963 Griswold Total 11 \$1,692,392 Groton 7021 3 \$497,900 Groton 7022.01 2 \$174,400 Groton 7023 2 \$320,600 Groton 7024 2 \$230,800 Groton 7025 4 \$550,280 Groton 7027 1 \$180,250 Groton 7028 11 \$1,400,710 Groton 7030 1 \$202,707 Groton 7053 1 \$204,676 Groton 7053 1 \$204,676 Groton Total 27 \$3,762,323 Guilford 1903.03 1 \$116,850 Haddam 5901 3 \$632,238 Haddam 5901 3 \$632,238 Hamden 1652 1 \$255,845 Hamden 1653 2 \$295,763 Hamden 1654 1	Granby Total		2	\$435,600
Griswold Total 11 \$1,692,392 Groton 7021 3 \$497,900 Groton 7022.01 2 \$174,400 Groton 7023 2 \$320,600 Groton 7024 2 \$230,800 Groton 7025 4 \$550,280 Groton 7027 1 \$180,250 Groton 7028 11 \$1,400,710 Groton 7030 1 \$202,707 Groton 7030 1 \$202,707 Groton 7053 1 \$204,676 Groton Total 27 \$3,762,323 Guilford 1903.03 1 \$116,850 Haddam 5901 3 \$632,238 Haddam 5901 3 \$632,238 Hamden 1651 1 \$133,100 Hamden 1652 1 \$255,845 Hamden 1653 2 \$295,763 Hamden 1654 1	Griswold	7091	6	\$960,429
Groton 7021 3 \$497,900 Groton 7022.01 2 \$174,400 Groton 7023 2 \$320,600 Groton 7024 2 \$230,800 Groton 7025 4 \$550,280 Groton 7027 1 \$180,250 Groton 7028 11 \$1,400,710 Groton 7030 1 \$202,707 Groton 7030 1 \$202,707 Groton 7053 1 \$204,676 Groton Total 27 \$3,762,323 Guilford 1903.03 1 \$116,850 Haddam 5901 3 \$632,238 Haddam Total 1 \$113,100 Hamden 1651 1 \$133,100 Hamden 1652 1 \$255,845 Hamden 1653 2 \$295,763 Hamden 1654 1 \$191,900 Hamden 1655 2	Griswold	7092	5	
Groton 7022.01 2 \$174,400 Groton 7023 2 \$320,600 Groton 7024 2 \$230,800 Groton 7025 4 \$550,280 Groton 7027 1 \$180,250 Groton 7028 11 \$1,400,710 Groton 7030 1 \$202,707 Groton 7053 1 \$204,676 Groton Total 27 \$3,762,323 Guilford 1903.03 1 \$116,850 Haddam 5901 3 \$632,238 Haddam Total 1 \$113,100 Hamden 1651 1 \$133,100 Hamden 1652 1 \$255,845 Hamden 1653 2 \$295,763 Hamden 1653 2 \$295,763 Hamden 1654 1 \$191,900 Hamden 1655 2 \$304,700	Griswold Total		11	\$1,692,392
Groton 7022.01 2 \$174,400 Groton 7023 2 \$320,600 Groton 7024 2 \$230,800 Groton 7025 4 \$550,280 Groton 7027 1 \$180,250 Groton 7028 11 \$1,400,710 Groton 7030 1 \$202,707 Groton 7053 1 \$204,676 Groton Total 27 \$3,762,323 Guilford 1903.03 1 \$116,850 Haddam 5901 3 \$632,238 Haddam Total 1 \$113,100 Hamden 1651 1 \$133,100 Hamden 1652 1 \$255,845 Hamden 1653 2 \$295,763 Hamden 1653 2 \$295,763 Hamden 1654 1 \$191,900 Hamden 1655 2 \$304,700				
Groton 7023 2 \$320,600 Groton 7024 2 \$230,800 Groton 7025 4 \$550,280 Groton 7027 1 \$180,250 Groton 7028 11 \$1,400,710 Groton 7030 1 \$202,707 Groton 7053 1 \$204,676 Groton Total 27 \$3,762,323 Guilford 1903.03 1 \$116,850 Guilford Total 1 \$116,850 Haddam 5901 3 \$632,238 Haddam Total 1 \$113,100 Hamden 1651 1 \$133,100 Hamden 1652 1 \$255,845 Hamden 1653 2 \$295,763 Hamden 1654 1 \$191,900 Hamden 1655 2 \$304,700	Groton	7021	3	\$497,900
Groton 7024 2 \$230,800 Groton 7025 4 \$550,280 Groton 7027 1 \$180,250 Groton 7028 11 \$1,400,710 Groton 7030 1 \$202,707 Groton 7053 1 \$202,707 Groton 7053 1 \$204,676 Groton Total 27 \$3,762,323 Guilford 1903.03 1 \$116,850 Guilford Total 1 \$116,850 Haddam 5901 3 \$632,238 Haddam Total 3 \$632,238 Hamden 1651 1 \$133,100 Hamden 1652 1 \$255,845 Hamden 1653 2 \$295,763 Hamden 1654 1 \$191,900 Hamden 1655 2 \$304,700	Groton	7022.01	2	\$174,400
Groton 7025 4 \$550,280 Groton 7027 1 \$180,250 Groton 7028 11 \$1,400,710 Groton 7030 1 \$202,707 Groton 7053 1 \$202,707 Groton 7053 1 \$204,676 Groton Total 27 \$3,762,323 Guilford 1903.03 1 \$116,850 Guilford Total 1 \$116,850 Haddam 5901 3 \$632,238 Haddam Total 3 \$632,238 Hamden 1651 1 \$133,100 Hamden 1652 1 \$255,845 Hamden 1653 2 \$295,763 Hamden 1654 1 \$191,900 Hamden 1655 2 \$304,700	Groton	7023	2	\$320,600
Groton 7027 1 \$180,250 Groton 7028 11 \$1,400,710 Groton 7030 1 \$202,707 Groton 7053 1 \$204,676 Groton Total 27 \$3,762,323 Guilford 1903.03 1 \$116,850 Guilford Total 1 \$116,850 Haddam 5901 3 \$632,238 Haddam Total 1 \$113,100 Hamden 1651 1 \$133,100 Hamden 1652 1 \$255,845 Hamden 1653 2 \$295,763 Hamden 1654 1 \$191,900 Hamden 1655 2 \$304,700		7024	2	
Groton 7028 11 \$1,400,710 Groton 7030 1 \$202,707 Groton 7053 1 \$204,676 Groton Total 27 \$3,762,323 Guilford 1903.03 1 \$116,850 Guilford Total 1 \$116,850 Haddam 5901 3 \$632,238 Haddam Total 1 \$133,100 Hamden 1651 1 \$133,100 Hamden 1652 1 \$255,845 Hamden 1653 2 \$295,763 Hamden 1654 1 \$191,900 Hamden 1655 2 \$304,700	Groton		4	
Groton 7030 1 \$202,707 Groton 7053 1 \$204,676 Groton Total 27 \$3,762,323 Guilford 1903.03 1 \$116,850 Guilford Total 1 \$116,850 Haddam 5901 3 \$632,238 Haddam 5901 3 \$632,238 Hamden 1651 1 \$133,100 Hamden 1652 1 \$255,845 Hamden 1653 2 \$295,763 Hamden 1654 1 \$191,900 Hamden 1655 2 \$304,700				
Groton 7053 1 \$204,676 Groton Total 27 \$3,762,323 Guilford 1903.03 1 \$116,850 Guilford Total 1 \$116,850 Haddam 5901 3 \$632,238 Haddam Total 3 \$632,238 Hamden 1651 1 \$133,100 Hamden 1652 1 \$255,845 Hamden 1653 2 \$295,763 Hamden 1655 2 \$304,700				
Groton Total 27 \$3,762,323 Guilford 1903.03 1 \$116,850 Guilford Total 1 \$116,850 Haddam 5901 3 \$632,238 Haddam Total 3 \$632,238 Hamden 1651 1 \$133,100 Hamden 1652 1 \$255,845 Hamden 1653 2 \$295,763 Hamden 1654 1 \$191,900 Hamden 1655 2 \$304,700				
Guilford 1903.03 1 \$116,850 Guilford Total 1 \$116,850 Haddam 5901 3 \$632,238 Haddam Total 3 \$632,238 Hamden 1651 1 \$133,100 Hamden 1652 1 \$255,845 Hamden 1653 2 \$295,763 Hamden 1654 1 \$191,900 Hamden 1655 2 \$304,700		7053		
Guilford Total 1 \$116,850 Haddam 5901 3 \$632,238 Haddam Total 3 \$632,238 Hamden 1651 1 \$133,100 Hamden 1652 1 \$255,845 Hamden 1653 2 \$295,763 Hamden 1654 1 \$191,900 Hamden 1655 2 \$304,700	Groton Total		27	\$3,762,323
Haddam59013\$632,238Haddam Total3\$632,238Hamden16511\$133,100Hamden16521\$255,845Hamden16532\$295,763Hamden16541\$191,900Hamden16552\$304,700	Guilford	1903.03	1	
Haddam Total3\$632,238Hamden16511\$133,100Hamden16521\$255,845Hamden16532\$295,763Hamden16541\$191,900Hamden16552\$304,700	Guilford Total		1	\$116,850
Haddam Total3\$632,238Hamden16511\$133,100Hamden16521\$255,845Hamden16532\$295,763Hamden16541\$191,900Hamden16552\$304,700	Haddam	5901	3	\$632,238
Hamden16511\$133,100Hamden16521\$255,845Hamden16532\$295,763Hamden16541\$191,900Hamden16552\$304,700				
Hamden16521\$255,845Hamden16532\$295,763Hamden16541\$191,900Hamden16552\$304,700				
Hamden16532\$295,763Hamden16541\$191,900Hamden16552\$304,700	Hamden	1651	1	\$133,100
Hamden16541\$191,900Hamden16552\$304,700	Hamden	1652	1	\$255,845
Hamden 1655 2 \$304,700	Hamden	1653	2	\$295,763
	Hamden	1654	1	
Hamden 1656 3 \$400,424		1655		
	Hamden	1656	3	\$400,424

Hamden	1657	5	\$739,011
Hamden	1658.01	1	\$109,200
Hamden	1658.02	1	\$187,100
Hamden	1659	2	\$313,506
Hamden	1660.01	1	\$171,000
Hamden Total		20	\$3,101,549
Hartford	5001	1	\$155,944
Hartford	5002	1	\$136,350
Hartford	5004	7	\$936,953
Hartford	5005	1	\$68,100
Hartford	5009	1	\$150,995
Hartford	5010	2	\$151,262
Hartford	5011	3	\$357,101
Hartford	5014	1	\$124,072
Hartford	5015	2	\$272,123
Hartford	5023	11	\$1,599,667
Hartford	5024	2	\$358,051
Hartford	5025	2	\$373,837
Hartford	5026	5	\$839,575
Hartford	5027	4	\$785,332
Hartford	5028	1	\$155,900
Hartford	5029	1	\$228,967
Hartford	5030	2	\$258,458
Hartford	5031	2	\$171,401
Hartford	5033	2	\$420,950
Hartford	5034	2	\$425,850
Hartford	5035	1	\$164,715
Hartford	5039	14	\$1,675,991
Hartford	5040	4	\$690,554
Hartford	5044	3	\$776,400
Hartford	5045	2	\$305,064
Hartford	5047	10	\$1,219,133
Hartford	5048	8	\$1,184,193
Hartford	5049	4	\$518,840
Hartford Total		99	\$14,505,776
Harwinton	2983	2	\$312,326
Harwinton Total	2303	2	\$312,326
Hobron	E061	Л	\$747,746
Hebron	5261	4	\$747,746 \$747,746
Hebron Total		4	ş/4/,/46
Killingly	9041	10	\$1,458,287
Killingly	9044	3	\$503,900
Killingly	9045	8	\$988,620
Killingly	9071	1	\$180,300
Killingly Total		22	\$3,131,107
Killingworth	6401	1	\$269,500
Killingworth Total		1	\$269,500

Laborar	8701	c	¢1,000,000
Lebanon	8701	6	\$1,022,600
Lebanon Total		6	\$1,022,600
Ledyard	7011	1	\$126,704
Ledyard	7012	7	\$1,187,750
Ledyard Total		8	\$1,314,454
Lisbon	7101	2	\$374,750
Lisbon Total		2	\$374,750
		-	<i>qci iji cc</i>
Litchfield	3005	1	\$123,114
Litchfield Total		1	\$123,114
Lyme	6501	2	\$445,346
Lyme Total	0001	2	\$445,346
Lynne rotar		2	Ş445,540
Madison	1942.02	2	\$563,265
Madison Total		2	\$563,265
			,,
Manchester	5142	5	\$621,579
Manchester	5143	6	\$849,761
Manchester	5144	9	\$1,364,863
Manchester	5145	12	\$1,858,538
Manchester	5146	5	\$754,250
Manchester	5147	1	\$136,450
Manchester	5148	7	\$983,224
Manchester	5149	1	\$145,715
Manchester	5151.01	2	\$246,500
Manchester	5151.02	1	\$186,785
Manchester	5152	2	\$333,855
Manchester Total		51	\$7,481,520
Mansfield	8811	1	\$208,000
Mansfield	8815	4	\$729,569
Mansfield Total		5	\$937,569
Marylla analysis	5244	2	¢ 44 4 650
Marlborough	5241	2 2	\$414,650
Marlborough Total		2	\$414,650
Meriden	1703	1	\$155,500
Meriden	1704	4	\$576,496
Meriden	1705	8	\$1,354,581
Meriden	1706	3	\$398,072
Meriden	1707	5	\$674,563
Meriden	1708	4	\$595,008
Meriden	1709	5	\$658,906
Meriden	1710	1	\$121,800
Meriden	1711	9	\$1,457,558
Meriden	1712	4	\$492,840
Meriden	1713	3	\$372,200
Meriden	1714	1	\$140,550
Meriden	1715	3	\$359,037

			4000
Meriden	1716	4	\$606,551
Meriden	1717	3	\$480,292
Meriden Total		58	\$8,443,954
Middletown	5411	1	\$155,900
Middletown	5412	1	\$220,000
Middletown	5413	5	\$537,649
Middletown	5414	3	\$518,550
Middletown	5415	1	\$220,200
Middletown	5417	2	\$282,800
Middletown	5419	3	\$504,129
Middletown	5420	3	\$552,563
Middletown	5421	1	\$185,150
Middletown Total		20	\$3,176,941
Milford	1503	2	\$360,300
Milford	1504	3	\$595,650
Milford	1506	2	\$289,000
Milford	1507	1	\$207,600
Milford	1508	1	\$160,817
Milford	1509	1	\$209,549
Milford	1510	1	\$215,130
Milford	1512	1	\$224,169
Milford Total		12	\$2,262,215
Montville	6951	8	\$1,174,324
Montville	6952	1	\$211,450
Montville	6952.01	5	\$865,591
Montville	6952.02	3	\$503,722
Montville Total		17	\$2,755,087
Navaatusli	2454	4	¢151 101
Naugatuck	3451	1	\$154,424
Naugatuck	3452.01	1	\$141,800
Naugatuck	3452.02	6	\$1,160,968
Naugatuck	3453	1	\$132,400
Naugatuck	3454	3	\$377,100
Naugatuck Total		12	\$1,966,692
New Britain	4153	1	\$146,147
New Britain	4154	7	\$947,236
New Britain	4156	4	\$634,706
New Britain	4157	4	\$493,155
New Britain	4158	1	\$207,209
New Britain	4159	2	\$299,600
New Britain	4160	5	\$690,841
New Britain	4161	1	\$92,050
New Britain	4162	1	\$102,300
New Britain	4163	3	\$420,575
New Britain	4164	3	\$519,215
New Britain	4165	5	\$656,759
New Britain	4165	2	\$242,850
New Britain	4166	11	\$1,418,230
	4107	11	γ1,410,23U

CHFA Single Family Loans

C.G.S. 8-37bb Report

New Britain	4168	6	\$727,767
New Britain	4172	2	\$345,083
New Britain	4174	3	\$502,408
New Britain	4175	4	\$554,170
New Britain Total		65	\$9,000,301
New Fairfield	2201	1	\$172,000
New Fairfield Total		1	\$172,000
New Hartford	3061	2	\$258,465
New Hartfiord Total		2	\$258,465
New Haven	1404	1	\$93,600
New Haven	1405	3	\$477,573
New Haven	1406	2	\$254,100
New Haven	1408	1	\$157,282
New Haven	1409	5	\$893,560
New Haven	1410	3	\$589,445
New Haven	1411	5	\$1,065,339
New Haven	1412	4	\$559,950
New Haven	1414	5	\$778,146
New Haven	1415	3	\$220,426
New Haven	1416	3	\$451,444
New Haven	1420	1	\$341,100
New Haven	1423	2	\$276,370
New Haven	1424	2	\$294,700
New Haven	1425	3	\$494,318
New Haven	1426	5	\$939,715
New Haven	1426.01	5	\$826,396
New Haven	1426.02	2	\$227,511
New Haven	1427	5	\$732,081
New Haven	1428	8	\$1,405,933
New Haven	1805	1	\$96,455
New Haven Total		69	\$11,175,444
Newington	4941	3	\$487,789
Newington	4942.01	2	\$285 <i>,</i> 486
Newington	4943	3	\$533,950
Newington	4944	4	\$650,204
Newington	4945	3	\$591,804
Newington	4946	3	\$564,146
Newington Total		18	\$3,113,379
New London	6901	2	\$199,781
New London	6903	11	\$1,402,224
New London	6904	4	\$521,394
New London	6905	3	\$394,760
New London	6907	1	\$121,831
New London	6908	4	\$384,845
New London	6909	9	\$1,648,572
New London Total		34	\$4,673,407

New Milford	2532	3	\$563,668
New Milford	2533	1	\$183,721
New Milford	2534	2	\$345,600
New Milford	2535	3	\$405,458
New Milford Total		9	\$1,498,447
Newtown	2301	1	\$208,785
Newtown	2305	3	\$809,309
Newtown Total	2305	4	\$1,018,114
Newtown Total		-	Ş1,010,11 4
North Branford	1861	2	\$360,150
North Branford Total		2	\$360,150
North Canaan	2602	1	\$172,100
North Canaan Total	2002	1	\$172,100
		1	\$172,100
North Haven	1671	1	\$246,678
North Haven	1672.01	1	\$172,400
North Haven	1672.02	1	\$185,150
North Haven	1673	1	\$80,300
North Haven Total		4	\$684,528
North Stonington	7071	2	\$309,900
North Stonington Total	7071	2	\$309,900
North Storington Total		2	\$303,900
Norwalk	425	1	\$227,600
Norwalk	426	1	\$110,000
Norwalk	427	1	\$194,000
Norwalk	428	1	\$198,000
Norwalk	430	2	\$485,750
Norwalk	431	2	\$553,050
Norwalk	433	1	\$315,700
Norwalk	434	5	\$614,500
Norwalk	435	2	\$535,700
Norwalk	438	3	\$540,980
Norwalk	439	1	\$250,000
Norwalk	440	2	\$313,450
Norwalk	441	1	\$133,200
Norwalk	445	1	\$110,500
Norwalk Total		24	\$4,582,430
Norwich	6961	3	\$454,254
Norwich	6962	5	\$670,777
Norwich	6963	2	\$360,500
Norwich	6964	8	\$1,156,347
Norwich	6965	2	\$209,873
Norwich	6966	6	\$982,923
Norwich	6967	6	\$699,504
Norwich	6968	1	\$143,073
Norwich	6970	3	\$393,458
Norwich Total		36	\$5,070,709
			, - , , - 50

Old Lyme	6601.02	1	\$217,800
Old Lyme Total		1	\$217,800
Old Saybrook	6701	1	\$216,837
Old Saybrook	6702	1	\$187,052
Old Saybrook Total		2	\$403,889
	2464		
Oxford	3461	1	\$156,718
Oxford Total		1	\$156,718
Plainfield	9071	1	\$176,585
Plainfield	9072	6	\$829,758
Plainfield	9073	7	\$960,665
Plainfield Total		14	\$1,967,008
Plainville	4204	4	\$712,166
Plainville	4205	2	\$343,877
Plainville	4206	3	\$462,034
Plainville	4207	4	\$728,455
Plainville Total		13	\$2,246,532
Plymouth	4254	4	\$582 , 226
Plymouth	4255	2	\$312 <i>,</i> 463
Plymouth Total		6	\$894,689
Pomfret	9025	1	\$208,000
Pomfret Total	5625	1	\$208,000
		_	+,
Portland	5601	2	\$357,550
Portland	5602	4	\$630,394
Portland Total		6	\$987,944
Preston		3	\$515,200
Preston Total		3	\$515,200
		·	<i>+,</i>
Prospect	3471	1	\$209,500
Prospect	3472	1	\$172,000
Prospect Total		2	\$381,500
Putnam	9031	6	\$805,445
Putnam	9032	1	\$187,600
Putnam Total		7	\$993,045
Ridgefield	2454	1	\$299,475
Ridgefield Total		1	\$299,475
Rocky Hill	4901	3	\$386,015
Rocky Hill	4903.01	1	\$265,300
Rocky Hill	4903.02	1	\$187,100
Rocky Hill	5242	1	\$167,690
Rocky Hill Total		6	\$1,006,105

Salem	7151	3	\$553,057
Salem Total		3	\$553,057
Seymour	1302	5	\$809,879
Seymour Total		5	\$809,879
Shelton	1103.01	2	\$339,050
Shelton	1104	1	\$205,200
Shelton Total		3	\$544,250
Simsbury	4662.01	1	\$192,350
Simsbury Total		1	\$192,350
Southbury	3481.21	2	\$406,000
Southbury Total		2	\$406,000
		_	
Southington	4301	1	\$116,860
Southington	4302.02	2	\$389,250
Southington	4303.01	4	\$572,023
Southington	4303.02	2	\$332,300
Southington	4304	1	\$197,300
Southington	4305	3	\$552,200
Southington	4306	2	\$392,658
Southington Total		15	\$2,552,591
		_	4
South Windsor	4871	1	\$175,600
South Windsor	4872	2	\$527,699
South Windsor	4874	1	\$184,208
South Windsor	4875	6	\$667,479
South Windsor Total		10	\$1,554,986
Crane and	71.01	1	¢140.000
Sprague	7101	1	\$148,006
Sprague	7111	1	\$202,200
Sprague Total		2	\$350,206
Stafford	8901	1	\$96,203
Stafford	8901	8	\$90,205 \$1,274,735
Stafford Total	6502	<u> </u>	\$1,370,938
		9	\$1,370,538
Stamford	201	1	\$160,000
Stamford	201	1	\$350,368
Stamford	209	1	\$202,400
Stamford	203	1	\$256,000
Stamford	211	2	\$477,800
Stamford	215	2 9	\$1,485,723
Stamford	215	9	\$1,485,723 \$192,000
Stamford		3	
	218.02		\$325,000
Stamford Stamford	219	1 1	\$300,980 \$311,200
	221		\$311,200
Stamford	222	1	\$187,600
Stamford Total		22	\$4,249,071

CHFA Single Family Loans


Stonington	7022	1	\$228,350
Stonington	7051	3	\$495,610
Stonington	7052	3	\$688,535
Stonington Total		7	\$1,412,495
Stratford	801	3	\$513,132
Stratford	802	4	\$640,118
Stratford	804	5	\$680,201
Stratford	807	1	\$256,545
Stratford	809	3	\$563,778
Stratford	810	2	\$355,747
Stratford	811	1	\$169,878
Stratford Total		19	\$3,179,399
Suffield	4771	2	\$219,400
Suffield Total		2	\$219,400
Thomaston	3491	7	\$1,109,162
Thomaston Total		7	\$1,109,162
Thompson	9001	5	\$796,419
Thompson	9002	3	\$492,400
Thompson Total		8	\$1,288,819
Tolland	5331	1	\$179,000
Tolland Total		1	\$179,000
			. ,
Torrington	3101	6	\$856,837
Torrington	3104	3	\$431,920
Torrington	3106.01	4	\$580,899
Torrington	3106.02	1	\$77,800
Torrington	3107	3	\$348,932
Torrington	3108.02	3	\$499,800
Torrington	3202	1	\$102,240
Torrington Total		21	\$2,898,428
		_	
Trumbull	902	1	\$321,600
Trumbull	903	1	\$240,000
Trumbull	905	2	\$346,846
Trumbull Total		4	\$908,446
Vernon	5301	1	\$150,852
Vernon	5302	6	\$773,063
Vernon	5303.01	3	\$330,550
Vernon	5304	2	\$427,500
Vernon	5305	2	\$298,162
Vernon	5306	1	\$178,360
Vernon Total		15	\$2,158,487
Voluntown	7081	2	\$407,350
Voluntown Total	1001	2	\$407,350 \$407,350
V SIGILOWIT TOLDI		2	9407,33U

CHFA Single Family Loans

Wallingford	1752	1	\$162,750
Wallingford	1753	4	\$655,304
Wallingford	1754	4	\$698,438
Wallingford	1758	1	\$243,650
Wallingford	1759	1	\$100,000
Wallingford Total		11	\$1,860,142
Washington	2671	1	\$282,600
Washington Total	2071	1	\$282,600
		-	<i>+</i> ,
Waterbury	3502	1	\$77,850
Waterbury	3504	1	\$119,150
Waterbury	3508	3	\$615,800
Waterbury	3509	1	\$107,674
Waterbury	3510	2	\$202,726
Waterbury	3511	4	\$420,764
Waterbury	3512	3	\$300,595
Waterbury	3513	5	\$547,169
Waterbury	3514	5	\$473,541
Waterbury	3515	4	\$362,517
Waterbury	3516.01	5	\$594 <i>,</i> 333
Waterbury	3516.02	7	\$811,001
Waterbury	3518	1	\$153,000
Waterbury	3519	1	\$268,000
Waterbury	3520	6	\$799,232
Waterbury	3523	1	\$65,050
Waterbury	3524	3	\$510,421
Waterbury	3525	9	\$1,356,426
Waterbury	3526	2	\$269,650
Waterbury	3527.01	3	\$322,531
Waterbury	3527.02	12	\$1,538,455
Waterbury	3528	3	\$403,426
Waterbury Total		82	\$10,319,312
Waterford	6933	4	\$700,505
Waterford	6934	6	\$1,050,920
Waterford	6936	7	\$1,163,803
Waterford	6937	3	\$468,346
Waterford Total		20	\$3,383,574
Watertown	3602	3	\$532,550
Watertown	3603	5	\$936,508
Watertown	3604	2	\$331,350
Watertown Total		10	\$1,800,408
West Hartford	4961	1	\$100,300
West Hartford	4962	5	\$979,365
West Hartford	4963	1	\$124,700
West Hartford	4964	1	\$258,250
West Hartford	4966	1	\$217,300
West Hartford	4967	1	\$140,750
West Hartford	4968	1	\$157,771
			. ,

West Hartford	4969	1	\$243,578
West Hartford	4975	1	\$199,950
West Hartford Total		13	\$2,421,964
West Haven	1541	5	\$706,695
West Haven	1542	2	\$210,550
West Haven	1544	1	\$76,000
West Haven	1545	1	\$101,000
West Haven	1546	1	\$185,150
West Haven	1547	2	\$335,314
West Haven	1549	3	\$513,738
West Haven	1550	3	\$434,725
West Haven	1551	2	\$352,700
West Haven Total		20	\$2,915,872
		_	
Wethersfield	4921	1	\$146,100
Wethersfield	4922	1	\$97,450
Wethersfield	4923	3	\$511,131
Wethersfield	4924	3	\$511,383
Wethersfield	4925	1	\$189,782
Wethersfield	4926	1	\$240,635
Wethersfield Total		10	\$1,696,481
Willington	8401	1	\$198,950
Willington Total		1	\$198,950
Wilton	452	1	\$136,000
Wilton Total		1	\$136,000
Winchester	3201	3	\$322,575
Winchester	3202	2	\$300,393
Winchester Total		5	\$622,968
Windham	8003	3	\$451,931
Windham	8004	1	\$167,639
Windham	8005	4	\$381,762
Windham	8007	4	\$595,201
Windham	8250	1	\$182,700
Windham Total		13	\$1,779,233
Windsor	4731	3	\$554,592
Windsor	4731	3	\$552,795
Windsor	4735.01	2	\$339,158
Windsor	4735.02	3	\$443,519
Windsor	4736.01	4	\$804,280
Windsor	4736.01	4 2	\$257,050
Windsor	4730.02	3	\$462,889
Windsor	4738	3 4	\$402,889 \$713,813
Windsor Total	0017	24	\$4,128,096
		27	,±20,030
Windsor Locks	4761	8	\$1,196,959
Windsor Locks	4762	2	\$377,540
		_	+=: ,,,,,,,,,,,,,,,,,,,,,,,,,,,,,,,,,,,,

Windsor Locks	4763	3	\$353,356
Windsor Locks Total		13	\$1,927,855
Wolcott	3611	1	\$167,912
Wolcott	3612	3	\$632,033
Wolcott	3613	1	\$183,450
Wolcott Total		5	\$983,395
Woodbridge	1601	1	\$187,475
Woodbridge	1602	1	\$185,050
Woodbridge Total		2	\$372,525
Woodbury	3621	1	\$295,350
Woodbury Total		1	\$295,350
Woodstock	9011	4	\$627,561
Woodstock Total		4	\$627,561
Grand Total		1,558	\$243,509,948



Section Two

Single Family

Home Mortgage Borrower Income & Ethnic Distribution

Section 2 provides tables of the income distribution (based on household size) and ethnic distribution of the 1,558 single-family mortgage loans purchased during this reporting period.

CHFA Home Mortgage Loans October 1, 2010 to September 30, 2011

Income Distribution (Loans Purchased)

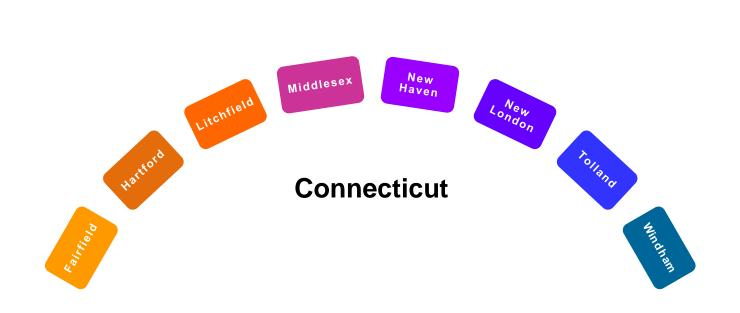
Income Group	Number of Loans	Percentage of Loans*
Less than 25% AMI*	3	0.19%
25% - 50% AMI	65	4.17%
51% - 80% AMI	542	34.79%
81% - 100% AMI	416	26.70%
Greater than 100% AMI	532	34.15%
Totals	1,558	100.00%

* AMI = Area Median Income

** Based on household size

Ethnic Distribution (Loans Purchased)

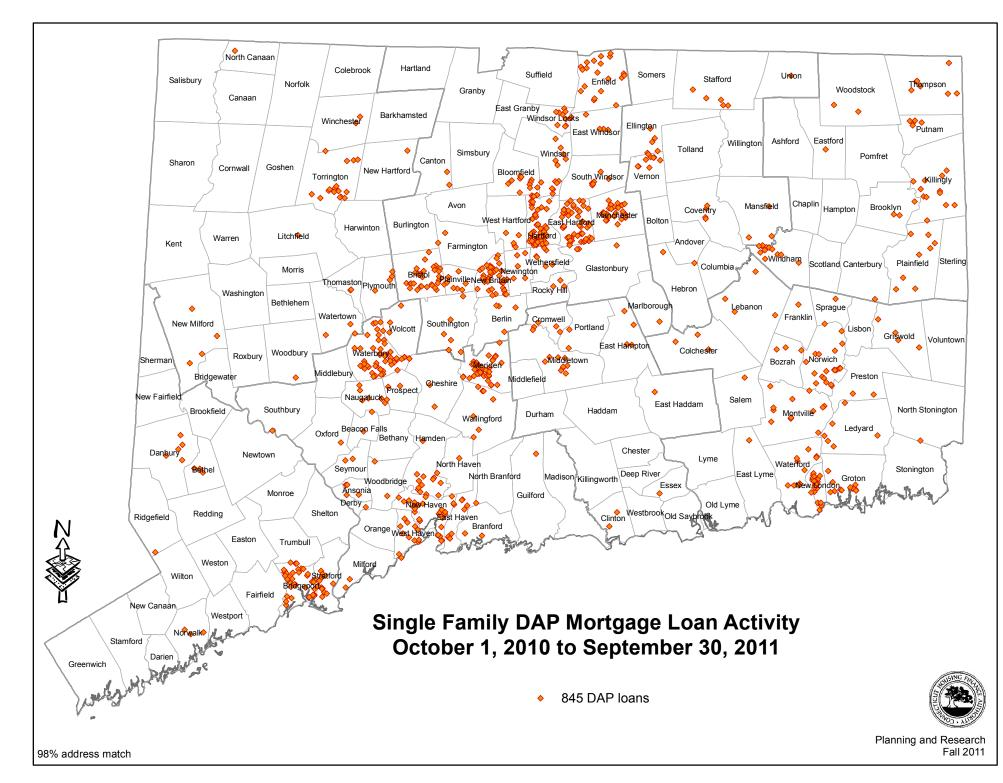
Ethnic Type	Number of Loans	Percentage of Loans*
Non-Minority	1,005	64.50%
African American	243	15.60%
Native American	4	0.26%
Hispanic	207	13.29%
Asian	19	1.22%
Other	80	5.13%
Totals	1,558	100.00%



Section Three

Single Family Downpayment Assistance Program (DAP) Loan Activity by Municipality

Section 3 provides a map with the location of 845 state residents who received assistance under the Downpayment Assistance Program (DAP). A breakdown of the number of loans and total loan amounts in each municipality by census tract follows.



Municipality	<u>Census Tract</u>	<u># loans</u>	Total DAP Amount
<u> </u>	<u></u>		(\$)
Ansonia	1251	1	8,599
Ansonia	1253	2	27,310
Ansonia total		3	35,909
Beacon Falls	3411	2	24,500
Beacon Falls total		2	24,500
Berlin	4001	1	5,000
Berlin Berlin	4002 4003	2	26,900 19,950
Berlin total	4003	5	51,850
		5	51,000
Bethel	2002	3	42,332
Bethel total		3	42,332
Bloomfield	4711	1	9,498
Bloomfield	4712	5	50,640
Bloomfield	4713	4	43,922
Bloomfield	4714	1	15,650
Bloomfield total		11	119,710
Bolton	5291	1	15,400
Bolton total	5251	1	15,400
Bozrah	7131	3	41,700
Bozrah total		3	41,700
	1010		2 000
Branford	1842	1	3,800
Branford Branford total	1844	1 2	17,070 20,870
Braniora total		2	20,870
Bridgeport	702	2	31,117
Bridgeport	710	1	13,900
Bridgeport	711	1	16,000
Bridgeport	719	2	27,500
Bridgeport	720	1	14,144
Bridgeport	722	3	33,250
Bridgeport	723	1	14,600
Bridgeport	724	1	15,000
Bridgeport	725	3	39,496
Bridgeport	726 727	3 1	26,707 9,000
Bridgeport Bridgeport	727	4	38,100
Bridgeport	728	2	24,330
Bridgeport	731	- 3	23,950
Bridgeport	732	2	20,320
Bridgeport	738	1	10,300
Bridgeport	743	1	7,651
Bridgeport	744	5	57,609
Bridgeport total		37	422,974
Bristol	4051	4	37,917
Bristol	4052	1	6,100

Bristol 4053 6 70,100 Bristol 4055 7 67,630 Bristol 4055 5 59,800 Bristol 4056 5 59,800 Bristol 4059 1 12,100 Bristol 4059 1 12,100 Bristol 4060 2 25,300 Bristol total 32 343,497 Brooklyn 9051 3 35,400 Burlington 4101 1 7,950 Burlington 1 6,250 Canterbury 9061 1 6,250 Canton 4641 2 27,500 Canton total 2 27,500 Cheshire 3434 2 31,739 Clinton 6101 1 9,000 Clinton 6101 1 9,000 Clinton 6103 1 15,038 Clinton total 2 24,038 26,023 Colchester 7141.01 1 4,500 Colchester <t< th=""><th></th><th></th><th></th><th></th></t<>				
Bristol 4055 4 45,000 Bristol 4056 5 59,800 Bristol 4059 1 12,100 Bristol 4060 2 25,300 Bristol 4060 2 25,300 Bristol total 32 343,497 Brooklyn total 3 35,400 Burlington 4101 1 7,950 Burlington 4101 1 7,950 Canterbury 9061 1 6,250 Canterbury total 1 6,250 Canton total 2 27,500 Cheshire 3434 2 31,739 Clinton total 2 24,038 2 Colchester 7141.01 1 4,500 Colchester 7141.01 1 4,500 Colchester 7141.02 1 10,820 Colchester 7141.04 1 8,500 Colchester 7141.04 3 23,820 </td <td>Bristol</td> <td>4053</td> <td>6</td> <td>70,100</td>	Bristol	4053	6	70,100
Bristol 4056 5 59,800 Bristol 4058 2 19,550 Bristol 4059 1 12,100 Bristol 4060 2 25,300 Bristol total 32 343,497 Brooklyn 9051 3 35,400 Burlington 4101 1 7,950 Burlington 4101 1 7,950 Canterbury 9061 1 6,250 Canterbury total 1 6,250 6,250 Cantern total 2 27,500 7,500 Cheshire 3434 2 31,739 Cheshire 3434 2 31,739 Clinton 6101 1 9,000 Clinton total 2 24,038 2000 Colchester 7141.01 1 4,500 Colchester 7141.02 1 10,820 Colchester 7141.04 1 8,500 Colchester 7	Bristol	4054	7	
Bristol 4058 2 19,550 Bristol 4059 1 12,100 Bristol 4060 2 25,300 Bristol total 32 343,497 Brooklyn 9051 3 35,400 Burlington 4101 1 7,950 Burlington 4101 1 7,950 Canterbury 9061 1 6,250 Canterbury total 1 6,250 Canton total 2 27,500 Cheshire 3434 2 31,739 Clinton 6101 1 9,000 Clinton total 2 24,038 2 Colchester 7141.01 1 4,500				
Bristol 101 1 112,100 Bristol 4060 2 25,300 Bristol total 32 343,497 Brooklyn 9051 3 35,400 Burlington 4101 1 7,950 Burlington 4101 1 7,950 Burlington 1 6,250 Canterbury 9061 1 6,250 Canterbury total 1 6,250 Canton total 2 27,500 Cheshire 3434 2 31,739 Cheshire 3434 2 31,739 Clinton 6101 1 9,000 Clinton 6103 1 15,038 Clinton total 2 24,038 20 Colchester 7141.01 1 4,500 Colchester total 3 23,820 26,023 Colchester total 3 23,820 26,023 Coremetry deal 5703 2 26,023	Bristol	4056		
Bristol 4060 2 25,300 Bristol total 32 343,497 Brooklyn total 3 35,400 Burlington 4101 1 7,950 Burlington 4101 1 7,950 Burlington 4101 1 6,250 Canterbury total 061 6,250 Canterbury total 2 27,500 Canton 4641 2 27,500 Canton total 2 27,500 Cheshire 3434 2 31,739 Clinton total 1 9,000 1 15,038 Clinton 6101 1 9,000 24,038 Colchester 7141.01 1 4,500 Colchester 7141.02 1 10,820 Colchester 7141.02 1 10,820 Colchester 7141.04 3 23,820 Coventry 8502 4 39,205 Coventry 33,523 Conmwell 5703 2			_	
Bristol total 32 343,497 Brooklyn 9051 3 35,400 Brooklyn total 3 35,400 Burlington 4101 1 7,950 Burlington 1 7,950 Burlington 1 6,250 Canterbury 9061 1 6,250 Canterbury total 1 6,250 Canton 4641 2 27,500 Canton total 2 27,500 Cheshire 3434 2 31,739 Cheshire 3434 2 31,739 Clinton 6101 1 9,000 Clinton 6101 1 9,000 Clinton 6103 1 15,038 Clochester 7141.01 1 4,500 Colchester 7141.02 1 0,820 Colchester total 3 23,820 39,205 Coventry 8502 4 39,205 Coromwell <td< td=""><td></td><td></td><td></td><td></td></td<>				
Brooklyn 9051 3 35,400 Burlington 4101 1 7,950 Burlington 1 7,950 Canterbury 9061 1 6,250 Canterbury total 1 6,250 Canton 4641 2 27,500 Canton total 2 27,500 Cheshire 3434 2 31,739 Cheshire 3434 2 31,739 Clinton 6101 1 9,000 Clinton 6101 1 9,000 Clinton total 2 24,038 2 Colchester 7141.01 1 4,500 Colchester 7141.02 1 10,820 Colchester 7141.02 1 10,820 Colchester 7141.02 1 10,820 Colchester total 3 23,820 26,023 Coventry 8502 4 39,205 26,023 Cromwell 5701 <t< td=""><td></td><td>4060</td><td></td><td></td></t<>		4060		
Brooklyn total 3 35,400 Burlington 4101 1 7,950 Burlington 1 7,950 Canterbury 9061 1 6,250 Canterbury total 1 6,250 Canterbury total 1 6,250 Canton 4641 2 27,500 Canton total 2 27,500 Cheshire 3434 2 31,739 Cheshire 3434 2 31,739 Clinton 6101 1 9,000 Clinton 6103 1 15,038 Clinton total 2 24,038 2 Colchester 7141.01 1 4,500 Colchester 7141.02 1 10,820 Colchester total 3 23,820 39,205 Corentry 8502 4 39,205 Corentry total 3 33,523 33,523 Danbury 2102 1 7,500	Bristol total		32	343,497
Burlington 4101 1 7,950 Burlington 1 7,950 Canterbury 9061 1 6,250 Canterbury total 1 6,250 Canton 4641 2 27,500 Canton total 2 27,500 Cheshire 3434 2 31,739 Cheshire 2 31,739 Clinton 6101 1 9,000 Clinton 6101 1 9,000 Clinton 6103 1 15,038 Clinton total 2 24,038 2 Colchester 7141.01 1 4,500 Colchester 7141.02 1 10,820 Colchester 7141.02 1 0,820 Colchester total 3 23,820 2 Coventry 8502 4 39,205 2 Coventry total 4 39,205 2 2 2 Coventry total 3	Brooklyn	9051	3	35,400
Burlington 1 7,950 Canterbury 9061 1 6,250 Canterbury total 1 6,250 Canton 4641 2 27,500 Canton total 2 27,500 Cheshire 3434 2 31,739 Cheshire 2 31,739 Cheshire 2 31,739 Clinton 6101 1 9,000 Clinton 6101 1 9,000 Clinton 6103 1 15,038 Clinton total 2 24,038 Colchester 7141.01 1 4,500 Colchester 7141.02 1 0,820 Colchester 7141.04 8,500 0 Colchester total 3 23,820 0 Colchester total 3 23,820 0 Corentry 8502 4 39,205 0 Corentry total 4 39,205 0 0	Brooklyn total		3	35,400
Canterbury 9061 1 6,250 Canton total 1 6,250 Canton total 2 27,500 Canton total 2 27,500 Cheshire 3434 2 31,739 Cheshire 3434 2 31,739 Cheshire 2 31,739 Clinton 6101 1 9,000 Clinton 6101 1 9,000 Clinton 6101 1 9,000 Clinton 6103 1 15,038 Clinton total 2 24,038 Colchester 7141.01 1 4,500 Colchester 7141.02 1 10,820 Colchester 7141.04 1 8,500 Colchester 7141.04 1 8,500 Colchester 7141.04 1 7,500 Coremy 8502 4 39,205 Coremy 8502 4 39,205 Coremyell	Burlington	4101	1	7,950
Canterbury total 1 6,250 Canton 4641 2 27,500 Canton total 2 27,500 Cheshire 3434 2 31,739 Cheshire 2 31,739 Cheshire 2 31,739 Clinton 6101 1 9,000 Clinton 6103 1 15,038 Clinton total 2 24,038 2 Colchester 7141.01 1 4,500 Colchester 7141.02 1 10,820 Colchester 7141.04 1 8,500 Colchester 7141.04 1 8,500 Colchester total 3 23,820 39,205 Coventry 8502 4 39,205 39,205 Coromwell 5701 1 7,500 33,523 Danbury 2102 1 4,200 26,023 Cromwell 5703 2 16,302 2 0 Danbury	Burlington		1	7,950
Canton total 2 27,500 Canton total 2 27,500 Cheshire 3434 2 31,739 Cheshire 2 31,739 Clinton 6101 1 9,000 Clinton 6101 1 9,000 Clinton 6103 1 15,038 Clinton total 2 24,038 Colchester 7141.01 1 4,500 Colchester 7141.02 1 10,820 Colchester 7141.04 1 8,500 Colchester total 3 23,820 Coventry 8502 4 39,205 Coventry 8502 4 39,205 Coventry total 4 39,205 Coronwell 5701 1 7,500 Cromwell 5701 1 7,500 Cromwell total 3 33,523 Danbury 2102 1 4,200 Danbury 2103 2<	Canterbury	9061	1	6,250
Canton total 2 27,500 Cheshire 3434 2 31,739 Cheshire 2 31,739 Clinton 6101 1 9,000 Clinton 6101 1 9,000 Clinton 6103 1 15,038 Clinton total 2 24,038 Colchester 7141.01 1 4,500 Colchester 7141.02 1 10,820 Colchester 7141.04 1 8,500 Colchester 7141.04 1 8,500 Colchester total 3 23,820 Coventry 8502 4 39,205 Coromwell 5701 1 7,500 Cromwell 5701 1 7,500 Cromwell 5703 2 26,023 Cromwell 5703 2 26,023 Cromwell total 3 33,523 Danbury 2107 1 4,200 Danbury 2103<	Canterbury total		1	6,250
Canton total 2 27,500 Cheshire 3434 2 31,739 Cheshire 2 31,739 Clinton 6101 1 9,000 Clinton 6101 1 9,000 Clinton 6103 1 15,038 Clinton total 2 24,038 Colchester 7141.01 1 4,500 Colchester 7141.02 1 10,820 Colchester 7141.04 1 8,500 Colchester 7141.04 1 8,500 Colchester total 3 23,820 Coventry 8502 4 39,205 Coromwell 5701 1 7,500 Cromwell 5701 1 7,500 Cromwell 5703 2 26,023 Cromwell 5703 2 26,023 Cromwell total 3 33,523 Danbury 2107 1 4,200 Danbury 2103<	Canton	4641	2	27,500
Cheshire 2 31,739 Clinton 6101 1 9,000 Clinton 6103 1 15,038 Clinton total 2 24,038 Colchester 7141.01 1 4,500 Colchester 7141.02 1 10,820 Colchester 7141.04 1 8,500 Colchester 7141.04 1 8,500 Colchester 7141.04 1 8,500 Colchester 7141.04 1 8,500 Coventry 8502 4 39,205 Coventry total 4 39,205 Cromwell 5701 1 7,500 Cromwell 5703 2 26,023 Cromwell 5703 2 26,023 Cromwell total 3 33,523 Danbury 2102 1 4,200 Danbury 2103 2 16,302 Danbury 2107 1 8,400 D	Canton total		2	
Cheshire 2 31,739 Clinton 6101 1 9,000 Clinton 6103 1 15,038 Clinton total 2 24,038 Colchester 7141.01 1 4,500 Colchester 7141.02 1 10,820 Colchester 7141.04 1 8,500 Colchester 7141.04 1 8,500 Colchester 7141.04 1 8,500 Colchester 7141.04 1 8,500 Coventry 8502 4 39,205 Coventry total 4 39,205 Cromwell 5701 1 7,500 Cromwell 5703 2 26,023 Cromwell 5703 2 26,023 Cromwell total 3 33,523 Danbury 2102 1 4,200 Danbury 2103 2 16,302 Danbury 2107 1 8,400 D	Cheshire	3434	2	31,739
Clinton 6103 1 15,038 Clinton total 2 24,038 Colchester 7141.01 1 4,500 Colchester 7141.02 1 10,820 Colchester 7141.04 1 8,500 Colchester 7141.04 1 8,500 Colchester total 3 23,820 Coventry 8502 4 39,205 Coventry total 4 39,205 Cromwell 5701 1 7,500 Cromwell 5703 2 26,023 Cromwell total 3 33,523 Danbury 2102 1 4,200 Danbury 2103 2 16,302 Danbury 2107 1 8,400 Danbury 2103 2 16,302 Danbury 2107 1 16,900 Derby 1201 1 16,900 Derby 1202 1 13,735	Cheshire		2	
Clinton total 2 24,038 Colchester 7141.01 1 4,500 Colchester 7141.02 1 10,820 Colchester 7141.04 1 8,500 Colchester 7141.04 1 8,500 Colchester total 3 23,820 Coventry 8502 4 39,205 Coventry total 4 39,205 Cromwell 5701 1 7,500 Cromwell 5703 2 26,023 Cromwell total 3 33,523 Danbury 2102 1 4,200 Danbury 2103 2 16,302 Danbury 2107 1 8,400 Danbury 2113 1 19,028 Danbury 1201 1 16,900 Derby 1202 1 3,735 Derby 1202 1 3,735 Derby total 2 30,635 2	Clinton	6101	1	9,000
Colchester 7141.01 1 4,500 Colchester 7141.02 1 10,820 Colchester 7141.04 1 8,500 Colchester total 3 23,820 Coventry 8502 4 39,205 Coventry total 4 39,205 Coronwell 5701 1 7,500 Cromwell 5703 2 26,023 Cromwell total 3 33,523 Danbury 2102 1 4,200 Danbury 2103 2 16,302 Danbury 2107 1 8,400 Danbury 2113 1 19,028 Danbury 2101 1 16,900 Derby 1201 1 16,900 Derby 1202 1 7,200 Eastford 9022 1 7,200 East Haddam 5951 1 15,900	Clinton	6103	1	15,038
Colchester 7141.02 1 10,820 Colchester 7141.04 1 8,500 Colchester total 3 23,820 Coventry 8502 4 39,205 Coventry total 4 39,205 Coventry total 5701 1 7,500 Cromwell 5701 1 7,500 Cromwell 5703 2 26,023 Cromwell total 3 33,523 Danbury 2102 1 4,200 Danbury 2103 2 16,302 Danbury 2107 1 8,400 Danbury 2113 1 19,028 Danbury 2113 1 19,028 Danbury total 5 47,930 Derby 1201 1 16,900 Derby 1202 1 7,200 Eastford 9022 1 7,200 East Haddam 5951 1 15,900	Clinton total		2	24,038
Colchester 7141.04 1 8,500 Colchester total 3 23,820 Coventry 8502 4 39,205 Coventry total 4 39,205 Cromwell 5701 1 7,500 Cromwell 5703 2 26,023 Cromwell total 3 33,523 Danbury 2102 1 4,200 Danbury 2103 2 16,302 Danbury 2107 1 8,400 Danbury 2103 2 16,302 Danbury 2103 2 16,302 Danbury 2103 1 19,028 Danbury 2113 1 19,028 Danbury 1 16,900 2 Derby 1201 1 16,900 Derby 1202 1 7,200 Eastford 9022 1 7,200 East Haddam 5951 1 15,900	Colchester	7141.01	1	4,500
Colchester total 3 23,820 Coventry 8502 4 39,205 Coventry total 4 39,205 Cromwell 5701 1 7,500 Cromwell 5703 2 26,023 Cromwell total 3 33,523 Danbury 2102 1 4,200 Danbury 2103 2 16,302 Danbury 2107 1 8,400 Danbury 2113 1 19,028 Danbury 2101 1 16,900 Derby 1201 1 16,900 Derby 1202 1 3,735 Derby 1201 1 16,900 Derby 1202 1 7,200 Eastford 9022 1 7,200 East Haddam 5951 1 15,900	Colchester	7141.02	1	10,820
Coventry 8502 4 39,205 Coventry total 4 39,205 Cromwell 5701 1 7,500 Cromwell 5703 2 26,023 Cromwell total 3 33,523 Danbury 2102 1 4,200 Danbury 2103 2 16,302 Danbury 2107 1 8,400 Danbury 2107 1 9,028 Danbury 2113 1 19,028 Danbury 2121 1 1,6,900 Derby 1201 1 16,900 Derby 1202 1 7,200 Eastford 9022 1 7,200 East Haddam 5951 1 15,900	Colchester	7141.04	1	8,500
Coventry total 4 39,205 Cromwell 5701 1 7,500 Cromwell 5703 2 26,023 Cromwell total 3 33,523 Danbury 2102 1 4,200 Danbury 2103 2 16,302 Danbury 2107 1 8,400 Danbury 2113 1 19,028 Danbury 2113 1 19,028 Danbury 2113 1 16,900 Derby 1201 1 16,900 Derby 1202 1 13,735 Derby total 2 30,635 5 Eastford 9022 1 7,200 East Haddam 5951 1 15,900	Colchester total		3	23,820
Cromwell 5701 1 7,500 Cromwell 5703 2 26,023 Cromwell total 3 33,523 Danbury 2102 1 4,200 Danbury 2103 2 16,302 Danbury 2107 1 8,400 Danbury 2113 1 19,028 Danbury 2113 1 16,900 Derby 1201 1 16,900 Derby 1202 1 13,735 Derby 1202 1 7,200 Eastford 9022 1 7,200 East Haddam 5951 1 15,900	Coventry	8502	4	39,205
Cromwell 5703 2 26,023 Cromwell total 3 33,523 Danbury 2102 1 4,200 Danbury 2103 2 16,302 Danbury 2107 1 8,400 Danbury 2113 1 19,028 Danbury total 5 47,930 Derby 1201 1 16,900 Derby 1202 1 13,735 Derby 1202 1 7,200 Eastford 9022 1 7,200 Eastford 5951 1 15,900	Coventry total		4	39,205
Cromwell total 3 33,523 Danbury 2102 1 4,200 Danbury 2103 2 16,302 Danbury 2107 1 8,400 Danbury 2113 1 19,028 Danbury total 5 47,930 Derby 1201 1 16,900 Derby 1202 1 13,735 Derby 1202 1 7,200 Eastford 9022 1 7,200 East Haddam 5951 1 15,900	Cromwell	5701	1	7,500
Danbury 2102 1 4,200 Danbury 2103 2 16,302 Danbury 2107 1 8,400 Danbury 2113 1 19,028 Danbury total 5 47,930 Derby 1201 1 16,900 Derby 1202 1 13,735 Derby total 2 30,635 2 Eastford 9022 1 7,200 East Haddam 5951 1 15,900	Cromwell	5703	2	26,023
Danbury 2103 2 16,302 Danbury 2107 1 8,400 Danbury 2113 1 19,028 Danbury total 5 47,930 Derby 1201 1 16,900 Derby 1202 1 13,735 Derby total 2 30,635 30,635 Eastford 9022 1 7,200 Eastford 5951 1 15,900	Cromwell total		3	33,523
Danbury 2107 1 8,400 Danbury 2113 1 19,028 Danbury total 5 47,930 Derby 1201 1 16,900 Derby 1202 1 13,735 Derby total 2 30,635 Eastford 9022 1 7,200 East Haddam 5951 1 15,900	Danbury	2102	1	4,200
Danbury 2113 1 19,028 Danbury total 5 47,930 Derby 1201 1 16,900 Derby 1202 1 13,735 Derby total 2 30,635 Eastford 9022 1 7,200 Eastford 1 7,200 East Haddam 5951 1 15,900	Danbury	2103	2	16,302
Danbury total 5 47,930 Derby 1201 1 16,900 Derby 1202 1 13,735 Derby total 2 30,635 Eastford 9022 1 7,200 Eastford 1 7,200 East Haddam 5951 1 15,900	Danbury	2107	1	8,400
Derby 1201 1 16,900 Derby 1202 1 13,735 Derby total 2 30,635 Eastford 9022 1 7,200 Eastford 1 7,200 East Haddam 5951 1 15,900	Danbury	2113	1	19,028
Derby 1202 1 13,735 Derby total 2 30,635 Eastford 9022 1 7,200 Eastford 1 7,200 East Haddam 5951 1 15,900	Danbury total		5	47,930
Derby total 2 30,635 Eastford 9022 1 7,200 Eastford 1 7,200 East Haddam 5951 1 15,900	Derby	1201	1	16,900
Eastford 9022 1 7,200 Eastford 1 7,200 East Haddam 5951 1 15,900	Derby	1202	1	13,735
Eastford 1 7,200 East Haddam 5951 1 15,900	Derby total		2	
East Haddam 5951 1 15,900	Eastford	9022	1	7,200
	Eastford		1	
East Haddam total115,900	East Haddam	5951	1	<u> </u>
	East Haddam total		1	15,900

East Hampton	5501	2	22,575
East Hampton	5502	1	8,500
East Hampton total		3	31,075
East Hartford	5101	5	51,849
East Hartford	5103	3	38,150
East Hartford	5104	3	27,600
East Hartford	5105	3	42,200
East Hartford	5106	5	43,862
East Hartford	5107	8	83,274
East Hartford	5108	2	23,382
East Hartford	5109	8	98,550
East Hartford	5110	4	48,606
East Hartford	5111	3	35,382
East Hartford	5113	3	22,200
East Hartford	5114	4	57,700
East Hartford total		51	572,755
East Haven	1903	3	20.150
	1802	5 1	30,150 6,500
East Haven East Haven	1803 1806.01	1	
	1806.01	2	26,698 18,450
East Haven East Haven Total	1800.02	8	18,450 81,798
East Haven Total		0	81,798
East Lyme	7161	1	15,750
East Lyme	7162	- 1	4,800
East Lyme total	SUBTOTAL	2	20,550
			-,
East Windsor	4841	3	28,710
East Windsor	4842	3	25,293
East Windsor total		6	54,003
Ellington	5351	1	11,350
Ellington	5352	4	41,418
Ellington total	SUBTOTAL	5	52,768
Enfield	4802	4	46,724
Enfield	4803	1	13,200
Enfield	4805	2	16,800
Enfield	4806	2	23,500
Enfield	4807	1	4,600
Enfield	4808	2	16,445
Enfield	4809	3	29,585
Enfield	4810	1	12,861
Enfield	4811	1	5,300
Enfield	4812	3	26,450
Enfield total	SUBTOTAL	20	195,465
Essex	6301	1	11,192
Essex total	SUBTOTAL	1	11,192
		-	,->2
Farmington	4603	1	10,900
Farmington total	SUBTOTAL	1	10,900
-			• -
Franklin	7121	1	7,500
Franklin	SUBTOTAL	1	7,500

Glastonbury	5202.01	1	8,000
Glastonbury	5203	2	29,700
Glastonbury total	SUBTOTAL	3	37,700
Griswold	7091	3	34,050
Griswold	7091	3 1	6,400
Griswold total	7052	4	40,450
		-	40,430
Groton	7023	1	11,300
Groton	7024	1	8,000
Groton	7025	2	15,150
Groton	7027	1	6,500
Groton	7028	8	71,900
Groton total		13	112,850
Guilford	1903.03	1	5,400
Guilford total		1	5,400
Haddam	5901	1	6,475
Haddam	5501	1	6,475
induduin		-	0,110
Hamden	1651	1	9,461
Hamden	1652	1	8,500
Hamden	1653	2	15,850
Hamden	1655	2	16,650
Hamden	1656	2	19,700
Hamden	1657	2	14,055
Hamden	1658	2	27,300
Hamden	1659	1	14,541
Hamden total		13	126,057
Hartford	5001	1	7,359
Hartford	5002	1	10,900
Hartford	5004	1	14,400
Hartford	5005	1	7,000
Hartford	5009	1	12,175
Hartford	5011	1	5,500
Hartford	5014	1	7,011
Hartford Hartford	5015	1	12,031
Hartford	5023 5024	8 3	89,250
			40,800
Hartford Hartford	5025	2 4	30,300
Hartford	5026 5027	4 2	39,028 28.645
Hartford	5027	2	28,645 13,450
Hartford	5028	1	
Hartford	5030	1	11,907 11,200
Hartford	5030	1 2	11,300 14,286
Hartford	5031	2	14,286 27,850
Hartford	5033	2	30,500
Hartford	5034	10	30,500 74,862
Hartford	5040	10	8,515
Hartford	5045	2	25,540
Hartford	5045	2	23,540 33,414
Hartford	5048	5	56,620
nartioru	J040	/	50,020

Harford 5049 3 22,410 Hartford total 62 635,653 Hebron 2 29,000 Killingly 9041 7 79,500 Killingly 9044 3 31,400 Killingly 9044 3 31,400 Killingly 9045 4 28,100 Killingly 9071 1 7,300 Killingly 9071 1 7,300 Killingly Total 15 146,300 Lebanon 8701 4 50,850 Ledyard 7011 1 10,800 Ledyard 7012 5 53,071 Ledyard total 6 63,871 10,600 Manchester 5142 4 41,397 Manchester 5142 4 44,350 Manchester 5143 4 43,200 Manchester 5146 3 24,950 Manchester 5148 15,700 3 <th></th> <th></th> <th></th> <th></th>				
Hebron 5261 2 29,000 Hebron 2 29,000 Killingly 9041 7 79,500 Killingly 9044 3 31,400 Killingly 9044 3 31,400 Killingly 9045 4 28,100 Killingly 9071 1 7,300 Lebanon 8701 4 50,850 Ledyard 7012 5 53,071 Ledyard total 6 63,871 Litchfield total 10,600 10,600 Manchester 5142 4 41,337 Manchester 5143 4 43,200 Manchester 5144 6 65,496 Manchester 5151.01 1 4,000		5049		
Hebron 2 29,000 Killingly 9041 7 79,500 Killingly 9044 3 31,400 Killingly 9045 4 28,100 Killingly 9071 1 7,300 Killingly 9071 1 1 Lebanon total 4 50,850 Ledyard 7011 1 10,600 Ledyard total 3005 1 10,600 Manchester 5142 4 41,397 Manchester 5143 4 42,550 Manchester 5144 6 65,496 </td <td>Hartford total</td> <td></td> <td>62</td> <td>635,053</td>	Hartford total		62	635,053
Killingly 9041 7 79,500 Killingly 9044 3 31,400 Killingly 9045 4 28,100 Killingly 9071 1 7,300 Killingly Total 15 146,300 Lebanon 8701 4 50,850 Lebanon total 4 50,850 Ledyard 7011 1 10,800 Ledyard total 6 63,871 Litchfield 3005 1 10,600 Manchester 5142 4 41,397 Manchester 5143 4 44,350 Manchester 5144 6 65,496 Manchester 5144 6 52,4950 Manchester 5151.01 1 4,000 Manchester 5151.01 1 4,000 Manchester 5151.01 1 15,700 Mansfield 8811 1 15,700 Markborough 5241 1	Hebron	5261	2	29,000
Killingly 9044 3 31,400 Killingly 9045 4 28,100 Killingly 9071 1 7,300 Killingly Total 15 146,300 Lebanon 8701 4 50,850 Lebanon total 4 50,850 Ledyard 7011 1 10,800 Ledyard total 6 63,871 Litchfield 3005 1 10,600 Manchester 5142 4 41,397 Manchester 5143 4 44,350 Manchester 5143 4 43,500 Manchester 5143 4 43,50 Manchester 5144 6 65,496 Manchester 5144 6 32,4950 Manchester 5148 4 50,200 Manchester 5148 1 15,700 Manchester 5148 2 12,100 Mansfield 8811 1 16	Hebron		2	29,000
Killingly 9044 3 31,400 Killingly 9045 4 28,100 Killingly 9071 1 7,300 Killingly Total 15 146,300 Lebanon 8701 4 50,850 Lebanon total 4 50,850 Ledyard 7011 1 10,800 Ledyard total 6 63,871 Litchfield 3005 1 10,600 Manchester 5142 4 41,397 Manchester 5143 4 44,350 Manchester 5143 4 43,500 Manchester 5143 4 43,50 Manchester 5144 6 65,496 Manchester 5144 6 32,4950 Manchester 5148 4 50,200 Manchester 5148 1 15,700 Manchester 5148 2 12,100 Mansfield 8811 1 16	Killingly	90/11	7	79 500
Killingly 9045 4 28,100 Killingly 9071 1 7,300 Killingly Total 15 146,300 Lebanon total 4 50,850 Ledyard notal 4 50,850 Ledyard total 6 63,871 Litchfield 3005 1 10,600 Litchfield total 1 10,600 Manchester 5142 4 41,397 Manchester 5143 4 44,350 Manchester 5143 4 44,350 Manchester 5144 6 55,496 Manchester 5143 4 40,000 Manchester 5144 6 324,950 Manchester 5151.01 1 4,000 Manchester 5148 4 50,200 Manchester 5151.01 1 40,000 Mansfield 8811 1 15,700 Mansfield 8811 1 16,750				
Killingly 9071 1 7,300 Killingly Total 15 146,300 Lebanon total 4 50,850 Ledyard 7011 1 10,800 Ledyard 7012 5 53,071 Ledyard total 6 63,871 Litchfield 3005 1 10,600 Manchester 5142 4 41,397 Manchester 5142 4 44,350 Manchester 5143 4 44,350 Manchester 5143 4 44,350 Manchester 5144 6 65,496 Manchester 5143 4 40,000 Manchester 5148 4 50,200 Manchester 5151.01 1 4,000 Mansfield 8811 1 15,700 Mansfield total 3 228,563 Mansfield total 3 27,800 Meriden 1705 2 25,750	0,1		-	
Killingly Total 15 146,300 Lebanon 8701 4 50,850 Lebanon total 4 50,850 Ledyard 7011 1 10,800 Ledyard 7012 5 53,071 Ledyard total 6 63,871 Litchfield 3005 1 10,600 Litchfield total 1 106,000 Manchester 5142 4 41,397 Manchester 5143 4 44,350 Manchester 5143 4 43,500 Manchester 5143 4 44,350 Manchester 5143 4 44,350 Manchester 5144 6 55,496 Manchester 5146 3 24,950 Manchester 5151.01 1 4,000 Manchester 5148 4 50,200 Mansfield 8811 1 15,700 Mansfield 8811 1 16,750				-
Lebanon total 4 50,850 Ledyard 7011 1 10,800 Ledyard 7012 5 53,071 Ledyard total 6 63,871 Litchfield 3005 1 10,600 Manchester 5142 4 41,397 Manchester 5143 4 44,350 Manchester 5143 4 44,350 Manchester 5144 6 65,496 Manchester 5144 3 24,950 Manchester 5148 4 20,000 Manchester 5151.01 1 4,000 Manchester 5151.01 1 4,000 Mansfield 8811 1 15,700 Mansfield 8811 1 16,750 Mansfield 8811 1 16,750 Marlborough 5241 1 16,750 Meriden 1705 2 25,750 Meriden 1707 4 <td></td> <td>5071</td> <td></td> <td></td>		5071		
Lebanon total 4 50,850 Ledyard 7011 1 10,800 Ledyard 7012 5 53,071 Ledyard total 6 63,871 Litchfield 3005 1 10,600 Manchester 5142 4 41,397 Manchester 5143 4 44,350 Manchester 5143 4 44,350 Manchester 5144 6 65,496 Manchester 5144 3 24,950 Manchester 5148 4 20,000 Manchester 5151.01 1 4,000 Manchester 5151.01 1 4,000 Mansfield 8811 1 15,700 Mansfield 8811 1 16,750 Mansfield 8811 1 16,750 Marlborough 5241 1 16,750 Meriden 1705 2 25,750 Meriden 1707 4 <td>Lebanon</td> <td>8701</td> <td>Д</td> <td>50 850</td>	Lebanon	8701	Д	50 850
Ledyard 7012 5 53,071 Ledyard total 6 63,871 Litchfield 3005 1 10,600 Litchfield total 1 10,600 Manchester 5142 4 41,397 Manchester 5143 4 44,350 Manchester 5144 6 65,496 Manchester 5145 9 98,170 Manchester 5146 3 24,950 Manchester 5148 4 50,200 Manchester 5148 4 50,200 Manchester 5148 4 50,200 Manchester 5148 4 50,200 Mansfield 8811 1 15,700 Mansfield 8811 1 16,750 Mansfield 8811 1 16,750 Marlborough 5241 1 16,750 Meriden 1705 2 25,750 Meriden 1707 4 </td <td></td> <td>0/01</td> <td></td> <td></td>		0/01		
Ledyard 7012 5 53,071 Ledyard total 6 63,871 Litchfield 3005 1 10,600 Litchfield total 1 10,600 Manchester 5142 4 41,397 Manchester 5143 4 44,350 Manchester 5144 6 65,496 Manchester 5145 9 98,170 Manchester 5146 3 24,950 Manchester 5148 4 50,200 Manchester 5148 4 50,200 Manchester 5148 4 50,200 Manchester 5148 4 50,200 Mansfield 8811 1 15,700 Mansfield 8811 1 16,750 Mansfield total 3 27,800 Marlborough 5241 1 16,750 Meriden 1705 2 25,750 Meriden 1707 4				
Ledyard total 6 63,871 Litchfield total 1 10,600 Litchfield total 1 10,600 Manchester 5142 4 41,397 Manchester 5143 4 44,350 Manchester 5144 6 65,496 Manchester 5145 9 98,170 Manchester 5146 3 24,950 Manchester 5148 4 50,200 Manchester 5151.01 1 4,000 Manchester 5151.01 1 4,000 Mansfield 8811 1 15,700 Mansfield 8811 1 15,700 Mansfield 8811 1 16,750 Mansfield total 3 27,800 3 Marlborough 5241 1 16,750 Meriden 1705 2 25,750 Meriden 1708 4 42,500 Meriden 1707 4				
Litchfield 3005 1 10,600 Litchfield total 1 10,600 Manchester 5142 4 41,397 Manchester 5143 4 44,350 Manchester 5143 4 44,350 Manchester 5144 6 65,496 Manchester 5145 9 98,170 Manchester 5146 3 24,950 Manchester 5148 4 50,200 Manchester 5151.01 1 4,000 Manchester 5151.01 1 4,000 Mansfield 8811 1 15,700 Mansfield 8811 1 15,700 Mansfield 8811 1 16,750 Marlborough 5241 1 16,750 Meriden 1705 2 25,750 Meriden 1707 4 43,146 Meriden 1708 4 42,500 Meriden 1709 5 41,347 Meriden 1710 1 4,3		7012		
Litchfield total 1 10,600 Manchester 5142 4 41,397 Manchester 5143 4 44,350 Manchester 5144 6 65,496 Manchester 5145 9 98,170 Manchester 5146 3 24,950 Manchester 5148 4 50,200 Manchester 5151.01 1 4,000 Manchester 5151.01 1 4,000 Manchester 5151.01 1 4,000 Mansfield 8811 1 15,700 Mansfield 8815 2 12,100 Mansfield total 3 27,800 Mariborough 5241 1 16,750 Meriden 1705 2 25,750 Meriden 1706 3 26,400 Meriden 1707 4 43,146 Meriden 1710 1 4,375 Meriden 1710 4	Ledyard total		D	03,871
Manchester 5142 4 41,397 Manchester 5143 4 44,350 Manchester 5144 6 65,496 Manchester 5145 9 98,170 Manchester 5146 3 24,950 Manchester 5148 4 50,200 Manchester 5151.01 1 4,000 Manchester 5151.01 1 4,000 Manchester 5151.01 1 4,000 Mansfield 8811 1 15,700 Mansfield 8815 2 12,100 Mansfield total 3 27,800 Marlborough 5241 1 16,750 Marlborough total 1 16,750 Meriden 1705 2 25,750 Meriden 1707 4 43,146 Meriden 1707 4 43,146 Meriden 1709 5 41,347 Meriden 1710 1 4,375 Meriden 1711 6 49,165 </td <td>Litchfield</td> <td>3005</td> <td>1</td> <td>10,600</td>	Litchfield	3005	1	10,600
Manchester 5143 4 44,350 Manchester 5144 6 65,496 Manchester 5145 9 98,170 Manchester 5146 3 24,950 Manchester 5148 4 50,200 Manchester 5151.01 1 4,000 Manchester 5151.01 1 4,000 Manchester total 31 328,563 Mansfield 8811 1 15,700 Mansfield 8815 2 12,100 Mansfield total 3 27,800 Marlborough 5241 1 16,750 Marlborough total 1 16,750 Meriden 1705 2 25,750 Meriden 1706 3 26,400 Meriden 1707 4 43,146 Meriden 1709 5 41,347 Meriden 1711 6 49,165 Meriden 1712 3 <td< td=""><td>Litchfield total</td><td></td><td>1</td><td>10,600</td></td<>	Litchfield total		1	10,600
Manchester 5143 4 44,350 Manchester 5144 6 65,496 Manchester 5145 9 98,170 Manchester 5146 3 24,950 Manchester 5148 4 50,200 Manchester 5151.01 1 4,000 Manchester 5151.01 1 4,000 Manchester total 31 328,563 Mansfield 8811 1 15,700 Mansfield 8815 2 12,100 Mansfield total 3 27,800 Marlborough 5241 1 16,750 Marlborough total 1 16,750 Meriden 1705 2 25,750 Meriden 1707 4 43,146 Meriden 1707 4 42,500 Meriden 1709 5 41,347 Meriden 1711 6 49,165 Meriden 1712 3 <td< td=""><td>Manchester</td><td>5142</td><td>4</td><td>41,397</td></td<>	Manchester	5142	4	41,397
Manchester 5144 6 65,496 Manchester 5145 9 98,170 Manchester 5146 3 24,950 Manchester 5148 4 50,200 Manchester 5151.01 1 4,000 Manchester total 31 328,563 Mansfield 8811 1 15,700 Mansfield 8811 1 15,700 Mansfield total 3 27,800 Marlborough 5241 1 16,750 Mariborough 5241 1 16,750 Meriden 1705 2 25,750 Meriden 1706 3 26,400 Meriden 1707 4 43,146 Meriden 1709 5 41,347 Meriden 1710 1 4,375 Meriden 1711 6 49,165 Meriden 1711 6 49,165 Meriden 1712 3			4	-
Manchester 5145 9 98,170 Manchester 5146 3 24,950 Manchester 5148 4 50,200 Manchester 5151.01 1 4,000 Manchester 5151.01 1 4,000 Manchester total 31 328,563 Mansfield 8811 1 15,700 Mansfield 8815 2 12,100 Mansfield total 3 27,800 Marlborough 5241 1 16,750 Marlborough total 1 16,750 Meriden 1705 2 25,750 Meriden 1706 3 26,400 Meriden 1707 4 43,146 Meriden 1707 4 43,146 Meriden 1707 4 43,146 Meriden 1709 5 41,347 Meriden 1711 6 49,165 Meriden 1712 3 18,80	Manchester	5144	6	-
Manchester 5146 3 24,950 Manchester 5148 4 50,200 Manchester 5151.01 1 4,000 Manchester total 31 328,563 Mansfield 8811 1 15,700 Mansfield 8815 2 12,100 Mansfield total 3 27,800 Marlborough 5241 1 16,750 Marlborough total 1 16,750 Meriden 1705 2 25,750 Meriden 1707 4 43,146 Meriden 1707 4 43,146 Meriden 1707 4 43,146 Meriden 1707 4 43,146 Meriden 1709 5 41,347 Meriden 1710 1 4,375 Meriden 1711 6 49,165 Meriden 1712 3 18,800 Meriden 1715 2 12,100	Manchester	5145	9	-
Manchester 5148 4 50,200 Manchester 5151.01 1 4,000 Manchester total 31 328,563 Mansfield 8811 1 15,700 Mansfield 8815 2 12,100 Mansfield total 3 27,800 Marlborough 5241 1 16,750 Marlborough total 1 16,750 Meriden 1705 2 25,750 Meriden 1707 4 43,146 Meriden 1707 4 43,146 Meriden 1709 5 41,347 Meriden 1710 1 4,375 Meriden 1710 1 4,375 Meriden 1711 6 49,165 Meriden 1712 3 18,800 Meriden 1715 2 12,100 Meriden 1717 2 21,800 Meriden 1717 2 21,800 </td <td>Manchester</td> <td>5146</td> <td>3</td> <td>-</td>	Manchester	5146	3	-
Manchester 5151.01 1 4,000 Manchester total 31 328,563 Mansfield 8811 1 15,700 Mansfield 8815 2 12,100 Mansfield total 3 27,800 Marlborough 5241 1 16,750 Marlborough total 1 16,750 Meriden 1705 2 25,750 Meriden 1706 3 26,400 Meriden 1707 4 43,146 Meriden 1708 4 42,500 Meriden 1710 1 4,375 Meriden 1711 6 49,165 Meriden 1711 1 4,375 Meriden 1712 3 18,800 Meriden 1715 2 12,100 Meriden 1715 2 12,100 Meriden 1717 2 13,800 Meriden 1717 2 12,800	Manchester	5148	4	
Mansfield 8811 1 15,700 Mansfield 8815 2 12,100 Mansfield total 3 27,800 Marlborough 5241 1 16,750 Marlborough total 1 16,750 Meriden 1705 2 25,750 Meriden 1706 3 26,400 Meriden 1707 4 43,146 Meriden 1707 4 43,146 Meriden 1709 5 41,347 Meriden 1710 1 4,375 Meriden 1710 1 4,375 Meriden 1711 6 49,165 Meriden 1712 3 18,800 Meriden 1714 1 7,500 Meriden 1715 2 12,100 Meriden 1717 2 21,800 Meriden 1717 2 21,800 Meriden total 40 339,454 Middletown 5413 2 19,684 Middletown	Manchester	5151.01	1	4,000
Mansfield 8815 2 12,100 Mansfield total 3 27,800 Marlborough 5241 1 16,750 Marlborough total 1 16,750 Meriden 1705 2 25,750 Meriden 1706 3 26,400 Meriden 1707 4 43,146 Meriden 1708 4 42,500 Meriden 1709 5 41,347 Meriden 1710 1 4,375 Meriden 1711 6 49,165 Meriden 1712 3 18,800 Meriden 1714 1 7,500 Meriden 1715 2 12,100 Meriden 1717 2 21,800 Meriden 1717 2 1,800 Meriden 1717 2 1,800 Meriden 1717 2 1,800 Meriden 1717 2 1,800	Manchester total		31	328,563
Mansfield 8815 2 12,100 Mansfield total 3 27,800 Marlborough 5241 1 16,750 Marlborough total 1 16,750 Meriden 1705 2 25,750 Meriden 1706 3 26,400 Meriden 1707 4 43,146 Meriden 1708 4 42,500 Meriden 1709 5 41,347 Meriden 1710 1 4,375 Meriden 1711 6 49,165 Meriden 1712 3 18,800 Meriden 1714 1 7,500 Meriden 1715 2 12,100 Meriden 1717 2 21,800 Meriden 1717 2 21,800 Meriden total 40 339,454 Middletown 5413 2 19,684 Middletown 5415 1 17,100	Mansfield	8811	1	15.700
Mansfield total 3 27,800 Marlborough 5241 1 16,750 Marlborough total 1 16,750 Meriden 1705 2 25,750 Meriden 1706 3 26,400 Meriden 1707 4 43,146 Meriden 1707 4 43,146 Meriden 1709 5 41,347 Meriden 1710 1 4,375 Meriden 1711 6 49,165 Meriden 1712 3 18,800 Meriden 1714 1 7,500 Meriden 1715 2 12,100 Meriden 1717 2 21,800 Meriden 1717 2 21,800 Meriden 5413 2 19,684 Middletown 5415 1 17,100 Middletown 5417 2 15,000	Mansfield	8815	2	
Marlborough total 1 16,750 Meriden 1705 2 25,750 Meriden 1706 3 26,400 Meriden 1707 4 43,146 Meriden 1707 4 43,146 Meriden 1708 4 42,500 Meriden 1709 5 41,347 Meriden 1710 1 4,375 Meriden 1711 6 49,165 Meriden 1712 3 18,800 Meriden 1714 1 7,500 Meriden 1715 2 12,100 Meriden 1716 3 22,771 Meriden 1717 2 21,800 Meriden total 40 339,454 Middletown 5413 2 19,684 Middletown 5415 1 17,100 Middletown 5417 2 15,000			3	
Marlborough total 1 16,750 Meriden 1705 2 25,750 Meriden 1706 3 26,400 Meriden 1707 4 43,146 Meriden 1707 4 43,146 Meriden 1708 4 42,500 Meriden 1709 5 41,347 Meriden 1710 1 4,375 Meriden 1711 6 49,165 Meriden 1712 3 18,800 Meriden 1714 1 7,500 Meriden 1715 2 12,100 Meriden 1716 3 22,771 Meriden 1717 2 21,800 Meriden total 40 339,454 Middletown 5413 2 19,684 Middletown 5415 1 17,100 Middletown 5417 2 15,000	Marlbarough	E 2 4 1	1	16 750
Meriden 1705 2 25,750 Meriden 1706 3 26,400 Meriden 1707 4 43,146 Meriden 1707 4 43,146 Meriden 1707 4 43,146 Meriden 1707 4 43,146 Meriden 1708 4 42,500 Meriden 1709 5 41,347 Meriden 1710 1 4,375 Meriden 1711 6 49,165 Meriden 1712 3 18,800 Meriden 1714 1 7,500 Meriden 1715 2 12,100 Meriden 1716 3 22,771 Meriden 1717 2 21,800 Meriden total 40 339,454 Middletown 5413 2 19,684 Middletown 5415 1 17,100 Middletown 5417 2 15		5241		
Meriden 1706 3 26,400 Meriden 1707 4 43,146 Meriden 1708 4 42,500 Meriden 1709 5 41,347 Meriden 1709 5 41,347 Meriden 1710 1 4,375 Meriden 1710 1 4,375 Meriden 1711 6 49,165 Meriden 1712 3 18,800 Meriden 1714 1 7,500 Meriden 1715 2 12,100 Meriden 1717 2 21,800 Meriden 1717 2 21,800 Meriden 1717 2 21,800 Meriden total 40 339,454 Middletown 5413 2 19,684 Middletown 5415 1 17,100 Middletown 5417 2 15,000	Wariborougn total		I	10,750
Meriden 1707 4 43,146 Meriden 1708 4 42,500 Meriden 1709 5 41,347 Meriden 1709 5 41,347 Meriden 1710 1 4,375 Meriden 1710 1 4,375 Meriden 1711 6 49,165 Meriden 1712 3 18,800 Meriden 1714 1 7,500 Meriden 1715 2 12,100 Meriden 1716 3 22,771 Meriden 1717 2 21,800 Meriden total 40 339,454 Middletown 5413 2 19,684 Middletown 5415 1 17,100 Middletown 5417 2 15,000	Meriden	1705		
Meriden 1708 4 42,500 Meriden 1709 5 41,347 Meriden 1710 1 4,375 Meriden 1710 1 4,375 Meriden 1711 6 49,165 Meriden 1712 3 18,800 Meriden 1714 1 7,500 Meriden 1715 2 12,100 Meriden 1716 3 22,771 Meriden 1717 2 21,800 Meriden 1717 2 21,800 Meriden 1717 2 21,800 Meriden 1717 2 19,684 Middletown 5413 2 19,684 Middletown 5415 1 17,100 Middletown 5417 2 15,000	Meriden		3	
Meriden 1709 5 41,347 Meriden 1710 1 4,375 Meriden 1711 6 49,165 Meriden 1712 3 18,800 Meriden 1712 3 18,800 Meriden 1712 3 18,800 Meriden 1714 1 7,500 Meriden 1715 2 12,100 Meriden 1716 3 22,771 Meriden 1717 2 21,800 Meriden total 40 339,454 Middletown 5413 2 19,684 Middletown 5415 1 17,100 Middletown 5417 2 15,000		1707		
Meriden 1710 1 4,375 Meriden 1711 6 49,165 Meriden 1712 3 18,800 Meriden 1712 3 18,800 Meriden 1714 1 7,500 Meriden 1715 2 12,100 Meriden 1716 3 22,771 Meriden 1717 2 21,800 Meriden total 40 339,454 Middletown 5413 2 19,684 Middletown 5415 1 17,100 Middletown 5417 2 15,000				
Meriden 1711 6 49,165 Meriden 1712 3 18,800 Meriden 1712 3 18,800 Meriden 1714 1 7,500 Meriden 1715 2 12,100 Meriden 1716 3 22,771 Meriden 1717 2 21,800 Meriden total 40 339,454 Middletown 5413 2 19,684 Middletown 5415 1 17,100 Middletown 5417 2 15,000			-	
Meriden 1712 3 18,800 Meriden 1714 1 7,500 Meriden 1715 2 12,100 Meriden 1715 2 12,710 Meriden 1716 3 22,771 Meriden 1717 2 21,800 Meriden total 40 339,454 Middletown 5413 2 19,684 Middletown 5415 1 17,100 Middletown 5417 2 15,000				
Meriden 1714 1 7,500 Meriden 1715 2 12,100 Meriden 1715 2 12,100 Meriden 1716 3 22,771 Meriden 1717 2 21,800 Meriden total 40 339,454 Middletown 5413 2 19,684 Middletown 5415 1 17,100 Middletown 5417 2 15,000				
Meriden 1715 2 12,100 Meriden 1716 3 22,771 Meriden 1717 2 21,800 Meriden total 40 339,454 Middletown 5413 2 19,684 Middletown 5415 1 17,100 Middletown 5417 2 15,000				
Meriden 1716 3 22,771 Meriden 1717 2 21,800 Meriden total 40 339,454 Middletown 5413 2 19,684 Middletown 5415 1 17,100 Middletown 5417 2 15,000				
Meriden 1717 2 21,800 Meriden total 40 339,454 Middletown 5413 2 19,684 Middletown 5415 1 17,100 Middletown 5417 2 15,000				
Meriden total 40 339,454 Middletown 5413 2 19,684 Middletown 5415 1 17,100 Middletown 5417 2 15,000				
Middletown 5413 2 19,684 Middletown 5415 1 17,100 Middletown 5417 2 15,000		1717		
Middletown 5415 1 17,100 Middletown 5417 2 15,000	ivieriden total		40	339,454
Middletown 5417 2 15,000				
	Middletown	5413	2	19,684
Middletown 5419 2 22,700				
	Middletown	5415	1	17,100

Middletown	5420	3	39,124
Middletown	5421	1	10,850
Middletown total		11	124,458
Milford	1504	2	24,200
Milford total		2	24,200
Montville	6951	4	37,867
Montville	6952.01	4	52,900
Montville	6952.02	5	57,050
Montville total		13	147,817
Naugatuck	3452.01	3	26,500
Naugatuck	3452.02	2	25,171
Naugatuck	3453	1	12,500
Naugatuck	3454	2	21,200
Naugatuck total		8	85,371
New Britain	4153	1	12,777
New Britain	4154	5	44,092
New Britain	4156	2	20,500
New Britain	4157	2	16,476
New Britain	4159	1	16,450
New Britain	4160	4	54,580
New Britain	4162	1	4,700
New Britain	4163	2	18,742
New Britain	4164	2	26,700
New Britain	4165	3	20,165
New Britain	4166	2	13,750
New Britain	4167	7	72,900
New Britain	4168	2	26,300
New Britain	4172	1	15,500
New Britain	4174	2	28,550
New Britain	4175	3	27,725
New Britain total		40	419,907
New Hartford	3061	1	14,499
New Hartford total		1	14,499
New Haven	1405	3	32,400
New Haven	1408	1	17,495
New Haven	1409	2	27,100
New Haven	1410	1	5,600
New Haven	1411	1	12,485
New Haven	1412	1	13,000
New Haven	1414	3	32,777
New Haven	1415	1	3,000
New Haven	1416	1	15,300
New Haven	1423	2	18,400
New Haven	1425	1	14,721
New Haven	1426.01	3	39,450
New Haven	1426.02	2	23,980
New Haven	1426.03	1	9,897
New Haven	1427	2	25,900
New Haven	1428	4	50,800
New Haven total		29	342,305

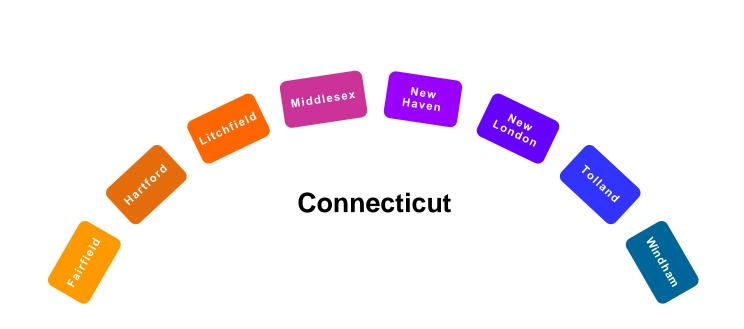
Newington	4941	1	9,100
Newington	4943	1	13,800
Newington	4944	1	7,500
Newington	4945	2	21,959
Newington total		5	52,359
New London	6901	2	17,900
New London	6903	7	76,900
New London	6904	4	41,850
New London	6905	2	21,600
New London	6907	1	12,300
New London	6908	3	29,873
New London	6909	4	33,650
New London total		23	234,073
New Milford	2532	2	22,875
New Milford	2533	1	11,707
New Milford	2535	1	8,762
New Milford total		4	43,344
Newtown	2301	1	17 216
Newtown total	2301	1	17,316 17,316
		-	17,010
North Branford	1861	1	14,000
North Branford total		1	14,000
North Canaan	2602	1	10,500
North Canaan total		1	10,500
North Haven	1671	1	10,350
North Haven	1672.02	1	15,300
North Haven total		2	25,650
North Stonington	7071	1	10,950
North Stonington total		1	10,950
Norwalk	433	1	10,600
Norwalk	435	1	24,300
Norwalk	438	1	13,650
Norwalk total		3	48,550
Norwich	6961	3	37,711
Norwich	6962	2	23,200
Norwich	6963	1	7,600
Norwich	6964	6	68,950
Norwich	6965	1	11,987
Norwich	6966	3	23,246
Norwich	6967	2	12,700
Norwich	6970	2	21,000
Norwich total		20	206,394
Oxford	3461	1	13,114
Oxford total	5-01	1	13,114
Plainfield	0072	Λ	22 700
Plainfield	9072	4	33,700

Plainfield	9073	3	22,600
Plainfield total		7	56,300
Plainville	4204	1	17,000
Plainville	4205	2	14,002
Plainville	4206	2	18,150
Plainville	4207	2	24,900
Plainville total		7	74,052
Plymouth	4254	3	37,399
Plymouth	4255	1	13,700
Plymouth total		4	51,099
Pomfret	9025	1	14,700
Pomfret total	5025	1	14,700
Portland	5602	2	23,800
Portland total	3002	2	
		2	23,800
Preston	7001	2	21,650
Preston total		2	21,650
Prospect	3471	1	16,250
Prospect	3472	1	14,000
Prospect total		2	30,250
Putnam	9031	4	40,600
Putnam	9032	1	5,500
Putnam total		5	46,100
Ridgefield	2454	1	19,521
Ridgefield total		1	19,521
Rocky Hill	4901	2	29.700
Rocky Hill Rocky Hill	4901 4903	2 1	29,700 3.233
Rocky Hill Rocky Hill Rocky Hill total	4901 4903		29,700 3,233 32,933
Rocky Hill Rocky Hill total	4903	1 3	3,233 32,933
Rocky Hill		1	3,233
Rocky Hill Rocky Hill total Salem Salem total	4903 7151	1 3 1 1	3,233 32,933 6,400 6,400
Rocky Hill Rocky Hill total Salem	4903	1 3 1	3,233 32,933 6,400
Rocky Hill Rocky Hill total Salem Salem total Seymour Seymour total	4903 7151 1302	1 3 1 1 2 2 2	3,233 32,933 6,400 6,400 13,000 13,000
Rocky Hill Rocky Hill total Salem Salem total Seymour Seymour total Southington	4903 7151 1302 4301	1 3 1 2 2 2 1	3,233 32,933 6,400 6,400 13,000 13,000 9,300
Rocky Hill Rocky Hill total Salem Salem total Seymour Seymour total Southington Southington	4903 7151 1302 4301 4302	1 3 1 2 2 2 1 1	3,233 32,933 6,400 6,400 13,000 9,300 15,400
Rocky Hill Rocky Hill total Salem Salem total Seymour Seymour total Southington Southington Southington	4903 7151 1302 4301 4302 4303.01	1 3 1 2 2 2 1 1 3	3,233 32,933 6,400 6,400 13,000 9,300 15,400 24,023
Rocky Hill Rocky Hill Rocky Hill total Salem Salem total Seymour Seymour total Southington Southington Southington Southington Southington	4903 7151 1302 4301 4302 4303.01 4303.02	1 3 1 2 2 2 1 1 3 2	3,233 32,933 6,400 6,400 13,000 13,000 9,300 15,400 24,023 18,450
Rocky Hill Rocky Hill total Salem Salem total Seymour Seymour total Southington	4903 7151 1302 4301 4302 4303.01 4303.02 4304	1 3 1 2 2 2 1 1 3 2 1	3,233 32,933 6,400 6,400 13,000 9,300 15,400 24,023 18,450 14,600
Rocky Hill Rocky Hill total Salem Salem total Seymour Seymour total Southington	4903 7151 1302 4301 4302 4303.01 4303.02	1 3 1 2 2 2 1 1 3 2 1 1 1	3,233 32,933 6,400 6,400 13,000 9,300 15,400 24,023 18,450 14,600 11,400
Rocky Hill Rocky Hill total Salem Salem total Seymour Seymour total Southington	4903 7151 1302 4301 4302 4303.01 4303.02 4304	1 3 1 2 2 2 1 1 3 2 1	3,233 32,933 6,400 6,400 13,000 9,300 15,400 24,023 18,450 14,600
Rocky Hill Rocky Hill total Salem Salem total Seymour Seymour total Southington Southington total	4903 7151 1302 4301 4302 4303.01 4303.02 4304 4306 4871	1 3 1 2 2 2 2 1 1 3 2 1 1 3 2 1 1 9 9	3,233 32,933 6,400 6,400 13,000 9,300 15,400 24,023 18,450 14,600 11,400 93,173 14,900
Rocky Hill Rocky Hill total Salem Salem total Seymour Seymour total Southington Southington	4903 7151 1302 4301 4302 4303.01 4303.02 4304 4304 4306 4304 4306	1 3 1 1 2 2 2 1 1 3 2 1 1 3 2 1 1 9 1 1 1	3,233 32,933 6,400 6,400 13,000 13,000 9,300 15,400 24,023 18,450 14,600 11,400 93,173 14,900 19,975
Rocky Hill Rocky Hill total Salem Salem total Seymour Seymour total Southington Southington	4903 7151 1302 4301 4302 4303.01 4303.02 4304 4306 4306 4871 4872 4874	1 3 1 1 2 2 2 1 1 3 2 1 1 3 2 1 1 9 1 1 1 1 1 1 1 1 1 1 1 1 1	3,233 32,933 6,400 6,400 13,000 9,300 15,400 24,023 18,450 14,600 11,400 93,173 14,900 19,975 14,000
Rocky Hill Rocky Hill total Salem Salem total Seymour Seymour total Southington	4903 7151 1302 4301 4302 4303.01 4303.02 4304 4306 4306	1 3 1 1 2 2 2 1 1 3 2 1 1 3 2 1 1 9 1 1 1	3,233 32,933 6,400 6,400 13,000 13,000 9,300 15,400 24,023 18,450 14,600 11,400 93,173 14,900 19,975

Sprague	7101	1	6,800
Sprague	7111	2	21,100
Sprague total		3	27,900
Stafford	8901	1	6,300
Stafford	8902	5	51,956
Stafford total		6	58,256
Stonington	7022	1	9,700
Stonington total	7022	1	9,700
Storington total		-	5,700
Stratford	801	2	16,465
Stratford	802	3	24,000
Stratford	804	3	38,909
Stratford	807	1	9,064
Stratford	809	2	16,614
Stratford	810	1	16,740
Stratford	811	1	6,500
Stratford total		13	128,292
Thomaston	3491	2	15,595
Thomaston total	5451	2	15,595
momaston total		2	13,355
Thompson	9001	5	60,528
Thompson	9002	2	23,100
Thompson total		7	83,628
Torrington	2101	4	40.250
Torrington	3101 3104	4	40,250
Torrington Torrington	3104	2	34,500 24,200
Torrington	3106.01	2	5,650
Torrington	3100.02	3	29,345
Torrington	3108.02	2	23,545
Torrington	3202	1	10,538
Torrington total	0101	16	166,083
Vernon	5301	1	11,459
Vernon	5302	5	50,194
Vernon	5303.01	2	13,800
Vernon	5304	1	14,300
Vernon total		9	89,753
Wallingford	1753	2	17,977
Wallingford	1754	4	40,675
Wallingford	1758	1	18,000
Wallingford total		7	76,652
Waterbury	3502	1	6,000
Waterbury	3502 3511	1 3	33,565
Waterbury	3511	3	22,400
Waterbury	3512	2	22,400
Waterbury	3513	3 4	37,688
Waterbury	3514	4	26,508
Waterbury	3516.01	4	35,130
Waterbury	3516.01	4	29,470
waterbury	3310.02	+	23,470

Waterbury	3520	2	26,250
Waterbury	3523	1	8,600
Waterbury	3524	3	28,277
Waterbury	3525	4	38,369
Waterbury	3526	2	25,950
Waterbury	3527.01	3	31,200
Waterbury	3527.02	9	101,931
Waterbury	3528	4	54,130
Waterbury total		53	528,044
Waterford	6933	2	14,300
Waterford	6934	3	42,217
Waterford	6936	4	46,266
Waterford	6937	2	26,000
Waterford total		11	128,783
Watertown	3602	1	11,250
Watertown	3603	2	17,998
Watertown	3003	3	29,248
		•	
West Hartford	4962	3	42,726
West Hartford	4964	1	20,000
West Hartford	4968	1	12,863
West Hartford total		5	75,589
West Haven	1541	3	36,585
West Haven	1542	1	4,200
West Haven	1544	1	9,700
West Haven	1545	1	5,600
West Haven	1546	1	16,950
West Haven	1547	2	20,570
West Haven	1549	1	9,550
West Haven	1550	1	12,848
West Haven	1551	1	12,400
West Haven total		12	128,403
Wethersfield	4922	1	10,450
Wethersfield	4923	2	21,100
Wethersfield	4924	2	27,200
Wethersfield	4925	1	12,256
Wethersfield total	4525	6	71,006
Winchester	3201	1	7,800
Winchester	3202	1	12,400
Winchester total		2	20,200
Windham	8003	4	36,375
Windham	8004	1	9,800
Windham	8005	3	22,620
Windham	8007	4	39,800
Windham	8250	1	13,800
		13	122,395
Windham total			
Windham total Windsor	4731	1	10,319
	4731 4734	1 1	10,319 11,300

Windsor	4736.01	3	38,721
Windsor	4736.02	1	14,000
Windsor	4737	3	30,020
Windsor	4738	3	43,145
Windsor total		13	152,805
Windsor Locks	4761	6	66,878
Windsor Locks	4762	2	24,000
Windsor Locks	4763	1	4,547
Windsor Locks total		9	95,425
Wolcott	3612	2	14,323
Wolcott	3613	1	13,100
Wolcott total		3	27,423
Woodbridge	1601	1	16,929
Woodbridge	1602	1	6,350
Woodbridge total		2	23,279
Woodbury	3621	1	12,400
Woodbury total		1	12,400
Woodstock	9011	2	18,300
Woodstock total	9011	2	18,300
Grand Total		845	8,949,830
			-,,200



Section Four

Single Family Downpayment Assistance Program (DAP)

Borrower Income & Ethnic Distribution

Section 4 provides tables of the income distribution (based on household size) and ethnic distribution of the 845 residents who received DAP loan during this reporting period.

CHFA Downpayment Assistance Program (DAP) October 1, 2010 to September 30, 2011

Income Distribution (Loans Purchased)


Income Group	Number of Loans	Percentage of Loans**
Less than 25% AMI*	1	0.12%
25% - 50% AMI	35	4.14%
51% - 80% AMI	284	33.61
81% - 100% AMI	253	29.94
Greater than 100% AMI	272	32.19
Totals	845	100.00%

* AMI = Area Median Income

** Based on household size

Ethnic Distribution (Loans Purchased)

Ethnic Type	Number of Loans	Percentage of Loans
Non-Minority	522	61.77%
African American	136	16.09%
Native American	2	0.24%
Hispanic	135	15.98%
Asian	3	0.36%
Other	47	5.56%
Totals	845	100.00%



Section Five

Single Family New Construction & Rehabilitation Multifamily Developments Placed-in-Service

Section 5 provides a breakdown by municipality, census tract, and ethnic breakdown of single-family mortgage loans provided for new construction and rehabilitation. Immediately following is a list of multifamily developments placed-in-service during this reporting period, along with the funding they received.

New Construction

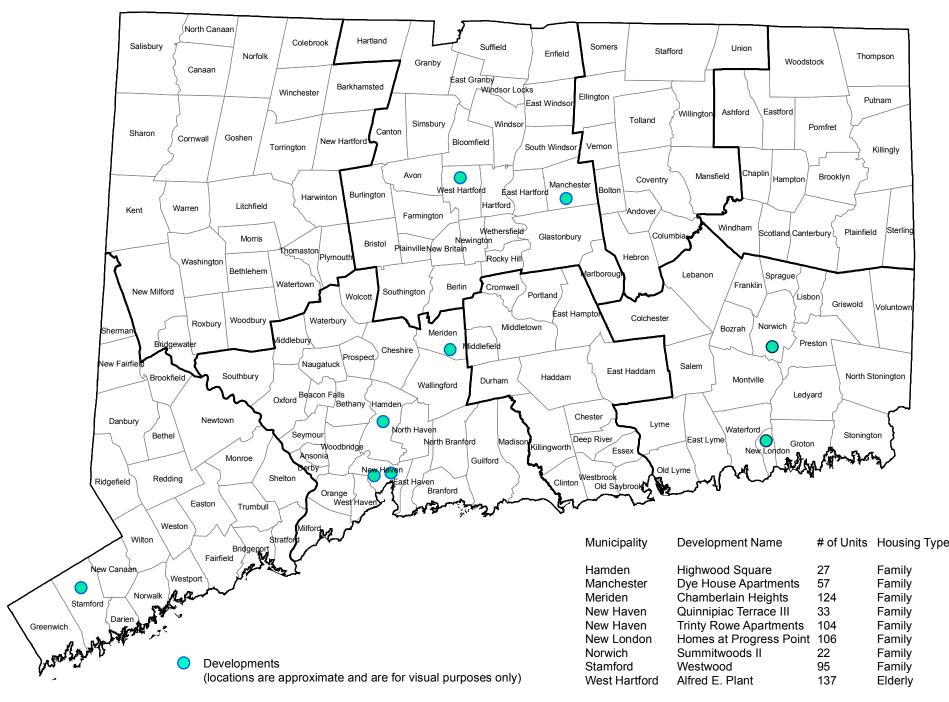
<u>Municipality</u>	<u>Census Tract</u>	<u># Ioans</u>	Loan Amount (\$)	Borrower Ethnicity
Berlin	4002	1	\$210,100	1 Non Minority
Berlin Total	4002	1 1	\$210,100 \$210,100	1 Non-Minority
Bristol	4054	1	\$180,250	1 Non-Minority
Bristol Total		1	\$180,250	
Danbury	2104	1	\$291,100	1 Non-Minority
Danbury	2108	3	\$547,197	1 African American / 2 Hispanic
Danbury Total		4	\$838,297	
Hartford	5004	6	\$779,103	1 Non-Minority / 4 African American / 2 Hispanic
Hartford	5027	3	\$661,607	1 African American / 2 Hispanic
Hartford Total		9	\$1,440,710	
Killingly	9041	1	\$176,000	1 Non-Minority
Killingly	9044	1	\$200,000	1 Non-Minority
Killingly Total		2	\$376,000	
New Britain	4156	1	\$219,000	1 African American
New Britain	4166	1	\$165,000	1 African American
New Britain Total		2	\$384,000	
New Haven	1426	2	\$492,250	1 Non-Minority / 1 Other
New Haven Total		2	\$492,250	
New London	6903	2	\$151,884	1 Non-Minority / 1 African American
New London Tota	I	2	\$151,884	
Norwalk	445	1	\$110,500	1 Other
Norwalk Total		1	\$110,500	
Stamford	215	6	\$1,003,773	4 African American / 1 American Indian / 1 Hispa
Stamford Total		6	\$1,003,773	
Stratford	802	1	\$185,050	1 African American
Stratford	804	2	\$323,574	1 Non-Minority / 1 Hispanic
Stratford Total		3	\$508,624	
Waterbury	3508	1	\$268,000	1 Other
Waterbury	3525	3	\$740,952	1 Non-Minority / 2 Other
Waterbury Total		4	\$1,008,952	
Grand Total		37	\$6,705,340	Ethnic Breakdown:
				Non-Minority = 10
				African American = 14
				American Indian = 1 Hispanic = 8
				Hispanic = 8
				Other = 4

C.G.S. 8-37bb Report

Municipality	Census Tract	<u># loans</u>	Loan Amount (\$)	Borrower Ethnicity
Eastford	9022	1	\$121,241	1 Non-Minority
Eastford Total		1	\$121,241	
Essex	6301	1	\$262,565	1 Non-Minority
Essex Total		1	\$262,565	
Montville	6951	1	\$116,962	1 Non-Minority
Montville Total		1	\$116,962	
New Britain	4154	1	\$81,486	1 Non-Minority
New Britain Tota	I	1	\$81,486	
New Haven	1411	1	\$210,524	1 Non-Minority
New Haven Total		1	\$210,524	
Norwich	6967	1	\$109,682	1 Non-Minority
Norwich Total		1	\$109,682	
Waterford	6934	1	\$174,250	1 Hispanic
Waterford Total		1	\$174,250	
Grand Total		7	\$1,076,710	

Ethnic Breakdown: Non-Minority = 6 Hispanic = 1

Multifamily Developments Placed-in-Service



Z

Prepared: L. Zajac for 8-37bb Report

Multifamily Developments Placed-in-Service October 1, 2010 to September 30, 2011

Dye House Apartments Manchester, CT



57 units of family housing

Rent Structure:

26.3% at or below 25% AMI - 15 units 15.8% at or below 50% AMI - 9 units 57.9% at or below 60% AMI - 33 units

Funding:

Annual Tax Credit Allocation:	\$1,175,654
Exchange Funds:	\$9,993,059
Federal Tax Credits:	\$3,322,703
State Historic Tax Credits:	\$1,890,000
Owner Equity:	\$570,000
First Mortgage Loan:	\$2,210,000
DECD Funding:	\$2,500,000

33 units of family housing 4% tax credits

Rent Structure:

100% at or below 60% AMI - 33 units

Funding:

Annual Tax Credit Allocation:	\$581,500
Tax Credit Equity Raised	\$4,535,700
CHFA 1 st Mortgage	\$2,245,000
HANH ¹ HUD CFRC ² Loan	\$5,000,000
HANH MTW ³ Loan	\$1,591,909
HANH COCC⁴ Loan	\$1,261,282
HANH Dev. Loan	\$376,111



Quinnipiac Terrace Phase III New Haven, CT

¹ HANH = Housing Authority of New Haven

² CFRC = Capital Fund Recovery Competition

 3 MTW = Moving to Work

LAN

⁴ COCC = Central Office Cost Center

Chamberlain Heights Meriden, CT



124 units of family housing

Rent Structure:

25% at or below 25% AMI - 31 units 15.3% at or below 50% AMI - 19 units 59.7% at or below 60% AMI - 74 units

Funding:

Annual Tax Credit Allocation:	\$1,220,000
Tax Credit Equity Raised:	\$9,150,000
TCAP ¹ :	\$1,137,388
FHLB ² AHP ³ Grant:	\$400,000
HTCC ^₄ Tax Credit Equity:	\$250,000
Enterprise Green Community:	\$50,000

¹TCAP = Tax Credit Assistance Program ² FHLB = Federal Home Loan Bank

- ³ AHP = Assisted Housing Program
- ⁴ HTCC = Housing Tax Credit Contribution

137 units of elderly housing

Rent Structure:

25.5% at or below 25% AMI - 35 units 15.3% at or below 50%% AMI - 21 units 59.1% at or below 60% AMI - 81 units

Funding:

Annual Tax Credit Allocation:	\$1,370,000
CHFA 1602 Exchange	\$11,079,547
CHFA 1 st Mortgage	\$7,970,000
DECD HOME Funds	\$2,155,080



Alfred E. Plant West Hartford, CT

Trinity Rowe Apartments New Haven, CT



104 units of family housing 4% tax credits

Rent Structure:

73.1% at or below 60% AMI - 76 units 26.9% workforce housing - 28 units

Funding:

Annual Tax Credit Allocation:	\$1,098,975
Tax Credit Equity Raised:	\$4,790,000
DECD/HANH Subord. Loan:	\$2,025,709
HANH HUD Loans	\$20,323,374
City HOME	\$570,000
Developer Loan	\$410,096
Deferred Developer Fee Loan	\$350,000

106 units of family housing

Rent Structure:

25.5% at or below 25% AMI - 27 units 15.1% at or below 50%% AMI – 16 units 59.4% at or below 60% AMI – 63 units

Funding:

Tax Credit Equity Raised:	\$7,134,000
TCAP ¹	\$2,395,205
CHFA 1 st Mortgage	\$4,320,000
DECD/HUD HOME Funds	\$4,633,049
Additional Funding Sources	\$44,305



Homes at Progress Point New London, CT

¹ TCAP = Tax Credit Assistance Program

Westwood (58 Progress Drive) Stamford, CT



95 units of family housing

Rent Structure:

15.8% at or below 25% AMI - 15 units 9.5% at or below 50% AMI - 9 units 34.7% at or below 60% AMI – 33 units 40.0% market rate – 38 units

Funding:

Annual Tax Credit Allocation:	\$1,949,549
ARRA:	\$16,177,937
1 st Mortgage:	\$10,810,000
HACS ¹ City Loan	\$1,103,139
DECD/HACS Loan	\$6,788,123
Developer /Sponsor Loan	\$990,000

¹ HACS – Housing Authority City of Stamford

27 units of family housing

Rent Structure:

25.9% at or below 25% AMI - 7 units 25.9% at or below 50%% AMI – 7 units 37% at or below 60% AMI – 10 units 11.1% at market rate – 3 units

Funding:

Annual Tax Credit Allocation:	\$589,148
LIHTC Equity:	\$5,066,673
Town of Hamden	\$256,000
DECD HOME	\$2,000,000
Town of Hamden	\$750,000
Neighborworks Grant	\$217,500
Deferred Developer Fee	\$28,186
TD Bank Mortgage	\$1,870,000



Highwood Square Hamden, CT

Multifamily Developments Placed-in-Service October 1, 2010 to September 30, 2011

Summitwoods II Norwich, CT




22 units of family housing

Rent Structure:

27.3% at or below 25% AMI - 6 units
18.2% at or below 50% AMI - 4 units
54.5% at or below 60% AMI - 12 units

Funding:


Annual tax credit allocation:	\$532,152
Exchange funds:	\$3,723,294
DECD Flex	\$1,200,000
Developer / Sponsor Loan	\$150,000



Section Six

Multifamily Portfolio Developments' Tenants Profile Private Housing Portfolio

Section 6 provides data on CHFA's private housing portfolio. Broken down into three sections, data provided during this reporting period include the number of tenants entering residence (Table 6A), tenants in resident (Table 6b), and the number of persons on a wait list for each development (Table 6c).



Multifamily Portfolio

Table 6a Private Housing Portfolio Persons Entering Residence

Section 6a provides data on the number of tenants entering residence (by development) in the Authority's private housing portfolio.

					Inc	ome as a Pe	rcent of Area	a Median Inc	ome					Ethnic Type				
Development Name	Address	Municipality	Housing Type	Units	<25%	25%-50%	51%-80%	81%-100%	>100%	Total	Non- Minority	African American	Hispanic or Latino	Native American	Other	Asian	Unknown	Total
213 Buckingham Street	213-217 Buckingham Street	Hartford	Family	24	5	1	0	0	0	6	1	2	1	0	0	0	2	6
Amston Village	Route 85 and Old Amston Road	Colchester	Elderly	32	0	6	2	0	0	8	6	2	0	0	0	0	0	8
Arch Street Housing	59 & 65 Arch Street	New Britain	SH*	21														
Areyto Apts. (fka Casa Bridgeport)	665 Artic Street	Bridgeport	SH*	20	0	0	0	0	0	0	0	0	0	0	0	0	0	0
Armoury, The	255 Pleasant Street	Windham	Family	30	14	0	0	0	0	14	8	0	6	0	0	0	0	14
Artspace Norwich	35 Chestnut Street	Norwich	Family	58	3	8	3	0	0	14	7	3	1	0	3	0	0	14
Artspace Windham	480 Main Street	Windham	Family	48	1	0	0	0	0	1	0	0	0	0	0	0	1	1
Atlantic Park Apartments	658-668 Atlantic Street	Stamford	SH*	27	0	0	0	0	0	0	0	0	0	0	0	0	0	0
Augustana Homes	525 Palisade Avenue	Bridgeport	Elderly	186	9	4	1	0	0	14	0	0	0	0	14	0	0	14
Augustus Manor	101 Main Street	Stamford	Elderly	105	10	0	0	0	0	10	0	0	0	0	10	0	0	10
Avery Heights	300 Brandagee Avenue	Groton	Elderly	105	6	1	0	0	0	7	0	0	0	0	7	0	0	7
Barnum House	140 Fairfield Avenue	Bridgeport	Elderly	84	9	2	0	0	0	11	0	0	0	0	11	0	0	11
Berger Building	135 Derby Avenue	New Haven	Elderly	144	10	2	0	0	0	12	0	0	0	0	12	0	0	12
Berry Patch I	Oakland Road (Rte 30)	South Windsor	Elderly	102	1	5	2	0	0	8	7	0	1	0	0	0	0	8
Berry Patch II	Buckland Road and Deming	South Windsor	Elderly	94	2	5	3	0	0	10	9	1	0	0	0	0	0	10
Beth-El Mutual Housing (aka Liberty Pointe)	85 New Haven Avenue	Milford	SH*	5														
Bethel A M E	30-32 Merwin Street	Norwalk	Family	10	0	0	0	0	0	0	0	0	0	0	0	0	0	0
Bigelow Commons	55 Main Street	Enfield	Family	471	10	4	45	39	104	202	157	12	11	0	13	9	0	202
Birch Meadow	850 Parker Street	Manchester	Elderly	100	0	5	1	0	0	6	6	0	0	0	0	0	0	6
Boulder Ridge	400 Commerce Drive	Canton	Elderly	98	3	2	1	0	0	6	6	0	0	0	0	0	0	6
Bradley Estates I	435 Bradley Avenue	Meriden	Family	74	2	4	0	0	0	6	0	0	0	0	6	0	0	6
Bradley Estates I	50-62 Nutmeg Street	Meriden	Family	42	2	4	0	0	0	4	1	1	2	0	0	0	0	4
Brick Row			SH*	30	1	0	0	0	0	4	1	0	0	0	0	0	0	4
	25 Vermont Drive	Willimantic			7	2	0	0	0	9	5	1	3	0	0	0	0	9
Bridgeport Elderly (fka 2400 North Avenue)	2400 North Avenue	Bridgeport	Elderly	85	-	7				-		1	1	0			-	-
Brookside Village Apartments Burritt House	111 Brookside Lane	Pawcatuck	Elderly	160	12		1	0	0	20	18			-	0	0	0	20
	67 West Main Street	New Britain	Elderly	65	9	1	0	0	0	9	0	0	0	0	9	0	0	9
Burritt School Apartments	75 North Street	New Britain	Elderly	110	-	1	0	0	0	10	0	0	0	0	10	0	0	10
Byam Village	1782 Meriden Road	Waterbury	Family	46	3	2	0	0	0	5	4	1	0	0	0	0	0	5
Canaan Parish	30-32 Merwin Street	Norwalk	Family	60	0	0	0	0	0	0	0	0	0	0	0	0	0	0
Canterbury Gardens	545 Sherman Parkway	New Haven	SH*	34	-													
Capitol Plaza	290 Main Street	Ansonia	Elderly	20	0	0	0	0	0	0	0	0	0	0	0	0	0	0
Carmen Romano (fka Parnell Place)	67 Sackett Point Road	North Haven	Elderly	103	2	1	6	0	0	9	9	0	0	0	0	0	0	9
Casa de Francisco	168 Hungerford Street	Hartford	SH*	50	41	4	0	0	0	45	7	22	15	0	0	1	0	45
Casa Familia	Sylvan Avenue / Stevens Avenue	New Haven	Family	30	0	1	0	0	0	1	0	0	0	0	0	0	1	1
Castle Apartments	100 Norton Park Road	Plainville	Family	46	2	8	1	0	0	11	8	2	1	0	0	0	0	11
Cathedral Green	809 Asylum Avenue	Hartford	SH*	28	0	1	0	0	0	1	0	0	1	0	0	0	0	1
Cedar Hill	1465 State Street	New Haven	SH*	25	3	0	0	0	0	3	2	1	0	0	0	0	0	3
Charles Street Place	122 Charles Street	Meriden	Family	80	2	5	2	0	0	9	5	1	3	0	0	0	0	9
Chase Manor I	65 Norman Road	Norwich	Elderly	50	3	0	0	0	0	3	1	0	1	0	1	0	0	3
Cheshire Hillside Village I	175 East Mitchell Avenue	Cheshire	Elderly	50	1	2	2	0	0	5	0	0	0	0	5	0	0	5
Cheshire Hillside Village II	175 East Mitchell Avenue	Cheshire	Elderly	50	2	2	1	0	0	5	0	0	0	0	5	0	0	5
Chestnut Grove	200 Chestnut Grove	New Milford	Elderly	40	2	4	3	0	0	9	9	0	0	0	0	0	0	9
Cityscape Apartments	Scattered Sites	Hartford	Family	74	5	8	3	0	0	16	1	4	11	0	0	0	0	16
Clifford House	1450 Main Street	Bridgeport	Elderly	101	4	4	0	0	0	8	3	3	2	0	0	0	0	8
Clocktower Mill	63 Elm Street	Manchester	Family	185	2	1	25	8	21	57	48	3	3	0	3	0	0	57
Colony (The)	41 Ludlow Street	Stamford	SH*	29	0	0	0	0	0	0	0	0	0	0	0	0	0	0
Cornerstone Residential	127-129 Pendelton Street	New Haven	SH*	4														
Cornfield Apartments	60 Pinney Street (Route 286)	Ellington	Family	216	2	5	16	12	19	54	52	0	2	0	0	0	0	54
Country Place	1 Birch Circle	Colchester	Family	112	3	18	14	0	0	35	23	7	2	0	3	0	0	35
Country Place II	Norwich Avenue & Chestnut Hill Road	Colchester	Family	82	1	8	7	1	2	19	15	1	2	0	1	0	0	19
Countryside II	12 Wolf Hill Road	Wolcott	Elderly	54	0	1	0	0	0	1	0	0	0	0	1	0	0	1
Countrywood at Enfield	One Gatewood Drive	Enfield	Family	208	0	6	34	18	12	70	63	1	1	0	5	0	0	70
Countrywood at Vernon	631 Talcottville Road	Vernon	Family	148	2	8	25	5	8	48	30	8	3	0	7	0	0	48
Crescent Building (The)	431 Washington Avenue	Bridgeport	SH*	38	1	0	0	0	0	1	0	1	0	0	0	0	0	1
Crestwood Co-operative	300 Ely Avenue	Norwalk	Family	19		U	U	U	U	-	0		5	5	5	U	0	-
Crossroads of Enfield		Enfield		90	0	3	4	6	7	20	18	0	1	0	1	0	0	20
	91 Daro Drive		Family															
CUHO - Grand Avenue	399-403 Grand Avenue	New Haven	Family	5	2	0	0	0	0	2	0	0	2	0	0	0	0	2
CUHO - Phoenix	99-103 Chapel Street	New Haven	Family	25	0	0	0	0	0	0	0	0	0	0	0	0	0	0

netword<						Inc	ome as a Pe	rcent of Are	a Median Inc	ome					Ethnic Type				
IndependentIndepende	Development Name	Address	Municipality	Housing Type	Units	<25%	25%-50%	51%-80%	81%-100%	>100%	Total					Other	Asian	Unknown	Total
Data Decision Particle	Danbury Commons	51 Main Street	Danbury	Elderly	188	5	7	0	0	0	12	0	0	0	0	12	0	0	12
Diamb <th< td=""><td>Danbury Tower</td><td>40 William Street</td><td>Danbury</td><td>Elderly</td><td>81</td><td>12</td><td>0</td><td>0</td><td>0</td><td>0</td><td>12</td><td>0</td><td>0</td><td>0</td><td>0</td><td>12</td><td>0</td><td>0</td><td>12</td></th<>	Danbury Tower	40 William Street	Danbury	Elderly	81	12	0	0	0	0	12	0	0	0	0	12	0	0	12
Display <	Deer Meadow	1 Deer Meadow Drive	Bloomfield	Family	48	1	1	5	0	1	8	0	8	0	0	0	0	0	8
DescriptionImpact and part of the part o	Deerfield Village	10 King Arthur Drive	East Lyme	Family	100	0	7	8	0	4	19	17	0	0	0	2	0	0	19
SymbolSym	Dillon Place	100E Hendricxsen Avenue	Hartford	Family	65	1	7	2	0	0	10	0	7	3	0	0	0	0	10
bisb	Don B. Oquendo Co-Operative	11 Erwin Place	New Britain	Family	6														
EachEachFieldF	Dye House	190 Pine Street	Manchester	Family	57	12	4	3	0	0	19	8	11	0	0	0	0	0	19
Index <th< td=""><td>Eastgate II</td><td>36-3 Maybury Circle</td><td>Waterbury</td><td>Elderly</td><td>44</td><td>1</td><td>4</td><td>0</td><td>0</td><td>0</td><td>5</td><td>0</td><td>0</td><td>0</td><td>0</td><td>5</td><td>0</td><td>0</td><td>5</td></th<>	Eastgate II	36-3 Maybury Circle	Waterbury	Elderly	44	1	4	0	0	0	5	0	0	0	0	5	0	0	5
Index <th< td=""><td>Easton Place</td><td>32-E Jaidee Drive</td><td>East Hartford</td><td>Family</td><td>50</td><td>1</td><td>9</td><td>1</td><td>0</td><td>0</td><td>11</td><td>0</td><td>9</td><td>2</td><td>0</td><td>0</td><td>0</td><td>0</td><td>11</td></th<>	Easton Place	32-E Jaidee Drive	East Hartford	Family	50	1	9	1	0	0	11	0	9	2	0	0	0	0	11
IncommondeRelationable <td>Elizabeth Square</td> <td>112-120 Elizabeth Street</td> <td>Norwich</td> <td>Family</td> <td>29</td> <td>1</td> <td>4</td> <td>1</td> <td>0</td> <td>0</td> <td>6</td> <td>3</td> <td>2</td> <td>1</td> <td>0</td> <td>0</td> <td>0</td> <td>0</td> <td>6</td>	Elizabeth Square	112-120 Elizabeth Street	Norwich	Family	29	1	4	1	0	0	6	3	2	1	0	0	0	0	6
no-monno-m	Ella Grasso	65 Ballou Street	Putnam	Elderly	72	4	2	1	0	0	7	0	0	0	0	7	0	0	7
IncrepandIndia definitionIndia defin	Elms Common	965 Elms Common Drive	Rocky Hill	Family	156	2	1	6	10	25	44	21	2	2	0	1	18	0	44
Index <th< td=""><td>Eno Farms</td><td>1602 Hopmeadow Street</td><td>Simsbury</td><td>Family</td><td>50</td><td>0</td><td>0</td><td>7</td><td>0</td><td>0</td><td>7</td><td>4</td><td>1</td><td>0</td><td>0</td><td>2</td><td>0</td><td>0</td><td>7</td></th<>	Eno Farms	1602 Hopmeadow Street	Simsbury	Family	50	0	0	7	0	0	7	4	1	0	0	2	0	0	7
beakb	Essex Place	1317 East Street	New Britain	Family	150	77	1	1	4	0	83	69	8	2	0	3	1	0	83
randommom <t< td=""><td>Exchange Place</td><td></td><td>Waterbury</td><td>Elderly</td><td>150</td><td>6</td><td>5</td><td>0</td><td>0</td><td>0</td><td>11</td><td>0</td><td>0</td><td>0</td><td>0</td><td>11</td><td>0</td><td>0</td><td>11</td></t<>	Exchange Place		Waterbury	Elderly	150	6	5	0	0	0	11	0	0	0	0	11	0	0	11
main repringem	Executive Square House	100 Executive Square	Wethersfield	Elderly	240	9	5	0	0	0	14	0	0	0	0	14	0	0	14
spage.departed2p </td <td>Fair Street</td> <td>80 Fair Street</td> <td>Norwalk</td> <td>Family</td> <td>57</td> <td>12</td> <td>6</td> <td>3</td> <td>0</td> <td>0</td> <td>21</td> <td>6</td> <td>8</td> <td>2</td> <td>0</td> <td>5</td> <td>0</td> <td>0</td> <td>21</td>	Fair Street	80 Fair Street	Norwalk	Family	57	12	6	3	0	0	21	6	8	2	0	5	0	0	21
indicator <td></td> <td></td> <td></td> <td></td> <td></td> <td></td> <td>0</td> <td></td> <td></td> <td>0</td> <td></td> <td>0</td> <td></td> <td></td> <td>0</td> <td>0</td> <td></td> <td>0</td> <td>0</td>							0			0		0			0	0		0	0
right right right right 				Family	90	11	2	0	0	0	13	6	6	0	0	1	0	0	13
Implement <td>Fellowship Commons</td> <td>992-1000 Whalley Avenue</td> <td>New Haven</td> <td>SH*</td> <td>18</td> <td>0</td>	Fellowship Commons	992-1000 Whalley Avenue	New Haven	SH*	18	0	0	0	0	0	0	0	0	0	0	0	0	0	0
redred199 <td></td> <td></td> <td></td> <td>SH*</td> <td></td> <td>0</td> <td></td> <td></td> <td></td> <td></td> <td></td> <td></td> <td></td> <td></td> <td>0</td> <td></td> <td></td> <td></td> <td>0</td>				SH*		0									0				0
Pich CondMedareMedareBandyAndAAAAAAABABBB <td>First Church Village</td> <td>117 Wells Road</td> <td>Wethersfield</td> <td>Elderly</td> <td>75</td> <td>2</td> <td>5</td> <td>0</td> <td>0</td> <td>0</td> <td>7</td> <td>0</td> <td>0</td> <td>0</td> <td>0</td> <td>7</td> <td>0</td> <td>0</td> <td>7</td>	First Church Village	117 Wells Road	Wethersfield	Elderly	75	2	5	0	0	0	7	0	0	0	0	7	0	0	7
proceedimprodector <td>First Step / Sound Community Service</td> <td>Scattered Sites</td> <td>Groton/New London</td> <td>SH*</td> <td>13</td> <td>0</td>	First Step / Sound Community Service	Scattered Sites	Groton/New London	SH*	13	0	0	0	0	0	0	0	0	0	0	0	0	0	0
Proceedim Procesciption		156 Bloomfield Avenue	Windsor	Elderly		4	3			0					0				8
Pands planets (in Pack Org Adds)EndigedEndi		121 West Main Street				7	4	3	0	0	14	0	0	0	0	14	0	0	14
PredmetarianIndia Lane, Bigly 4EndedEndedFamily7000<	Florence Virtue	49 Charles Street	New Haven	Family	129	5	9	2	0	1	17	0	16	1	0	0	0	0	17
PredwardendInstitu and Bidg ALEndideEndideFamid	Franklin Apartments (fka Park City Apts.)					4	0			0				2	0				4
FieldsphoneStands <th< td=""><td>Freshwater Pond</td><td>Thistle Lane, Bldg #4</td><td></td><td>Family</td><td></td><td>8</td><td>2</td><td>0</td><td>0</td><td>0</td><td>10</td><td>5</td><td>2</td><td>1</td><td>0</td><td>2</td><td>0</td><td>0</td><td>10</td></th<>	Freshwater Pond	Thistle Lane, Bldg #4		Family		8	2	0	0	0	10	5	2	1	0	2	0	0	10
Find blow hores141-143, 172-181.1922 Allicek SteelHundroxFamily	Friendship House	-	Stamford	SH*	121	23	22	1	0	0	46	1	35	10	0	0	0	0	46
Find chardedIndex (particle)Find (particle)				Family		2	-	0	0	0	5	0		5	0	0	0	0	5
Full Circle (ha Catter Court)Full CircleGlastonburyFanily20111200100		16 Mortimer Street	Waterbury	Family	63														
Gen (The)190 Wilow StreetWinsedExeting48220006600 <td>Full Circle (fka Carter Court)</td> <td>Full Circle</td> <td>-</td> <td>Family</td> <td>20</td> <td>1</td> <td>1</td> <td>2</td> <td>0</td> <td>0</td> <td>4</td> <td>2</td> <td>0</td> <td>2</td> <td>0</td> <td>0</td> <td>0</td> <td>0</td> <td>4</td>	Full Circle (fka Carter Court)	Full Circle	-	Family	20	1	1	2	0	0	4	2	0	2	0	0	0	0	4
Sciencox Manor 10 Glenbrook Road Stanford Elderly 4 2 0 0 0 2 00						2	2			0									6
Griswold Hills OriveNewingtonFamily1282233112115400 </td <td></td> <td>10 Glenbrook Road</td> <td>Stamford</td> <td></td> <td>44</td> <td>2</td> <td></td> <td></td> <td>0</td> <td>0</td> <td>2</td> <td>0</td> <td>0</td> <td>0</td> <td>0</td> <td>2</td> <td>0</td> <td>0</td> <td>2</td>		10 Glenbrook Road	Stamford		44	2			0	0	2	0	0	0	0	2	0	0	2
Griswold Hills OriveNewingtonFamily1282233112115400 </td <td>Green Court / NEHEMIAH</td> <td>25 Green Street</td> <td>Middletown</td> <td>Family</td> <td>15</td> <td></td>	Green Court / NEHEMIAH	25 Green Street	Middletown	Family	15														
Groton PilotsScattered SitesGrotonSH*61000100100100<						2	2	3	3	11	21	15	4	0	0	2	0	0	21
Hamilton Park Apartments281 Hamilton AvenueNorwichElderly12011166100180001000000118000000000180000000001800 <td></td> <td>1</td>																			1
Hanover TowersP6 Butler StreetMeridenMeridenElderly1007400001100 <th< td=""><td></td><td></td><td></td><td></td><td></td><td>11</td><td></td><td></td><td></td><td>0</td><td>18</td><td></td><td></td><td>0</td><td></td><td></td><td></td><td>0</td><td>18</td></th<>						11				0	18			0				0	18
Harbor Towers60 Hanover StreetMeridenHeidenElderly202175000220002200							4	0	0	0							0		11
Harrison Apartments651 State StreetBridgeportSH*102111000122190000000Hart Street Gardens437-473 Arch StreetNew BritainFamily2021000 <t< td=""><td></td><td></td><td></td><td></td><td></td><td></td><td></td><td></td><td></td><td></td><td></td><td></td><td></td><td></td><td></td><td></td><td></td><td></td><td>22</td></t<>																			22
Hart Street Gardens437-473 Arch StreetNew BritainFamily202100003000.03.00.0 </td <td></td> <td></td> <td></td> <td></td> <td></td> <td></td> <td></td> <td>-</td> <td></td> <td>-</td> <td></td> <td>-</td> <td></td> <td></td> <td></td> <td></td> <td></td> <td></td> <td>12</td>								-		-		-							12
Hattord EastBas HartordEast HartordEldefry12052000700																-			3
Hedgewood ApartmentsSandy LaneNorwichFamily10011444212211110000000Herbert T. Clark43 Canione RoadGlastonburyElderly25150006666000<																			7
Herbert T. Clark 43 Canione Road Glastonbury Elderly 25 1 5 0 0 6 6 0							-	-	-	-		-							22
Heritage Commons38 Boston RoadMiddletownHiddletownElderly89098820191900 <td></td> <td>6</td>																			6
Heintage Glean ApartmentsRoute 6Route for MinistryFamily on ManFamily6877 0.0 0.0 0.1 0.0 $0.$																			19
Highwood Gardens 324 Goodrich Street Hamden Family 15 0 2 0 0 2 0 <th< td=""><td></td><td></td><td></td><td></td><td></td><td></td><td></td><td></td><td></td><td>-</td><td></td><td></td><td></td><td></td><td></td><td></td><td></td><td></td><td>8</td></th<>										-									8
Hill Central Community Co-operative 259 1/2 Putnam Street New Haven Family 72 6 3 0 0 9 0 55 4 00 00 00 01 Hill Central Community Co-operative 1-88 Pioneer Lane South Windsor Elderly 88 9 11 4 00 02 24 00 <td></td> <td>2</td>																			2
Hildrest (ka Hillstaal / Kelly Farm) 188 Pioneer Lane South Windsor Elderly 88 9 11 4 0 0 24 24 0 00 </td <td></td> <td>9</td>																			9
Historic Asylum Hill 926-930 Asylum Avenue Hartford Family 24 2 10 1 0 13 0 7 66 0 0 0 0 10 Hollander Building 410 Asylum Street Hartford Family 58 3 66 3 2 7 21 88 55 60 00 02 00 00 10 90							-		-	-	-		-				-		24
Hollander Building 410Asylum Street Hardrod Family 58 3.3 6.6 3.2 7.7 21.8 8.5 6.6 0.0 0.0 0.2 0.0 Hollander Building 672.674 Howard Avenue New Haven Family 13 2.0 0.0																-			13
Howard Apartments 672-674 Howard Avenue New Haven Family 13 2 0 0 0 2 0 <																			21
Hudson View Commons 519-533 & 541-543 Hudson Street Hartford SH* 28 5 0 0 0 5 1 33 1 0 0 0 0	-																		21
	· · · · · · · · · · · · · · · · · · ·																		5
							-												6
Huntington Plago 1226 Huntington Taka Trumbull Eldody 40 0 0 0 0 0 0 0 0 0 0 0 0 0 0 0 0 0 0																			
Huntington Place 1235 Huntington Tpke. Trumbull Elderly 40 0 <t< td=""><td></td><td></td><td></td><td></td><td></td><td></td><td></td><td></td><td></td><td></td><td></td><td></td><td></td><td></td><td></td><td></td><td></td><td></td><td>0</td></t<>																			0
Huntington Towers 149 Huntington Street New London Elderly 121 7 2 0 0 9 0 0 0 9 0 0 9 0 0 9 0 0 9 0 0 9 0 0 9 0 0 9 0 0 9 0 0 10 9 0 0 10 9 0 0 10		-																	9 75

					Inc	ome as a Pe	rcent of Are	a Median Inc	ome					Ethnic Type				
Development Name	Address	Municipality	Housing Type	Units	<25%	25%-50%	51%-80%	81%-100%	>100%	Total	Non- Minority	African American	Hispanic or Latino	Native American	Other	Asian	Unknown	Total
Indian Field Apartments	11-35 Fort Hill Road	New Milford	SH*	40	3	1	3	0	0	7	4	1	1	0	0	1	0	7
lves Manor	198 Main Street	Danbury	Elderly	98	11	2	0	0	0	13	0	0	0	0	13	0	0	13
Jarvis Court	58 Jarvis Court	Fairfield	SH*	8	0	0	0	0	0	0	0	0	0	0	0	0	0	0
John B. Sliney House	21 Rice Terrace	Branford	Elderly	38	0	1	0	0	0	1	0	0	0	0	1	0	0	1
Josephine Towers	24 Union Street	Waterbury	Elderly	125	6	6	0	0	0	12	0	0	0	0	12	0	0	12
Kimberly Place	19 Main Street	Danbury	Elderly	117	6	3	0	0	0	9	0	0	0	0	9	0	0	9
King George	730 George Street	New Haven	Family	58														
Kingswood Apartments	Ash Street	Willimantic	Family	110	3	6	5	0	0	14	12	2	0	0	0	0	0	14
Laurel Commons	79 Gay and 4-6 Fruit Street	Winsted	Elderly	44	2	2	0	0	0	4	4	0	0	0	0	0	0	4
Laurel Estates	2 Farmcrest Drive	Waterbury	Family	276	15	6	0	0	0	21	0	0	0	0	21	0	0	21
Leeway / CIL Properties	Scattered Sites	New Haven	SH*	5	1	0	0	0	0	1	0	1	0	0	0	0	0	1
Legion Avenue Court	Legion Avenue	New Haven	Family	27	3	0	0	0	0	3	0	0	0	0	3	0	0	3
Liberty Commons	8 Liberty Street	Middletown	SH*	40	3	0	0	0	0	3	1	2	0	0	0	0	0	3
																-		
Liberty Park I	14 Liberty Street	Ansonia	Family	30	1	0	0	0	0	1	0	1	0	0	0	0	0	1
Liberty Park II	14 Liberty Street	Ansonia	Family	8	0	0	0	0	0	0	0	0	0	0	0	0	0	0
Linden Place	10-12 Linden Place	Stamford	Family	6	0	0	0	0	0	0	0	0	0	0	0	0	0	0
Ludlow Townhouses	73-3 Ludlow Street	Stamford	Family	36	0	0	1	0	0	1	0	1	0	0	0	0	0	1
Luther Ridge	628 Congdon Street West	Middletown	Elderly	45	2	5	2	0	0	9	7	1	0	0	0	0	1	9
M.D. Fox School	461 Washington Street	Hartford	Elderly	90	13	0	0	0	0	13	0	0	0	0	13	0	0	13
Macedonia Townhouses	505 Beaver Street	Ansonia	Family	17														
Maple Hill Apartments	20-28 South Broad Street	Meriden	Elderly	32	3	2	0	0	0	5	0	0	0	0	5	0	0	5
Mapleview Towers	51 Grove Street	Stamford	Elderly	101	10	2	0	0	0	12	0	0	0	0	12	0	0	12
Maplewood School	434 Maplewood Avenue	Bridgeport	Family	32	2	3	0	0	0	5	0	2	3	0	0	0	0	5
Market Square	65 Constance Leigh Drive	Newington	Elderly	75	4	3	0	0	0	7	0	0	0	0	7	0	0	7
Mary Seymour Place Apartments	2185-2209 & 2255-2259 Main Street	Hartford	SH*	30	2	0	0	0	0	2	0	1	1	0	0	0	0	2
McCall Foundation, The	221-225 Migeon Street	Torrington	SH*	4	2	0	0	0	0	2	2	0	0	0	0	0	0	2
Meridian Tower	52 Sheila Court	Bristol	Elderly	173	4	6	0	0	0	10	0	0	0	0	10	0	0	10
Middlesex Pilots	Scattered Sites	Middletown	SH*	21	1	1	0	0	0	2	0	1	1	0	0	0	0	2
Mill Pond	Depot Street	Broad Brook	Family	360	3	21	12	0	0	36	22	9	5	0	0	0	0	36
Mohican Senior Apartments	281 State Street	New London	Elderly	146	12	3	0	0	0	15	0	0	0	0	15	0	0	15
Naubuc Green	193 Welles Street	Glastonbury		110	2	6	0	0	0	8	0	0	0	0	8	0	0	8
			Elderly	_		1			-	0	0			-	-	-	-	0
New Algiers	86 West Main Street	Stamford	Family	12	0		0	0	0			0	0	0	1	0	0	
Ninth Square (Tax Exempt)	85 Orange Street	New Haven	Family	258	19	11	23	8	20	81	25	33	12	0	3	8	0	81
Ninth Square (Taxable)	85 Orange Street	New Haven	Family		See 86007F	1												
Normandy Heights	395 Brittany Farms Road	New Britain	Family	150	7	1	15	13	12	48	21	3	3	0	21	0	0	48
North End Gateway	1450 Main Street	Hartford	Family	57	1	2	2	0	0	5	2	3	0	0	0	0	0	5
Norwalk Elderly Apartments	1 Leonard Street	Norwalk	Elderly	52	6	0	0	0	0	6	0	0	0	0	6	0	0	6
Oak Knoll	554 Connecticut Avenue, #101	Norwalk	Family	42														
Old Farms Crossing	Sandscreen Road	Avon	Family	45	0	0	1	0	0	1	1	0	0	0	0	0	0	1
Orchard Ridge	Webster Street	Berlin	Elderly	120	2	8	3	0	0	13	12	1	0	0	0	0	0	13
Parish Court	175 Warde Terrace	Fairfield	Elderly	100	5	2	0	0	0	7	0	0	0	0	7	0	0	7
Park Ridge I	10 Hard Street	New Haven	Elderly	72	3	1	0	0	0	4	0	0	0	0	4	0	0	4
Park Ridge Towers II	25 Hard Street	New Haven	Elderly	28	0	0	0	0	0	0	0	0	0	0	0	0	0	0
Park Ridge Towers II - ITA	40 Austin Street	New Haven	Elderly	60	2	2	0	0	0	4	0	1	2	0	0	0	1	4
Park Square West	75 Summer Street	Stamford	Family	143	35	1	2	0	0	38	2	1	2	0	0	0	33	38
Peachtree Village	60 Darling Drive	Avon	Elderly	103	23	25	12	0	0	60	56	3	0	0	0	1	0	60
Plaza on the Green	2 North Main Street	Waterbury	Elderly	157	9	8	0	0	0	17	0	0	0	0	17	0	0	17
Poquonnock Village	1039 Poquonnock Road	Groton	Elderly	114	4	8	0	0	0	12	0	0	0	0	12	0	0	12
Presidential Gardens	573 Dixwell Avenue	New Haven	Family	63	5	2	0	0	0	7	0	0	0	0	7	0	0	7
Putnam Park	751-757 Park Street	Hartford	Family	18	0	0	1	0	0	1	0	0	1	0	0	0	0	1
Quarry Knoll II				40	5	0	0	0	0	5	0	0	0	0	5	0	0	5
,	Quarry Knoll Drive	Greenwich	Elderly															
Quebec Square	31 Tiffany Street	Brooklyn	Family	57	5	6	0	0	0	11	0	0	0	0	11	0	0	11
Quinnipiac Terrace - Phase 3	Bailey, Peck and Front Street	New Haven	Family	33	21	11	1	0	0	33	1	16	16	0	0	0	0	33
Redstone Gardens	Surrey Drive	Bristol	Family	132	4	8	8	0	1	21	19	0	0	0	2	0	0	21
Reliance House at Avery	15 Avery Street	Norwich	SH*	4	0	0	0	0	0	0	0	0	0	0	0	0	0	0
Renaissance Hill	Vernon Street	New Haven	Family	43	2	0	0	0	0	2	0	0	0	0	2	0	0	2
Renaissance Plaza	210 Washington Avenue	Bridgeport	Family	81	0	10	4	0	0	14	0	0	12	0	1	0	1	14
Retreat, The	90 Retreat Avenue	Hartford	Elderly	100	13	21	2	0	0	36	20	9	5	0	2	0	0	36

					Inc	ome as a Pe	rcent of Are	a Median Inc	ome					Ethnic Type				
Development Name	Address	Municipality	Housing Type	Units	<25%	25%-50%	51%-80%	81%-100%	>100%	Total	Non- Minority	African American	Hispanic or Latino	Native American	Other	Asian	Unknown	Total
Rippowam Manor	11 North Street	Stamford	Elderly	82	9	0	0	0	0	9	3	0	0	0	4	2	0	9
River Commons	15 School Street	Norwalk	Family	34	0	3	1	0	0	4	0	3	1	0	0	0	0	4
River Ridge	2364 State Street	Hamden	Family	62	1	0	1	0	0	2	1	0	1	0	0	0	0	2
River Run	50 Grand Avenue	New Haven	Elderly	140	7	2	0	0	0	9	0	0	0	0	9	0	0	9
Robert Giaimo House	14 Rice Terrace	Branford	Elderly	44	4	0	0	0	0	4	0	0	0	0	4	0	0	4
Robeson Elderly Housing	85 Rosette Street	New Haven	Elderly	22	5	0	0	0	0	5	0	0	0	0	5	0	0	5
Rolling Ridge Apartments	Ridge Court East	West Haven	Family	180	6	15	7	0	0	28	4	14	5	0	4	1	0	28
Sage Pond	1725 Wilbur Cross Parkway	Berlin	Elderly	84	3	3	6	0	0	12	12	0	0	0	0	0	0	12
Samuels Court	3 Scuppo Road	Danbury	SH*	28	3	0	0	0	0	3	2	1	0	0	0	0	0	3
Saranor Apartments	169 Platt Street	Milford	Elderly	120	2	11	1	0	0	14	13	0	0	0	0	0	1	14
Saye Brooke Village West	55 Sheffield Street	Old Saybrook	Elderly	14	0	0	0	0	0	0	0	0	0	0	0	0	0	0
School I	50 Bassett Street	New Britain	Elderly	127	7	6	1	0	0	14	0	0	0	0	14	0	0	14
School II	161 South Main Street	New Britain	Elderly	99	4	9	0	0	0	13	0	0	0	0	13	0	0	13
Shepherd Park	170 Sisson Avenue	Hartford	Elderly	373	32	4	0	0	0	36	0	0	0	0	36	0	0	36
Shippan Place	521 Shippan Avenue	Stamford	Elderly	148	7	2	0	0	0	9	0	0	0	0	9	0	0	9
Sigourney Square	280-282 Sigourney Street	Hartford	Elderly	42	7	0	0	0	0	7	0	0	7	0	0	0	0	7
Silver Pond Apartments	656 Center Street	Wallingford	Elderly	160	6	21	3	0	0	30	30	0	0	0	0	0	0	30
Sleeping Giant Apartments	1238 Hartford Tumpike	Vernon	Family	106	6	12	4	1	1	24	15	9	0	0	0	0	0	24
Smithfield Gardens	26-28 Smith Street	Seymour	Elderly	56	0	12	2	0	0	14	14	0	0	0	0	0	0	14
Soromundi Commons	135 Broad Street	Hartford	SH*	48	21	0	0	0	0	21	1	18	2	0	0	0	0	21
South Green	65 Church Street	Middletown	Elderly	125	4	5	1	0	0	10	8	2	0	0	0	0	0	10
Southford Park	1-31 National Avenue	Waterbury	Family	212	6	8	10	0	0	24	23	1	0	0	0	0	0	24
Southwood Square I	14 Southwood Drive	Stamford	Family	149	14	0	0	0	0	14	3	8	3	0	0	0	0	14
Southwood Square - Phase 2	14 Southwood Drive	Stamford	Family	110	11	2	1	0	0	14	1	9	2	0	2	0	0	14
Southwood Square - Phase 3	14 Southwood Drive	Stamford	Family	56	0	1	1	0	0	2	0	2	0	0	0	0	0	2
Springville Mill	155 West Main Street	Vernon	Family	175	1	13	22	5	17	58	53	3	0	0	0	0	2	58
St. Mary Home	291 Steele Road	West Hartford	Elderly	100	8	4	0	0	0	12	10	2	0	0	0	0	0	12
St. Mary's Elderly	1451 Main Street	East Hartford	Elderly	56	6	4	0	0	0	12	9	1	0	0	0	0	0	12
					0	4	0	0	0	10	9	1	0	0	0	0	0	10
St. Mary's Residence St. Maurice	41 Beaver Street 358 Glenbrook Road	New Britain Stamford	Family Elderly	51 30	0	6	0	0	0	6	3	1	1	0	0	1	0	6
					0	2	1	0	0	3		3	0	0		0	0	3
St. Paul's Co-op	28 Martin Luther King Drive	Norwalk	Family	86	-						0				0			
St. Stephen's Townhouse	13 A-G Rogers Street	Branford	Family	7	1	0	0	0	0	1	0	1	0	0	0	0	0	1
Stamford Green	482 West Main Street	Stamford	Elderly	91	6	1	0	0	0	7	0	0	0	0	7	0	0	7
Station Place	Whitford Court - P.O. Box 655	North Canaan	Family	37	3	1	0	0	0	4	0	0	0	0	4	0	0	4
Sterling Market Lofts	1042-1060 Broad Street	Bridgeport	Family	61	0	1	1	0	0	2	1	1	0	0	0	0	0	2
Stonebridge Apartments	Deming Road	Berlin	Elderly	110	3	2	0	0	0	5	5	0	0	0	0	0	0	5
Stonebridge II Apartments	Deming Road	Berlin	Elderly	84	2	4	4	0	0	10	8	2	0	0	0	0	0	10
Summer Brook Apartments	Darling Street	Southington	Family	180	4	15	10	0	0	29	15	2	6	0	1	5	0	29
Summitwoods	3 Summitwoods	Norwich	Family	120	3	6	22	7	5	43	32	6	4	0	0	1	0	43
Summitwoods II	15 Mopsic Court	Norwich	Family	22	10	12	0	0	0	22	10	5	6	0	0	1	0	22
Sunrise Terrace	32-38 Old Ridgebury Road	Danbury	SH*	8	2	3	1	0	1	7	5	1	1	0	0	0	0	7
Sunset Ridge	7 Mountain Ridge Terrace	New Haven	Family	312	20	46	17	0	0	83	21	35	24	0	3	0	0	83
Taftville	91 South 2nd Avenue	Norwich	Family	17	2	1	0	0	0	3	0	2	1	0	0	0	0	3
Temple Street	#21 & #29 Temple Street	Hartford	Family	120	40	3	1	5	31	80	57	10	4	0	4	5	0	80
Theresa A. Rook	501 Rook Road	Cromwell	Elderly	64	0	3	5	0	1	9	9	0	0	0	0	0	0	9
Thomas Merton Homes	65 Madison Avenue & 152-168 Catherine Street	Bridgeport	SH*	22	13	2	0	0	0	15	1	6	8	0	0	0	0	15
Torrant House	118 Broad Street	Plainville	Family	44	5	0	0	0	0	5	0	0	0	0	5	0	0	5
Torringford West	356 Torringford West Street	Torrington	Elderly	79	4	5	0	0	0	9	0	0	0	0	9	0	0	9
Tower II	1491 Central Avenue	Bridgeport	Elderly	137	17	3	0	0	0	20	0	0	0	0	20	0	0	20
Treadwell Commons	374 Treadwell Street	Hamden	SH*	10	1	1	0	0	0	2	0	1	1	0	0	0	0	2
Truman Park	71 Truman Street	Bridgeport	Elderly	30	2	1	0	0	0	3	2	1	0	0	0	0	0	3
Trumbull Centre	100 Trumbull Street	Hartford	Family	100	0	0	0	5	45	50	37	4	1	0	1	7	0	50
Union Street Co-op.	Jennifer's Way	Manchester	Family	25	0	3	0	0	0	3	0	1	2	0	0	0	0	3
Unity Heights	440 Lyon Terrace	Bridgeport	Family	50	0	1	1	0	0	2	0	0	2	0	0	0	0	2
Valley Park Apartments	412-416 South Main Street	Torrington	SH*	13	4	0	0	0	0	4	4	0	0	0	0	0	0	4
Velvet Mill	185 Pine Street	Manchester	Family	210	5	1	19	19	24	68	52	11	3	0	2	0	0	68
Village Apartments	6 Evansville Avenue	Meriden	Family	22	0	0	0	0	0	0	0	0	0	0	0	0	0	0
	1-40 Hales Court	Westport	Family	78	14	10	3	0	0	27	20	3	3	0	1	0	0	27

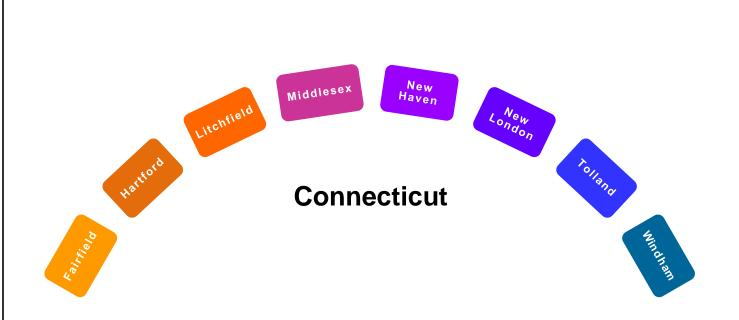
					Inc	ome as a Pe	rcent of Are	a Median Inco	ome					Ethnic Type				
Development Name	Address	Municipality	Housing Type	Units	<25%	25%-50%	51%-80%	81%-100%	>100%	Total	Non- Minority	African American	Hispanic or Latino	Native American	Other	Asian	Unknown	Total
Village at Killingly	600 Lindenwood Drive	Dayville	Family	116	12	3	0	0	0	15	13	1	0	0	0	1	0	15
Village at Yorkshire	565 Middle Road	Farmington	Elderly	91	3	8	1	0	0	12	12	0	0	0	0	0	0	12
Village Court	70 Mechanic Street	Norwich	Elderly	75	4	2	0	0	0	6	0	0	0	0	6	0	0	6
Watertown Crossings	100 Fulkerson Drive	Waterbury	Family	108	4	9	11	0	0	24	1	14	9	0	0	0	0	24
Watson Farm	Deming Road	South Windsor	Elderly	72	3	3	2	0	0	8	6	2	0	0	0	0	0	8
Wauregan Hotel	25 Broadway	Norwich	Family	70	4	17	1	0	1	23	16	3	3	0	1	0	0	23
Webster St. Mutual Housing	63-75 Webster Street	Hartford	Family	30	0	4	0	0	0	4	0	1	3	0	0	0	0	4
Wequonnoc Village	24 North Fifth Avenue	Taftville	Elderly	97	8	6	0	0	0	14	0	0	0	0	14	0	0	14
West Hartford Fellowship	36-54 Starkel Hill Road	West Hartford	Elderly	70	1	5	3	0	0	9	5	3	1	0	0	0	0	9
Westar Apartments	94 West Street	Vernon	Family	65	5	5	4	2	2	18	12	4	0	0	0	1	1	18
Westport Rotary Centennial House	10 West End Avenue	Westport	SH*	6	1	0	0	0	0	1	0	0	0	0	1	0	0	1
Westwood (fka 58 Progress Dr. or Vidal Court)	58 Progress Drive	Stamford	Family	95	42	26	5	0	0	73	23	31	14	0	3	2	0	73
Westwood Village	170 Shelton Avenue	New Haven	Family	48	3	1	0	0	0	4	0	0	0	0	4	0	0	4
Westwoods Apartments	312-314 Scott Swamp Road	Farmington	Family	34	2	2	0	0	0	4	3	0	0	0	1	0	0	4
Whalley Terrace Supportive Housing	560 Whalley Avenue	New Haven	SH*	22	2	0	0	0	0	2	1	1	0	0	0	0	0	2
Whispering Pines Phase II	100 Whispering Pines	Avon	Elderly	53	2	1	1	0	0	4	4	0	0	0	0	0	0	4
William H. Warner	15-23 Lucy Street	Woodbridge	Elderly	30	1	1	1	0	1	4	4	0	0	0	0	0	0	4
Willow Arms	446 Main Street	East Hartford	Elderly	96	6	4	1	0	0	11	0	0	0	0	11	0	0	11
Willowcrest Apartments	Stoneycrest Drive	Middletown	Family	151	5	10	7	1	0	23	10	12	0	0	1	0	0	23
Winthrop Drive Co-Op	1-6 Winthrop Drive	Farmington	Family	12	0	1	1	0	0	2	2	0	0	0	0	0	0	2
Wintonbury II	3-9 Bestor Lane	Bloomfield	Elderly	84	2	1	0	0	0	3	0	3	0	0	0	0	0	3
Womens Center / CIL Properties	Scattered Sites	New London / Norwich	SH*	4	0	0	0	0	0	0	0	0	0	0	0	0	0	0
Woodland Hills Apartments	330 Highland Avenue	Torrington	Family	176	12	4	0	0	0	16	3	0	12	0	0	1	0	16
Woodrow Wilson	339 Hunting Hill Avenue	Middletown	Family	66	0	0	4	3	6	13	13	0	0	0	0	0	0	13
Woodside Village	8 Dorothy Drive	Bloomfield	Elderly	177	4	13	2	0	0	19	0	0	0	0	19	0	0	19
Woodview Apartments	88 Cobb Street	Oakville	Elderly	80	5	2	1	0	0	8	0	0	0	0	8	0	0	8
Woodward Cliffs	53-55 Woodward Avenue	Norwalk	Family	6	0	0	0	0	0	0	0	0	0	0	0	0	0	0
Wyllys Lisbon	26-28 Lisbon Street	Hartford	Family	35	0	4	1	0	0	5	0	3	2	0	0	0	0	5
Yale Street Commons	100 Yale Street	Bridgeport	Family	44	1	1	1	0	0	3	0	1	2	0	0	0	0	3

20,490 1,287 985 594 192 403 3,461 1,661 580 346 0 761 69 44 3,461

Number of developments reported = 249

* = Supportive Housing

Did not report



Multifamily Portfolio

Table 6b Private Housing Persons In Residence

Section 6b provides data on the number of tenants in residence (by development) in the Authority's private housing portfolio.

					Inc	ome as a Pe	rcent of Area	Median Inco	ome					Ethnic Type				
Development Name	Address	Municipality	Housing Type	Units	<25%	25%-50%	51%-80%	81%-100%	>100%	Total	Non-	African	Hispanic or	Native	Other	Asian	Unknown	Total
213 Buckingham Street	213-217 Buckingham Street	Hartford	Family	24	9	7	2	0	0	18	Minority 1	American 3	Latino 12	American 0	0	0	2	18
Amston Village	Route 85 and Old Amston Road	Colchester	Elderly	32	4	23	3	0	0	30	26	4	0	0	0	0	0	30
Arch Street Housing	59 & 65 Arch Street	New Britain	SH*	21	-	20	5	0	0	50	20	-	0	0	0	0		
Areyto Apts. (fka Casa Bridgeport)	665 Artic Street	Bridgeport	SH*	20	19	1	0	0	0	20	3	4	13	0	0	0	0	20
Armoury, The	255 Pleasant Street	Windham	Family	30	19	3	5	1	2	30	21	0	9	0	0	0	0	30
Artspace Norwich	35 Chestnut Street	Norwich	Family	58	10	22	18	4	2	56	30	10	4	0	12	0	0	56
Artspace Windham	480 Main Street	Windham	Family	48	8	12	17	7	3	47	26	1	19	0	0	0	1	47
Atlantic Park Apartments	658-668 Atlantic Street	Stamford	SH*	27	27	0	0	0	0	27	8	15	4	0	0	0	0	27
	525 Palisade Avenue	Bridgeport	Elderly	186	114	62	4	0	0	180	0	0	4	0	180	0	0	180
Augustana Homes Augustus Manor	101 Main Street	Stamford	Elderly	105	99	6	0	0	0	105	1	0	0	0	104	0	0	105
Avery Heights	300 Brandagee Avenue	Groton	Elderly	105	44	45	15	0	0	105	0	0	0	0	104	0	0	105
	140 Fairfield Avenue					45	0	0	0	83	0	0	0	0	83	0	0	83
Barnum House		Bridgeport	Elderly	84	72			-			-	-		0		-		
Berger Building	135 Derby Avenue	New Haven	Elderly	144	104	39	1	0	0	144	0	0	0	-	144	0	0	144
Berry Patch I	Oakland Road (Rte 30)	South Windsor	Elderly	102	30	51	18	0	0	99	90	7	2	0	0	0	0	99
Berry Patch II	Buckland Road and Deming	South Windsor	Elderly	94	26	39	24	0	0	89	83	6	0	0	0	0	0	89
Beth-El Mutual Housing (aka Liberty Pointe)	85 New Haven Avenue	Milford	SH*	5		-											-	
Bethel A M E	30-32 Merwin Street	Norwalk	Family	10	0	5	5	0	0	10	0	10	0	0	0	0	0	10
Bigelow Commons	55 Main Street	Enfield	Family	471	17	21	117	91	202	448	356	30	17	0	19	26	0	448
Birch Meadow	850 Parker Street	Manchester	Elderly	100	11	53	29	2	1	96	85	11	0	0	0	0	0	96
Boulder Ridge	400 Commerce Drive	Canton	Elderly	98	26	38	28	0	0	92	90	2	0	0	0	0	0	92
Bradley Estates I	435 Bradley Avenue	Meriden	Family	74	57	51	7	0	0	115	38	0	0	0	77	0	0	115
Bradley Estates II	50-62 Nutmeg Street	Meriden	Family	42	19	19	3	0	0	41	20	4	17	0	0	0	0	41
Brick Row	25 Vermont Drive	Willimantic	SH*	30	30	0	0	0	0	30	19	4	7	0	0	0	0	30
Bridgeport Elderly (fka 2400 North Avenue)	2400 North Avenue	Bridgeport	Elderly	85	46	35	2	0	0	83	33	18	27	0	4	1	0	83
Brookside Village Apartments	111 Brookside Lane	Pawcatuck	Elderly	160	99	48	2	0	0	149	134	8	4	0	3	0	0	149
Burritt House	67 West Main Street	New Britain	Elderly	65	50	14	1	0	0	65	0	0	0	0	65	0	0	65
Burritt School Apartments	75 North Street	New Britain	Elderly	110	91	19	0	0	0	110	0	0	0	0	110	0	0	110
Byam Village	1782 Meriden Road	Waterbury	Family	46	23	20	2	0	0	45	38	6	0	0	0	1	0	45
Canaan Parish	30-32 Merwin Street	Norwalk	Family	60	49	3	0	0	0	52	39	11	1	0	0	0	1	52
Canterbury Gardens	545 Sherman Parkway	New Haven	SH*	34														
Capitol Plaza	290 Main Street	Ansonia	Elderly	20	20	0	0	0	0	20	0	0	0	0	20	0	0	20
Carmen Romano (fka Parnell Place)	67 Sackett Point Road	North Haven	Elderly	103	16	57	24	1	0	98	87	4	4	0	3	0	0	98
Casa de Francisco	168 Hungerford Street	Hartford	SH*	50	42	4	0	0	0	46	7	22	16	0	0	1	0	46
Casa Familia	Sylvan Avenue / Stevens Avenue	New Haven	Family	30	11	13	4	1	0	29	0	4	24	0	0	0	1	29
Castle Apartments	100 Norton Park Road	Plainville	Family	46	10	27	7	0	0	44	28	6	10	0	0	0	0	44
Cathedral Green	809 Asylum Avenue	Hartford	SH*	28	18	7	1	0	0	26	1	13	5	0	0	7	0	26
Cedar Hill	1465 State Street	New Haven	SH*	25	22	3	0	0	0	25	12	12	1	0	0	0	0	25
Charles Street Place	122 Charles Street	Meriden	Family	80	13	27	27	1	5	73	31	16	24	0	2	0	0	73
Chase Manor I	65 Norman Road	Norwich	Elderly	50	36	12	1	0	0	49	39	1	6	0	1	2	0	49
Cheshire Hillside Village I	175 East Mitchell Avenue	Cheshire	Elderly	50	25	22	3	0	0	50	0	0	0	0	50	0	0	50
Cheshire Hillside Village II	175 East Mitchell Avenue	Cheshire	Elderly	50	25	22	3	0	0	50	0	0	0	0	50	0	0	50
Chestnut Grove	200 Chestnut Grove	New Milford	Elderly	40	7	15	11	3	1	37	37	0	0	0	0	0	0	37
Cityscape Apartments	Scattered Sites	Hartford	Family	74	22	30	8	0	0	60	1	10	48	0	1	0	0	60
Clifford House	1450 Main Street	Bridgeport	Elderly	101	76	22	2	0	0	100	38	35	27	0	0	0	0	100
Clocktower Mill	63 Elm Street	Manchester	Family	185	8	14	66	31	47	166	125	22	10	0	8	1	0	166
Colony (The)	41 Ludlow Street	Stamford	SH*	29	27	1	0	0	0	28	11	14	3	0	0	0	0	28
Cornerstone Residential	127-129 Pendelton Street	New Haven	SH*	4			-	-	-				-	-		-		
Cornfield Apartments	60 Pinney Street (Route 286)	Ellington	Family	216	6	27	98	39	39	209	197	6	4	0	2	0	0	209
Country Place	1 Birch Circle	Colchester	Family	112	12	55	36	3	2	108	83	9	7	0	3	6	0	108
Country Place II	Norwich Avenue & Chestnut Hill Road	Colchester	Family	82	9	29	25	7	7	77	67	7	2	0	1	0	0	77
Country Flace II	12 Wolf Hill Road	Wolcott	Elderly	54	7	41	6	0	0	54	0	0	0	0	54	0	0	54
Countrywood at Enfield	One Gatewood Drive	Enfield	Family	208	3	20	90	47	41	201	166	13	7	0	14	1	0	201
Countrywood at Vernon	631 Talcottville Road	Vernon	Family	148	2	29	70	23	16	140	94	17	11	0	16	2	0	140
Crescent Building (The)	431 Washington Avenue	Bridgeport	SH*	38	28	6	0	0	0	34	18	10	6	0	0	0	0	34
Crestwood Co-operative	300 Ely Avenue	Norwalk	Family	19			0.7	1=										
Crossroads of Enfield	91 Daro Drive	Enfield	Family	90	4	17	28	17	23	89	79	4	3	0	3	0	0	89
CUHO - Grand Avenue	399-403 Grand Avenue	New Haven	Family	5	4	0	0	0	0	4	0	1	2	0	0	0	1	4
CUHO - Phoenix	99-103 Chapel Street	New Haven	Family	25	22	0	0	0	0	22	0	11	8	0	0	0	3	22

																		as of Se
					Inc	come as a Pe	cent of Area	Median Inco	ome					Ethnic Type				
Development Name	Address	Municipality	Housing Type	Units	<25%	25%-50%	51%-80%	81%-100%	>100%	Total	Non- Minority	African American	Hispanic or Latino	Native American	Other	Asian	Unknown	Total
Danbury Commons	51 Main Street	Danbury	Elderly	188	144	41	2	0	0	187	1	0	0	0	186	0	0	187
Danbury Tower	40 William Street	Danbury	Elderly	81	63	16	1	0	0	80	0	0	0	0	80	0	0	80
Deer Meadow	1 Deer Meadow Drive	Bloomfield	Family	48	5	15	19	3	5	47	4	40	2	0	0	1	0	47
Deerfield Village	10 King Arthur Drive	East Lyme	Family	100	1	38	42	6	8	95	79	2	7	0	6	0	1	95
Dillon Place	100E Hendricxsen Avenue	Hartford	Family	65	17	31	11	1	2	62	1	23	37	0	1	0	0	62
Don B. Oquendo Co-Operative	11 Erwin Place	New Britain	Family	6														
Dye House	190 Pine Street	Manchester	Family	57	12	4	3	0	0	19	8	11	0	0	0	0	0	19
Eastgate II	36-3 Maybury Circle	Waterbury	Elderly	44	19	22	3	0	0	44	0	0	0	0	44	0	0	44
Easton Place	32-E Jaidee Drive	East Hartford	Family	50	6	27	12	2	1	48	2	32	14	0	0	0	0	48
Elizabeth Square	112-120 Elizabeth Street	Norwich	Family	29	12	9	5	0	0	26	12	10	3	0	0	1	0	26
Ella Grasso	65 Ballou Street	Putnam	Elderly	72	25	37	9	1	0	72	0	0	0	0	72	0	0	72
Elms Common	965 Elms Common Drive	Rocky Hill	Family	156	14	16	42	23	51	146	91	11	5	0	4	35	0	146
Eno Farms	1602 Hopmeadow Street	Simsbury	Family	50	6	15	26	1	0	48	24	16	0	0	8	0	0	48
Essex Place	1317 East Street	New Britain	Family	150	129	1	5	8	2	145	121	14	4	0	4	2	0	145
Exchange Place	44 Center Street	Waterbury	Elderly	150	96	51	3	0	0	150	1	0	0	0	149	0	0	150
Executive Square House	100 Executive Square	Wethersfield	Elderly	240	147	92	1	0	0	240	1	0	0	0	239	0	0	240
Fair Street	80 Fair Street	Norwalk	Family	57	23	17	14	1	0	55	15	26	5	0	9	0	0	55
Fairfield Avenue	1062 Fairfield Avenue	Bridgeport	SH*	34	23	7	0	0	0	30	9	13	8	0	0	0	0	30
Fairgate Apartments	25 Fairfield Avenue	Stamford	Family	90	52	29	4	0	0	85	10	48	17	0	9	0	1	85
Fellowship Commons	992-1000 Whalley Avenue	New Haven	SH*	18	13	4	0	0	0	17	12	3	2	0	0	0	0	17
Ferry Street	368-386 Ferry Street	New Haven	SH*	24	10	8	5	0	0	23	0	9	14	0	0	0	0	23
First Church Village	117 Wells Road	Wethersfield	Elderly	75	40	34	1	0	0	75	2	0	0	0	73	0	0	75
First Step / Sound Community Service	Scattered Sites	Groton/New London	SH*	13	12	1	0	0	0	13	9	3	1	0	0	0	0	13
Fitch Court	156 Bloomfield Avenue	Windsor	Elderly	40	13	20	6	0	0	39	17	22	0	0	0	0	0	39
Florence Mill	121 West Main Street	Rockville	Elderly	114	48	52	12	1	0	113	1	0	0	0	111	0	1	113
Florence Virtue	49 Charles Street	New Haven	Family	129	20	46	44	8	3	121	0	119	2	0	0	0	0	121
Franklin Apartments (fka Park City Apts.)	12 Garden Street	Bridgeport	SH*	48	41	7	0	0	0	48	8	27	13	0	0	0	0	48
Freshwater Pond	Thistle Lane, Bldg #4	Enfield	Family	75	53	21	0	1	0	75	50	8	10	0	5	2	0	75
Friendship House	28 Perry Street	Stamford	SH*	121	61	48	11	0	0	120	1	101	18	0	0	0	0	120
Frog Hollow Homes	144-146,178-184,191-192 Affleck Street	Hartford	Family	26	9	12	2	0	1	24	0	1	23	0	0	0	0	24
Frost Homestead	16 Mortimer Street	Waterbury	Family	63	5	12	2	0	1	27	0		20	0	0	0	0	24
Full Circle (fka Carter Court)	Full Circle	Glastonbury	Family	20	6	7	6	0	0	19	9	3	7	0	0	0	0	19
Glen (The)	130 Willow Street	Winsted	Elderly	48	10	29	7	1	0	47	47	0	0	0	0	0	0	47
Glenbrook Manor	10 Glenbrook Road	Stamford	Elderly	44	35	8	1	0	0	44	0	0	0	0	44	0	0	44
Green Court / NEHEMIAH	25 Green Street	Middletown	Family	15	35	0	1	0	0	44	0	0	0	0	44	0	0	44
Griswold Hills					17	34	25	9	27	100	74	27	15	0	4	2	0	122
Groton Pilots	10 Griswold Hills Drive Scattered Sites	Newington Groton	Family SH*	128 6	5	1	35	0	0	122	3	1	15	0	0	0	0	6
				120	-		8	0		120			0	-	120	0	0	120
Hamilton Park Apartments	281 Hamilton Avenue	Norwich	Elderly		58	54		0	0		0	0		0		0		
Hanover Towers	76 Butler Street	Meriden	Elderly	100	67	31	1		0	99	0	0	0	0	99		0	99
Harbor Towers	60 Hanover Street 651 State Street	Meriden	Elderly	202	152		0	0	0	201	0	0	0	0	201	0	0	201
Harrison Apartments		Bridgeport	SH*	102	96	3	0	0	0	99	17	44	38	0	0	0	0	99
Hart Street Gardens	437-473 Arch Street	New Britain	Family	20	8	8	2	0	0	18	1	2	15	0	0	0	0	18
Hartford East	886 Main Street	East Hartford	Elderly	120	83	36	1	0	0	120	0	0	0	0	120	0	0	120
Hedgewood Apartments	Sandy Lane	Norwich	Family	100	16	48	20	5	5	94	47	18	26	0	3	0	0	94
Herbert T. Clark	43 Canione Road	Glastonbury	Elderly	25	4	14	2	0	0	20	19	1	0	0	0	0	0	20
Heritage Commons	38 Boston Road	Middletown	Elderly	89	7	39	19	8	4	77	77	0	0	0	0	0	0	77
Heritage Glen Apartments	Route 6	Farmington	Family	68	47	10	8	0	0	65	42	11	8	0	3	1	0	65
Highwood Gardens	324 Goodrich Street	Hamden	Family	15	9	6	0	0	0	15	0	0	0	0	15	0	0	15
Hill Central Community Co-operative	259 1/2 Putnam Street	New Haven	Family	72	39	19	8	1	0	67	0	42	25	0	0	0	0	67
Hillcrest (fka Hillstead / Kelly Farm)	1-88 Pioneer Lane	South Windsor	Elderly	88	26	42	18	0	0	86	82	2	2	0	0	0	0	86
Historic Asylum Hill	926-930 Asylum Avenue	Hartford	Family	24	5	14	2	0	0	21	0	12	9	0	0	0	0	21
Hollander Building	410 Asylum Street	Hartford	Family	58	10	20	23	3	8	64	22	26	13	0	0	3	0	64
Howard Apartments	672-674 Howard Avenue	New Haven	Family	13	13	0	0	0	0	13	0	0	0	0	13	0	0	13
Hudson View Commons	519-533 & 541-543 Hudson Street	Hartford	SH*	28	25	2	0	0	0	27	7	7	13	0	0	0	0	27
Hunter's Ridge	1-51 Hunters Ridge	Unionville	Elderly	51	11	28	6	0	0	45	44	0	0	0	1	0	0	45
Huntington Place	1235 Huntington Tpke.	Trumbull	Elderly	40	15	21	3	0	0	39	20	11	8	0	0	0	0	39
Huntington Towers	149 Huntington Street	New London	Elderly	121	103	17	0	0	0	120	0	0	0	0	120	0	0	120
		Bristol							50			25	25	0	13	0	0	269

					Inc	ome as a Pe	rcent of Area	I Median Inc	ome					Ethnic Type				
Development Name	Address	Municipality	Housing Type	Units	<25%	25%-50%	51%-80%	81%-100%	>100%	Total	Non- Minority	African American	Hispanic or Latino	Native American	Other	Asian	Unknown	Total
Indian Field Apartments	11-35 Fort Hill Road	New Milford	SH*	40	13	14	9	0	0	36	24	5	4	0	0	3	0	36
Ives Manor	198 Main Street	Danbury	Elderly	98	86	12	0	0	0	98	0	0	0	0	97	1	0	98
Jarvis Court	58 Jarvis Court	Fairfield	SH*	8	3	3	2	0	0	8	3	2	2	0	1	0	0	8
John B. Sliney House	21 Rice Terrace	Branford	Elderly	38	14	21	3	0	0	38	0	0	0	0	38	0	0	38
Josephine Towers	24 Union Street	Waterbury	Elderly	125	64	53	7	0	0	124	0	1	0	0	123	0	0	124
Kimberly Place	19 Main Street	Danbury	Elderly	117	82	33	1	0	0	116	1	0	0	0	115	0	0	116
King George	730 George Street	New Haven	Family	58														
Kingswood Apartments	Ash Street	Willimantic	Family	110	17	51	17	1	4	90	51	4	32	0	2	1	0	90
Laurel Commons	79 Gay and 4-6 Fruit Street	Winsted	Elderly	44	11	25	5	0	1	42	42	0	0	0	0	0	0	42
Laurel Estates	2 Farmcrest Drive	Waterbury	Family	276	161	97	17	1	0	276	0	0	0	0	276	0	0	276
Leeway / CIL Properties	Scattered Sites	New Haven	SH*	5	4	1	0	0	0	5	2	2	1	0	0	0	0	5
Legion Avenue Court	Legion Avenue	New Haven	Family	27	25	2	0	0	0	27	0	0	0	0	27	0	0	27
Liberty Commons	8 Liberty Street	Middletown	SH*	40	33	3	0	0	0	36	19	14	3	0	0	0	0	36
Liberty Park I	14 Liberty Street	Ansonia	Family	30	7	5	4	10	0	26	4	21	1	0	0	0	0	26
Liberty Park II	14 Liberty Street	Ansonia	Family	8	4	3	. 1	0	0	8	0	0	0	0	8	0	0	8
Linden Place	10-12 Linden Place	Stamford	Family	6	4	2	0	0	0	6	0	0	0	0	6	0	0	6
Ludlow Townhouses	73-3 Ludlow Street	Stamford	Family	36	4	14	4	1	0	33	1	32	0	0	0	0	0	33
Luther Ridge		Middletown	Elderly	45	6	35	4	0	0	45	41	32	0	0	0	0	3	45
M.D. Fox School	628 Congdon Street West	Hartford	Elderly	45 90	86	4	4	0	0	90	0	0	0	0	90	0	0	90
	461 Washington Street				86	4	0	0	0	90	0	0	0	0	90	0	0	90
Macedonia Townhouses	505 Beaver Street	Ansonia	Family	17													-	
Maple Hill Apartments	20-28 South Broad Street	Meriden	Elderly	32	14	18	0	0	0	32	0	0	0	0	32	0	0	32
Mapleview Towers	51 Grove Street	Stamford	Elderly	101	82	17	1	0	0	100	0	0	0	0	100	0	0	100
Maplewood School	434 Maplewood Avenue	Bridgeport	Family	32	11	11	5	1	0	28	1	8	15	0	4	0	0	28
Market Square	65 Constance Leigh Drive	Newington	Elderly	75	38	35	2	0	0	75	2	0	0	0	73	0	0	75
Mary Seymour Place Apartments	2185-2209 & 2255-2259 Main Street	Hartford	SH*	30	28	2	0	0	0	30	3	22	5	0	0	0	0	30
McCall Foundation, The	221-225 Migeon Street	Torrington	SH*	4	2	1	1	0	0	4	4	0	0	0	0	0	0	4
Meridian Tower	52 Sheila Court	Bristol	Elderly	173	88	85	0	0	0	173	0	0	0	0	173	0	0	173
Middlesex Pilots	Scattered Sites	Middletown	SH*	21	14	5	0	0	0	19	3	13	1	0	1	0	1	19
Mill Pond	Depot Street	Broad Brook	Family	360	43	62	31	1	0	137	54	55	27	0	1	0	0	137
Mohican Senior Apartments	281 State Street	New London	Elderly	146	114	29	2	0	0	145	0	0	0	0	145	0	0	145
Naubuc Green	193 Welles Street	Glastonbury	Elderly	110	45	62	3	0	0	110	0	0	0	0	110	0	0	110
New Algiers	86 West Main Street	Stamford	Family	12	7	5	0	0	0	12	0	0	0	0	12	0	0	12
Ninth Square (Tax Exempt)	85 Orange Street	New Haven	Family	258	106	63	71	24	55	319	76	151	43	0	33	16	0	319
Ninth Square (Taxable)	85 Orange Street	New Haven	Family	77	See 86007F													
Normandy Heights	395 Brittany Farms Road	New Britain	Family	150	17	13	38	31	34	133	68	14	7	0	43	1	0	133
North End Gateway	1450 Main Street	Hartford	Family	57	20	31	6	0	0	57	23	34	0	0	0	0	0	57
Norwalk Elderly Apartments	1 Leonard Street	Norwalk	Elderly	52	45	7	0	0	0	52	0	0	0	0	52	0	0	52
Oak Knoll	554 Connecticut Avenue, #101	Norwalk	Family	42														
Old Farms Crossing	Sandscreen Road	Avon	Family	45	7	12	17	2	1	39	26	7	3	0	0	2	1	39
Orchard Ridge	Webster Street	Berlin	Elderly	120	34	57	25	0	0	116	111	3	2	0	0	0	0	116
Parish Court	175 Warde Terrace	Fairfield	Elderly	100	41	43	0	0	0	84	8	0	0	0	75	0	1	84
Park Ridge I	10 Hard Street	New Haven	Elderly	72	21	40	9	1	0	71	0	0	0	0	71	0	0	71
Park Ridge Towers II	25 Hard Street	New Haven	Elderly	28	16	10	1	1	0	28	0	1	0	0	27	0	0	28
Park Ridge Towers II - ITA	40 Austin Street	New Haven	Elderly	60	32	22	4	0	0	58	21	22	6	0	3	0	6	58
Park Square West	75 Summer Street	Stamford	Family	143	101	7	8	0	0	116	9	10	4	0	0	0	93	116
Peachtree Village	60 Darling Drive	Avon	Elderly	103	23	25	12	0	0	60	56	3	0	0	0	1	0	60
Plaza on the Green	2 North Main Street	Waterbury	Elderly	157	107	48	2	0	0	157	0	0	0	0	157	0	0	157
Poquonnock Village	1039 Poquonnock Road	Groton	Elderly	114	62	49	2	0	0	113	0	0	0	0	113	0	0	113
Presidential Gardens	573 Dixwell Avenue	New Haven	Family	63	50	13	0	0	0	63	0	0	0	0	63	0	0	63
Putnam Park	751-757 Park Street	Hartford	Family	18	6	4	1	0	0	11	0	0	11	0	0	0	0	11
Quarry Knoll II	Quarry Knoll Drive	Greenwich	Elderly	40	33	6	1	0	0	40	0	0	0	0	40	0	0	40
Quebec Square	31 Tiffany Street	Brooklyn	Family	57	37	18	2	0	0	57	0	0	0	0	57	0	0	57
Quinnipiac Terrace - Phase 3	Bailey, Peck and Front Street	New Haven	Family	33	21	11	- 1	0	0	33	1	16	16	0	0	0	0	33
Redstone Gardens	Surrey Drive	Bristol	Family	132	20	52	25	2	2	101	77	3	15	0	6	0	0	101
Reliance House at Avery	15 Avery Street	Norwich	SH*	4	4	0	0	0	0	4	4	0	0	0	0	0	0	4
Renaissance Hill	Vernon Street	New Haven	Family	43	33	8	2	0	0	43	0	0	0	0	43	0	0	43
Renaissance Plaza	210 Washington Avenue	Bridgeport	Family	81	21	33	11	0	3	68	3	18	44	0	43	0	1	68
					40	47	3	0	0	90	57		7	0	2	0		
Retreat, The	90 Retreat Avenue	Hartford	Elderly	100	40	4/	3	U	U	90	5/	24	1	U	2	U	0	90

1-40 Hales Court

Village at Hales Court

Westport

Family

78 16

10

3

0

0

					Inc	ome as a Pe	cent of Area	Median Inc	ome					Ethnic Type				
Development Name	Address	Municipality	Housing Type	Units	<25%	25%-50%	51%-80%	81%-100%	>100%	Total	Non- Minority	African American	Hispanic or Latino	Native American	Other	Asian	Unknown	Total
Rippowam Manor	11 North Street	Stamford	Elderly	82	154	7	0	0	0	161	61	3	7	0	81	9	0	161
River Commons	15 School Street	Norwalk	Family	34	8	12	9	1	1	31	4	21	5	0	1	0	0	31
River Ridge	2364 State Street	Hamden	Family	62	14	26	11	4	1	56	32	16	7	0	1	0	0	56
River Run	50 Grand Avenue	New Haven	Elderly	140	106	33	1	0	0	140	0	0	0	0	140	0	0	140
Robert Giaimo House	14 Rice Terrace	Branford	Elderly	44	25	19	0	0	0	44	0	0	0	0	44	0	0	44
Robeson Elderly Housing	85 Rosette Street	New Haven	Elderly	22	22	0	0	0	0	22	0	0	0	0	22	0	0	22
Rolling Ridge Apartments	Ridge Court East	West Haven	Family	180	47	45	28	52	0	172	35	84	38	0	13	2	0	172
Sage Pond	1725 Wilbur Cross Parkway	Berlin	Elderly	84	17	39	23	0	0	79	70	8	1	0	0	0	0	79
Samuels Court	3 Scuppo Road	Danbury	SH*	28	25	2	0	0	0	27	21	4	1	0	0	0	1	27
Saranor Apartments	169 Platt Street	Milford	Elderly	120	39	68	8	1	0	116	106	4	5	0	0	0	1	116
Saye Brooke Village West	55 Sheffield Street	Old Saybrook	Elderly	14	3	7	2	1	0	13	13	0	0	0	0	0	0	13
School I	50 Bassett Street	New Britain	Elderly	127	64	57	5	0	0	126	0	0	0	0	126	0	0	126
School II	161 South Main Street	New Britain	Elderly	99	34	61	3	0	0	98	0	0	0	0	98	0	0	98
Shepherd Park	170 Sisson Avenue	Hartford	Elderly	373	302	63	7	0	0	372	0	0	0	0	372	0	0	372
Shippan Place	521 Shippan Avenue	Stamford	Elderly	148	132	15	1	0	0	148	0	0	0	0	146	1	1	148
Sigourney Square	280-282 Sigourney Street	Hartford	Elderly	42	40	1	0	0	0	41	3	10	28	0	0	0	0	41
Silver Pond Apartments	656 Center Street	Wallingford	Elderly	160	34	89	11	0	1	135	125	6	3	0	1	0	0	135
Sleeping Giant Apartments	1238 Hartford Turnpike	Vernon	Family	106	18	40	16	2	2	78	55	15	4	0	2	2	0	78
Smithfield Gardens	26-28 Smith Street	Seymour	Elderly	56	0	50	2	0	0	52	51	0	1	0	0	0	0	52
Soromundi Commons	135 Broad Street	Hartford	SH*	48	46	2	0	0	0	48	11	25	12	0	0	0	0	48
South Green	65 Church Street	Middletown	Elderly	125	64	52	8	0	0	124	85	29	9	0	1	0	0	124
Southford Park	1-31 National Avenue	Waterbury	Family	212	26	55	56	18	9	164	74	9	39	0	41	1	0	164
Southwood Square I	14 Southwood Drive	Stamford	Family	149	112	31	4	0	0	147	13	93	27	0	14	0	0	147
Southwood Square - Phase 2	14 Southwood Drive	Stamford	Family	110	78	21	9	0	0	108	4	73	22	0	9	0	0	108
Southwood Square - Phase 3	14 Southwood Drive	Stamford	Family	56	30	19	5	1	0	55	2	35	16	0	2	0	0	55
Springville Mill	155 West Main Street	Vernon	Family	175	1	27	69	26	32	155	133	16	1	0	2	1	2	155
St. Mary Home	291 Steele Road	West Hartford	Elderly	100	76	15	0	0	0	91	79	7	3	0	2	0	0	91
St. Mary's Elderly	1451 Main Street	East Hartford	Elderly	56	31	19	3	0	0	53	46	5	2	0	0	0	0	53
St. Mary's Residence	41 Beaver Street	New Britain	Family	51			-		-									
St. Maurice	358 Glenbrook Road	Stamford	Elderly	30	6	20	1	0	0	27	22	2	2	0	0	1	0	27
St. Paul's Co-op	28 Martin Luther King Drive	Norwalk	Family	86	38	41	3	0	2	84	11	48	23	0	2	0	0	84
St. Stephen's Townhouse	13 A-G Rogers Street	Branford	Family	7	1	1	3	2	0	7	2	5	0	0	0	0	0	7
Stamford Green	482 West Main Street	Stamford	Elderly	91	81	6	3	0	0	90	0	0	0	0	90	0	0	90
Station Place	Whitford Court - P.O. Box 655	North Canaan	Family	37	22	13	2	0	0	37	0	0	0	0	37	0	0	37
Sterling Market Lofts	1042-1060 Broad Street	Bridgeport	Family	61	14	19	14	5	7	59	32	18	6	0	2	1	0	59
Stonebridge Apartments	Deming Road	Berlin	Elderly	110	29	41	32	1	0	103	99	1	2	0	1	0	0	103
Stonebridge II Apartments	Deming Road	Berlin	Elderly	84	24	34	24	0	0	82	79	2	- 1	0	0	0	0	82
Summer Brook Apartments	Darling Street	Southington	Family	180	42	63	46	10	2	163	107	11	26	0	8	11	0	163
Summitwoods	3 Summitwoods	Norwich	Family	120	8	30	36	16	9	99	68	13	13	0	1	4	0	99
Summitwoods II	15 Mopsic Court	Norwich	Family	22	10	12	0	0	0	22	10	5	6	0	0	1	0	22
Sunrise Terrace	32-38 Old Ridgebury Road	Danbury	SH*	8	3	3	1	0	1	8	6	1	1	0	0	0	0	8
Sunset Ridge	7 Mountain Ridge Terrace	New Haven	Family	312	108	128	65	5	2	308	40	182	77	0	9	0	0	308
Taftville	91 South 2nd Avenue	Norwich	Family	17	10	3	3	0	0	16	7	6	3	0	0	0	0	16
Temple Street	#21 & #29 Temple Street	Hartford	Family	120	42	3	4	10	59	118	85	17	5	0	4	7	0	118
Theresa A. Rook	501 Rook Road	Cromwell	Elderly	64	6	35	16	3	3	63	61	2	0	0	0	0	0	63
Thomas Merton Homes	65 Madison Avenue & 152-168 Catherine Street	Bridgeport	SH*	22	19	3	0	0	0	22	1	10	11	0	0	0	0	22
Torrant House	118 Broad Street	Plainville	Family	44	35	9	0	0	0	44	0	0	0	0	44	0	0	44
Torringford West	356 Torringford West Street	Torrington	Elderly	79	36	42	0	0	0	78	0	0	0	0	78	0	0	78
Tower II	1491 Central Avenue	Bridgeport	Elderly	137	112	23	1	0	0	136	0	0	0	0	136	0	0	136
Treadwell Commons	374 Treadwell Street	Hamden	SH*	10	9	1	0	0	0	10	1	5	4	0	0	0	0	10
Truman Park	71 Truman Street	Bridgeport	Elderly	30	18	8	3	0	0	29	25	3	1	0	0	0	0	29
Trumbull Centre	100 Trumbull Street	Hartford	Family	100	0	1	0	13	82	96	71	7	6	0	1	11	0	96
Union Street Co-op.	Jennifer's Way	Manchester	Family	25	7	8	7	2	1	25	10	6	9	0	0	0	0	25
Unity Heights	440 Lyon Terrace	Bridgeport	Family	50	11	24	, 11	2	1	49	1	16	32	0	0	0	0	49
Valley Park Apartments	412-416 South Main Street	Torrington	SH*	13	11	24	0	0	0	13	12	1	0	0	0	0	0	13
Velvet Mill	185 Pine Street	Manchester	Family	210	5	5	70	55	59	194	150	30	9	0	5	0	0	194
Village Apartments	6 Evansville Avenue	Meriden	Family	22	19	1	0	0	0	20	130	1	1	0	0	0	0	20
Village at Hales Court	1-40 Hales Court	Westport	Family	78	16	10	3	0	0	20	22	3	3	0	1	0	0	20

29

22

3

3

0

1

0

0

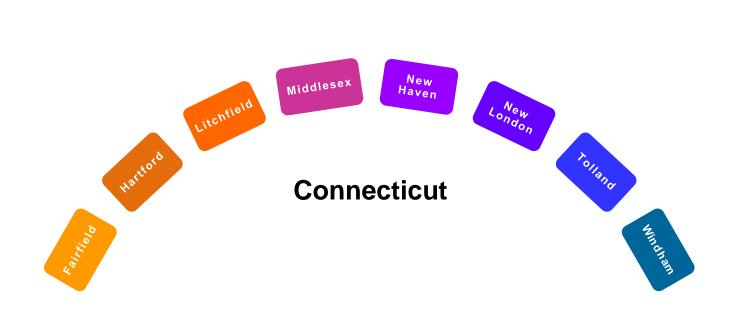
					Inc	ome as a Pe	rcent of Area	a Median Inc	ome					Ethnic Type				
Development Name	Address	Municipality	Housing Type	Units	<25%	25%-50%	51%-80%	81%-100%	>100%	Total	Non- Minority	African American	Hispanic or Latino	Native American	Other	Asian	Unknown	Total
Village at Killingly	600 Lindenwood Drive	Dayville	Family	116	67	40	5	0	0	112	101	8	2	0	0	1	0	112
Village at Yorkshire	565 Middle Road	Farmington	Elderly	91	30	44	14	0	0	88	86	1	1	0	0	0	0	88
Village Court	70 Mechanic Street	Norwich	Elderly	75	47	24	4	0	0	75	1	0	0	0	74	0	0	75
Watertown Crossings	100 Fulkerson Drive	Waterbury	Family	108	24	38	28	2	6	98	8	42	48	0	0	0	0	98
Watson Farm	Deming Road	South Windsor	Elderly	72	20	32	12	0	0	64	58	5	1	0	0	0	0	64
Wauregan Hotel	25 Broadway	Norwich	Family	70	14	35	7	5	1	62	40	9	12	0	1	0	0	62
Webster St. Mutual Housing	63-75 Webster Street	Hartford	Family	30	8	17	4	0	0	29	0	6	23	0	0	0	0	29
Wequonnoc Village	24 North Fifth Avenue	Taftville	Elderly	97	42	51	4	0	0	97	0	0	0	0	97	0	0	97
West Hartford Fellowship	36-54 Starkel Hill Road	West Hartford	Elderly	70	15	41	13	0	0	69	50	13	4	0	0	2	0	69
Westar Apartments	94 West Street	Vernon	Family	65	8	13	24	8	7	60	42	11	3	0	1	2	1	60
Westport Rotary Centennial House	10 West End Avenue	Westport	SH*	6	6	0	0	0	0	6	4	1	0	0	1	0	0	6
Westwood (fka 58 Progress Dr. or Vidal Court)	58 Progress Drive	Stamford	Family	95	42	26	5	0	0	73	23	31	14	0	3	2	0	73
Westwood Village	170 Shelton Avenue	New Haven	Family	48	33	12	3	0	0	48	0	0	0	0	48	0	0	48
Westwoods Apartments	312-314 Scott Swamp Road	Farmington	Family	34	12	12	5	1	2	32	17	11	2	0	2	0	0	32
Whalley Terrace Supportive Housing	560 Whalley Avenue	New Haven	SH*	22	19	3	0	0	0	22	6	12	4	0	0	0	0	22
Whispering Pines Phase II	100 Whispering Pines	Avon	Elderly	53	4	29	7	0	0	40	39	1	0	0	0	0	0	40
William H. Warner	15-23 Lucy Street	Woodbridge	Elderly	30	9	14	4	2	1	30	25	4	0	0	0	0	1	30
Willow Arms	446 Main Street	East Hartford	Elderly	96	48	42	5	0	0	95	0	0	0	0	95	0	0	95
Willowcrest Apartments	Stoneycrest Drive	Middletown	Family	151	31	69	37	3	2	142	71	46	17	0	8	0	0	142
Winthrop Drive Co-Op	1-6 Winthrop Drive	Farmington	Family	12	2	6	2	1	0	11	5	0	0	0	6	0	0	11
Wintonbury II	3-9 Bestor Lane	Bloomfield	Elderly	84	39	38	5	0	0	82	20	60	0	0	1	0	1	82
Womens Center / CIL Properties	Scattered Sites	New London / Norwich	SH*	4	3	1	0	0	0	4	2	1	1	0	0	0	0	4
Woodland Hills Apartments	330 Highland Avenue	Torrington	Family	176	113	51	6	0	0	170	47	10	108	0	0	5	0	170
Woodrow Wilson	339 Hunting Hill Avenue	Middletown	Family	66	2	8	23	14	18	65	62	1	2	0	0	0	0	65
Woodside Village	8 Dorothy Drive	Bloomfield	Elderly	177	69	91	15	1	0	176	0	2	0	0	174	0	0	176
Woodview Apartments	88 Cobb Street	Oakville	Elderly	80	31	46	3	0	0	80	0	0	0	0	80	0	0	80
Woodward Cliffs	53-55 Woodward Avenue	Norwalk	Family	6	1	2	2	0	0	5	1	3	1	0	0	0	0	5
Wyllys Lisbon	26-28 Lisbon Street	Hartford	Family	35	12	13	6	2	0	33	0	14	19	0	0	0	0	33
Yale Street Commons	100 Yale Street	Bridgeport	Family	44	14	14	8	2	2	40	1	8	29	0	2	0	0	40

Number of developments reported = 249

20,490 8,652 6,083 2,594 748 971 19,048 6,925 2,806 1,767 0 7,240 184 126 19,048

* = Supportive Housing

= did not report



Multifamily Portfolio

Table 6c Private Housing Ethnic Composition of Waiting List

Section 6c provides data on the number of persons on a wait list (by development) in the Authority's private housing portfolio.

Development Name 213 Buckingham Street Amston Village Arch Street Housing Areyto Apts. (fka Casa Bridgeport)

Armoury, The Artspace Norwich Artspace Windham Atlantic Park Apartments Augustana Homes Augustus Manor Avery Heights Barnum House Berger Building Berry Patch I Berry Patch I

Bethel A M E Bigelow Commons Birch Meadow Boulder Ridge Bradley Estates I Bradley Estates II Brick Row

Burritt House Burritt School Apartments Byam Village Canaan Parish Canterbury Gardens Capitol Plaza

Casa de Francisco Casa Familia Castle Apartments Cathedral Green Cedar Hill Charles Street Place Chase Manor I Cheshire Hillside Village I Cheshire Hillside Village II

Chestnut Grove

Clifford House

Colony (The)

Country Place

Countryside II

Country Place II

Clocktower Mill

Cityscape Apartments

Cornerstone Residential

Cornfield Apartments

Countrywood at Enfield

Countrywood at Vernon

Crescent Building (The)

Beth-El Mutual Housing (aka Liberty Pointe)

Bridgeport Elderly (fka 2400 North Avenue) Brookside Village Apartments

Carmen Romano (fka Parnell Place)

								Ethnic Type				
	Address	Municipality	Housing Type	Units	Non-Minority	African American	Asian	Hispanic or Latino	American Indian ¹	Other	Unknown ²	Total
	213-217 Buckingham Street	Hartford	Family	24								
	Route 85 and Old Amston Road	Colchester	Elderly	32	2	0	0	1	2	0	0	5
	59 & 65 Arch Street	New Britain	SH*	21								
	665 Artic Street	Bridgeport	SH*	20	5	12	0	25	0	0	0	42
	255 Pleasant Street	Windham	Family	30	0	0	0	0	0	0	0	0
	35 Chestnut Street	Norwich	Family	58	48	47	1	30	17	0	0	143
	480 Main Street	Windham	Family	48	0	0	0	0	0	0	32	32
	658-668 Atlantic Street	Stamford	SH*	27	23	17	0	4	0	0	0	44
	525 Palisade Avenue	Bridgeport	Elderly	186	13	14	0	33	0	0	0	60
_	101 Main Street	Stamford	Elderly	105	16	15	0	11	3	0	0	45
	300 Brandagee Avenue	Groton	Elderly	105	22	4	0	9	1	0	0	36
	140 Fairfield Avenue	Bridgeport	Elderly	84	2	10	1	15	0	0	0	28
	135 Derby Avenue	New Haven	Elderly	144	2	12	1	7	1	0	0	23
	Oakland Road (Rte 30)	South Windsor	Elderly	102	19	4	1	6	0	0	0	30
	Buckland Road and Deming	South Windsor	Elderly	94	See 03008M							
	85 New Haven Avenue	Milford	SH*	5	5	4	0	1	0	0	0	10
	30-32 Merwin Street	Norwalk	Family	10	0	0	0	1	0	0	0	1
	55 Main Street	Enfield	Family	471	0	0	0	0	0	0	0	0
	850 Parker Street	Manchester	Elderly	100	7	2	0	0	0	0	0	9
	400 Commerce Drive	Canton	Elderly	98	22	1	0	0	0	0	0	23
	435 Bradley Avenue	Meriden	Family	74	14	3	0	11	2	0	0	30
	50-62 Nutmeg Street	Meriden	Family	42	11	3	0	10	2	0	0	26
	25 Vermont Drive	Willimantic	SH*	30	45	7	0	32	0	0	0	84
	2400 North Avenue	Bridgeport	Elderly	85	28	27	0	17	2	0	0	74
	111 Brookside Lane	Pawcatuck	Elderly	160	36	2	0	2	1	0	0	41
	67 West Main Street	New Britain	Elderly	65	28	5	0	43	3	0	0	79
	75 North Street	New Britain	Elderly	110	9	0	0	25	0	0	0	34
	1782 Meriden Road	Waterbury	Family	46	37	5	1	17	8	0	0	68
	30-32 Merwin Street	Norwalk	Family	60								
	545 Sherman Parkway	New Haven	SH*	34								
	290 Main Street	Ansonia	Elderly	20	0	0	0	0	0	0	0	0
	67 Sackett Point Road	North Haven	Elderly	103	41	0	1	1	0	0	0	43
	168 Hungerford Street	Hartford	SH*	50	10	17	0	36	0	0	0	63
	Sylvan Avenue / Stevens Avenue	New Haven	Family	30	0	0	0	1	0	0	0	1
	100 Norton Park Road	Plainville	Family	46	22	36	0	51	19	0	0	128
	809 Asylum Avenue	Hartford	SH*	28	1	13	9	13	0	0	0	36
	1465 State Street	New Haven	SH*	25	0	0	0	0	0	0	109	109
	122 Charles Street	Meriden	Family	80	2	1	0	2	2	0	0	7
-	65 Norman Road	Norwich	Elderly	50	31	3	3	2	0	0	0	39
	175 East Mitchell Avenue	Cheshire	Elderly	50	44	1	0	2	0	0	22	69
	175 East Mitchell Avenue	Cheshire	Elderly	50	See 73003M							
_		1						-			-	

New Milford

Hartford

Bridgeport

Manchester

New Haven

Stamford

Ellington

Colchester

Colchester

Wolcott

Enfield

Vernon

Bridgeport

200 Chestnut Grove

Scattered Sites

63 Elm Street

1 Birch Circle

12 Wolf Hill Road

One Gatewood Drive

631 Talcottville Road

431 Washington Avenue

1450 Main Street

41 Ludlow Street

127-129 Pendelton Street

60 Pinney Street (Route 286)

Norwich Avenue & Chestnut Hill Road

Elderly

Family

Elderly

Family

SH*

SH*

Family

Family

Family

Elderly

Family

Family

SH*

40

74

101

185

29

4

216

112

82

54

208

148

8

0

5

0

26

5

16

7

See 91007M

54

0

0

0

0

6

0

19

5

0

2

1

0

0

0

0

0

0

0

0

1

0

0

0

0

38 Wait List maintained by Bridgeport Housing Authority and Shelter Plus Care

0

0

6

0

3

2

1

1

1

0

0

0

0

0

0

0

0

0

0

0

0

0

0

0

0

0

0

0

0

0

0

0

0

0

0

0

0

0

0

0

0

0

0

0

8

0

17

0

48

12

18

10

56

0

							I	Ethnic Type				
Development Name	Address	Municipality	Housing Type	Units	Non-Minority	African American	Asian	Hispanic or Latino	American Indian ¹	Other	Unknown ²	Total
Crestwood Co-operative	300 Ely Avenue	Norwalk	Family	19								
Crossroads of Enfield	91 Daro Drive	Enfield	Family	90	73	11	1	4	5	0	0	94
CUHO-Grand Avenue	399-403 Grand Avenue	New Haven	Family	5	0	12	0	13	0	0	0	25
CUHO-Phoenix	99-103 Chapel Street	New Haven	Family	25	0	13	0	14	0	0	0	27
Danbury Commons	51 Main Street	Danbury	Elderly	188	46	19	0	57	0	0	0	122
Danbury Tower	40 William Street	Danbury	Elderly	81	18	4	3	4	3	0	0	32
Deer Meadow	1 Deer Meadow Drive	Bloomfield	Family	48	0	0	0	0	0	0	6	6
Deerfield Village	10 King Arthur Drive	East Lyme	Family	100	20	3	1	3	0	0	0	27
Dillon Place	100E Hendricxsen Avenue	Hartford	Family	65	0	3	0	13	0	0	0	16
Don B. Oquendo Co-Operative	11 Erwin Place	New Britain	Family	6	-	-	-		-		-	
Dye House	190 Pine Street	Manchester	Family	57	12	16	2	12	0	0	0	42
Eastgate II	36-3 Maybury Circle	Waterbury	Elderly	44	0	0	0	0	0	0	22	22
Easton Place	32-E Jaidee Drive	East Hartford	Family	50	0	2	0	1	0	0	0	3
	112-120 Elizabeth Street	Norwich		29	0	2	0	0	0	0	0	2
Elizabeth Square			Family						0	0		
Ella Grasso	65 Ballou Street	Putnam Rocky Hill	Elderly	72	0	0	0	0			37	37
Elms Common	965 Elms Common Drive	Rocky Hill	Family	156	0	0	0	0	0	0	0	0
Eno Farms	1602 Hopmeadow Street	Simsbury	Family	50	0	0	0	0	0	0	29	29
Essex Place	1317 East Street	New Britain	Family	150	0	0	0	0	0	0	0	0
Exchange Place	44 Center Street	Waterbury	Elderly	150								
Executive Square House	100 Executive Square	Wethersfield	Elderly	240	25	1	0	13	0	0	0	39
Fair Street	80 Fair Street	Norwalk	Family	57	1	2	0	2	20	0	0	25
Fairfield Avenue	1062 Fairfield Avenue	Bridgeport	SH*	34	Wait List mair			-				
Fairgate Apartments	25 Fairfield Avenue	Stamford	Family	90	17	107	9	34	0	0	0	167
Fellowship Commons	992-1000 Whalley Avenue	New Haven	SH*	18	10	9	0	4	0	0	0	23
Ferry Street	368-386 Ferry Street	New Haven	SH*	24								
First Church Village	117 Wells Road	Wethersfield	Elderly	75	64	2	3	8	29	0	0	106
First Step / Sound Community Service	Scattered Sites	Groton/New London	SH*	13	36	14	0	1	12	0	0	63
Fitch Court	156 Bloomfield Avenue	Windsor	Elderly	40	0	0	0	0	0	0	0	0
Florence Mill	121 West Main Street	Rockville	Elderly	114	36	3	0	1	0	0	0	40
Florence Virtue	49 Charles Street	New Haven	Family	129	0	18	0	0	0	0	0	18
Franklin Apartments (fka Park City Apts.)	12 Garden Street	Bridgeport	SH*	48	9	20	0	12	0	0	0	41
Freshwater Pond	Thistle Lane, Bldg #4	Enfield	Family	75	66	37	1	36	12	0	0	152
Friendship House	28 Perry Street	Stamford	SH*	121	0	0	0	0	0	0	246	246
Frog Hollow Homes	144-146,178-184,191-192 Affleck Street	Hartford	Family	26								
Frost Homestead	16 Mortimer Street	Waterbury	Family	63	1	4	0	5	0	0	0	10
Full Circle (fka Carter Court)	Full Circle	Glastonbury	Family	20	7	8	1	6	0	0	0	22
Glen (The)	130 Willow Street	Winsted	Elderly	48	16	0	0	0	0	0	0	16
Glenbrook Manor	10 Glenbrook Road	Stamford	Elderly	44	34	23	1	9	0	0	0	67
Green Court / NEHEMIAH	25 Green Street	Middletown	Family	15								
Griswold Hills	10 Griswold Hills Drive	Newington	Family	128	0	0	0	0	0	0	39	39
Groton Pilots	Scattered Sites	Groton	SH*	6	0	0	0	0	0	0	0	0
Hamilton Park Apartments	281 Hamilton Avenue	Norwich	Elderly	120	90	29	2	20	5	0	0	146
Hanover Towers	76 Butler Street	Meriden	Elderly	100	1	0	0	0	0	0	0	1
Harbor Towers	60 Hanover Street	Meriden	Elderly	202	1	0	0	1	0	0	0	2
Harrison Apartments	651 State Street	Bridgeport	SH*	102	10	24	0	21	0	0	0	55
Hart Street Gardens	437-473 Arch Street	New Britain		20	0	3	0	7	0	0	0	10
Hartford East	886 Main Street	East Hartford	Elderly	120	10	4	0	7	0	0	0	21
Hedgewood Apartments	Sandy Lane	Norwich	Family	100	10	0	0	2	1	0	0	13
Herbert T. Clark	43 Canione Road	Glastonbury	Elderly	25		0	0	0	0	0	0	18
					18							
Heritage Commons	38 Boston Road	Middletown	Elderly	89	0	0	0	0	0	0	0	0
Heritage Glen Apartments	Route 6	Farmington	Family	68	31	2	0	3	0	0	0	36
Highwood Gardens	324 Goodrich Street	Hamden	Family	15	4	68	0	18	0	0	10	100
Hill Central Community Co-operative	259 1/2 Putnam Street	New Haven	Family	72	0	4	0	5	0	0	0	9
Hillcrest (fka Hillstead / Kelly Farm)	1-88 Pioneer Lane	South Windsor	Elderly	88	25	7	0	3	0	0	0	35

Development Name

Address

			1							
					I	Ethnic Type				
Municipality	Housing Type	Units	Non-Minority	African American	Asian	Hispanic or Latino	American Indian ¹	Other	Unknown ²	Total
Hartford	Family	24	0	3	0	2	0	0	0	5
Hartford	Family	58	79	45	25	35	0	0	0	184
New Haven	Family	13	1	10	0	4	0	0	0	15
Hartford	SH*	28								
Unionville	Elderly	51	6	0	0	0	0	0	0	6
Trumbull	Elderly	40	92	15	2	22	2	0	0	133
New London	Elderly	121	26	22	0	53	1	0	2	104
Bristol	Family	280	0	0	0	0	0	0	123	123
New Milford	SH*	40	0	0	0	0	0	0	121	121
Danbury	Elderly	98	59	15	4	57	0	2	0	137
Fairfield	SH*	8	7	11	0	9	0	0	0	27
Branford	Elderly	38	60	0	1	0	0	0	0	61
Waterbury	Elderly	125	26	14	3	44	0	0	0	87
Danbury	Elderly	117	20	7	0	8	1	0	0	36
New Haven	Family	58								
Willimantic	Family	110	4	2	0	9	0	0	0	15
Winsted	Elderly	44	72	4	2	2	0	0	0	80
Waterbury	Family	276	5	5	90	0	0	0	0	100
New Haven	SH*	5	6	6	0	2	0	0	0	14
New Haven	Family	27	0	11	0	3	0	0	0	14
Middletown	SH*	40	16	15	0	10	0	0	0	41
Ansonia	Family	30	0	0	0	0	0	0	55	55
Ansonia	Family	8	0	0	0	0	0	0	36	36
Stamford	Family	6	0	1	0	1	0	0	0	2
Stamford	Family	36	5	28	0	9	2	0	0	44
Middletown	Elderly	45	29	0	0	1	0	0	0	30
Hartford	Elderly	90	2	5	0	63	7	0	0	77
Ansonia	Family	17								
 1	1									

						American		Latino	Indian			
Historic Asylum Hill	926-930 Asylum Avenue	Hartford	Family	24	0	3	0	2	0	0	0	5
Hollander Building	410 Asylum Street	Hartford	Family	58	79	45	25	35	0	0	0	184
Howard Apartments	672-674 Howard Avenue	New Haven	Family	13	1	10	0	4	0	0	0	15
Hudson View Commons	519-533 & 541-543 Hudson Street	Hartford	SH*	28								
Hunter's Ridge	1-51 Hunters Ridge	Unionville	Elderly	51	6	0	0	0	0	0	0	6
Huntington Place	1235 Huntington Tpke.	Trumbull	Elderly	40	92	15	2	22	2	0	0	133
Huntington Towers	149 Huntington Street	New London	Elderly	121	26	22	0	53	1	0	2	104
Huntington Woods	200 Blakeslee Street	Bristol	Family	280	0	0	0	0	0	0	123	123
Indian Field Apartments	11-35 Fort Hill Road	New Milford	SH*	40	0	0	0	0	0	0	121	121
Ives Manor	198 Main Street	Danbury	Elderly	98	59	15	4	57	0	2	0	137
Jarvis Court	58 Jarvis Court	Fairfield	SH*	8	7	11	0	9	0	0	0	27
John B. Sliney House	21 Rice Terrace	Branford	Elderly	38	60	0	1	0	0	0	0	61
Josephine Towers	24 Union Street	Waterbury	Elderly	125	26	14	3	44	0	0	0	87
Kimberly Place	19 Main Street	Danbury	Elderly	117	20	7	0	8	1	0	0	36
King George	730 George Street	New Haven	Family	58								
Kingswood Apartments	Ash Street	Willimantic	Family	110	4	2	0	9	0	0	0	15
	79 Gay and 4-6 Fruit Street	Winsted	Elderly	44	72	4	2	2	0	0	0	80
	2 Farmcrest Drive	Waterbury	Family	276	5	5	90	0	0	0	0	100
Leeway / CIL Properties	Scattered Sites	New Haven	SH*	5	6	6	0	2	0	0	0	14
Legion Avenue Court	Legion Avenue	New Haven	Family	27	0	11	0	3	0	0	0	14
-	8 Liberty Street	Middletown	SH*	40	16	15	0	10	0	0	0	41
Liberty Park I	14 Liberty Street	Ansonia	Family	30	0	0	0	0	0	0	55	55
Liberty Park II	14 Liberty Street	Ansonia	Family	8	0	0	0	0	0	0	36	36
Linden Place	10-12 Linden Place	Stamford	Family	6	0	1	0	1	0	0	0	2
Ludlow Townhouses	73-3 Ludlow Street	Stamford	Family	36	5	28	0	9	2	0	0	44
Luther Ridge	628 Congdon Street West	Middletown	Elderly	45	29	0	0	1	0	0	0	30
M.D. Fox School	461 Washington Street	Hartford	Elderly	90	23	5	0	63	7	0	0	77
Macedonia Townhouses	505 Beaver Street	Ansonia		17	2	5	0	03	,	0	0	
	20-28 South Broad Street	Meriden	Family Elderly	32	6	1	0	2	1	0	0	10
	51 Grove Street	Stamford	Elderly	101	11	5	1	4	3	0	0	24
									-		-	
Maplewood School	434 Maplewood Avenue	Bridgeport	Family	32 75	11	83	2	143	19	0	0	258
	65 Constance Leigh Drive	Newington	Elderly		56	3	2	5	0	0	0	66
	2185-2209 & 2255-2259 Main Street	Hartford	SH*	30	8	41	0	18	0	0	0	67
	221-225 Migeon Street	Torrington	SH*	4	4	0	0	0	0	0	0	4
	52 Sheila Court	Bristol	Elderly	173	43	0	0	1	0	0	0	44
Middlesex Pilots	Scattered Sites	Middletown	SH*	21	26	29	0	9	0	0	0	64
Mill Pond	Depot Street	Broad Brook	Family	360	0	0	0	0	0	0	0	0
Mohican Senior Apartments	281 State Street	New London	Elderly	146	61	14	1	29	1	0	0	106
Naubuc Green	193 Welles Street	Glastonbury	Elderly	110	80	2	2	1	2	0	0	87
New Algiers	86 West Main Street	Stamford	Family	12	10	10	0	3	17	0	0	40
Ninth Square (Tax Exempt)	85 Orange Street	New Haven	Family	258	3	26	0	5	0	0	0	34
Ninth Square (Taxable)	85 Orange Street	New Haven	Family	77	See 86007P							
Normandy Heights	395 Brittany Farms Road	New Britain	Family	150	0	0	0	0	0	0	0	0
North End Gateway	1450 Main Street	Hartford	Family	57	0	62	0	48	6	0	0	116
Norwalk Elderly Apartments	1 Leonard Street	Norwalk	Elderly	52	3	5	0	10	1	0	0	19
Oak Knoll	554 Connecticut Avenue, #101	Norwalk	Family	42								
Old Farms Crossing	Sandscreen Road	Avon	Family	45	15	2	0	0	0	0	0	17
Orchard Ridge	Webster Street	Berlin	Elderly	120	15	2	0	3	0	0	0	20
Parish Court	175 Warde Terrace	Fairfield	Elderly	100	172	12	2	16	4	0	0	206
Park Ridge I	10 Hard Street	New Haven	Elderly	72	17	33	1	2	0	0	0	53
Park Ridge Towers II	25 Hard Street	New Haven	Elderly	28	See 77037M							
Park Ridge Towers II - ITA	40 Austin Street	New Haven	Elderly	60	See 77037M							0
Faik Ridge Towers II - TTA	40 Austin Street											
Park Square West	75 Summer Street	Stamford	Family	143	8	23	2	9	2	0	0	44

						Tabl Ethnic Composition of Waiting I
E	Ethnic Type					
Asian	Hispanic or Latino	American Indian ¹	Other	Unknown ²	Total	
1	141	8	0	0	244	
7	40	9	0	0	174	
0	4	0	0	0	20	
5	21	2	0	0	89	

								Ethnic Type				
Development Name	Address	Municipality	Housing Type	Units	Non-Minority	African American	Asian	Hispanic or Latino	American Indian ¹	Other	Unknown ²	Total
Plaza on the Green	2 North Main Street	Waterbury	Elderly	157	49	45	1	141	8	0	0	244
Poquonnock Village	1039 Poquonnock Road	Groton	Elderly	114	85	33	7	40	9	0	0	174
Presidential Gardens	573 Dixwell Avenue	New Haven	Family	63	1	15	0	4	0	0	0	20
Putnam Park	751-757 Park Street	Hartford	Family	18								
Quarry Knoll II	Quarry Knoll Drive	Greenwich	Elderly	40	57	4	5	21	2	0	0	89
Quebec Square	31 Tiffany Street	Brooklyn	Family	57	118	22	4	21	8	0	0	173
Quinnipiac Terrace - Phase 3 ³	Bailey, Peck and Front Street	New Haven	Family	33	64	636	3	453	46	0	0	1,202
Redstone Gardens	Surrey Drive	Bristol	Family	132	10	0	0	6	0	0	0	16
Reliance House at Avery	15 Avery Street	Norwich	SH*	4	118	71	0	11	19	0	0	219
Renaissance Hill	Vernon Street	New Haven	Family	43	0	6	0	2	0	0	0	8
Renaissance Plaza	210 Washington Avenue	Bridgeport	Family	81	3	16	0	12	10	0	0	41
Retreat, The	90 Retreat Avenue	Hartford	Elderly	100	0	0	0	0	0	0	0	0
Rippowam Manor	11 North Street	Stamford	Elderly	82	27	5	12	13	0	0	0	57
River Commons	15 School Street	Norwalk	Family	34	1	19	0	1	0	0	0	21
River Ridge	2364 State Street	Hamden	Family	62	7	4	1	1	0	0	0	13
River Run	50 Grand Avenue	New Haven	Elderly	140	54	38	2	71	3	0	0	168
Robert Giaimo House	14 Rice Terrace	Branford	Elderly	44	35	2	1	3	0	0	0	41
Robeson Elderly Housing	85 Rosette Street	New Haven	Elderly	22	0	3	0	1	0	0	0	41
Rolling Ridge Apartments	Ridge Court East	West Haven		180	0	0	0	0	0	0	0	0
Sage Pond	1725 Wilbur Cross Parkway	Berlin	Family Elderly	84	10	2	0	2	46	0	0	60
Sage Pond Samuels Court	3 Scuppo Road	Danbury	SH*	28	71	40	1	35	46	0	0	147
Saranor Apartments	169 Platt Street	Milford		120	0	40	0	0	0	0	98	98
			Elderly	120	46	0	2	0	8	0	98	98
Saye Brooke Village West School I	55 Sheffield Street 50 Bassett Street	Old Saybrook	Elderly			0			-	0		
		New Britain	Elderly	127	3		0	2	0		0	5
School II	161 South Main Street	New Britain	Elderly	99	7	1	0	0	0	0	0	8
Shepherd Park	170 Sisson Avenue	Hartford	Elderly	373	43	73	14	224	0	0	0	354
Shippan Place	521 Shippan Avenue	Stamford	Elderly	148	131	32	12	32	15	0	0	222
Sigourney Square	280-282 Sigourney Street	Hartford	Elderly	42	0	2	0	5	0	0	0	7
Silver Pond Apartments	656 Center Street	Wallingford	Elderly	160	9	0	0	0	2	0	0	11
Sleeping Giant Apartments	1238 Hartford Turnpike	Vernon	Family	106	6	1	0	1	1	0	0	9
Smithfield Gardens	26-28 Smith Street	Seymour	Elderly	56	15	0	0	1	0	0	0	16
Soromundi Commons	135 Broad Street	Hartford	SH*	48	6	42	0	14	0	0	0	62
South Green	65 Church Street	Middletown	Elderly	125	58	24	2	3	3	0	0	90
Southford Park	1-31 National Avenue	Waterbury	Family	212	4	4	0	13	0	0	0	21
Southwood Square I	14 Southwood Drive	Stamford	Family	149	9	100	1	63	34	0	20	227
Southwood Square - Phase 2	14 Southwood Drive	Stamford	Family	110	See 98020M							
Southwood Square - Phase 3	14 Southwood Drive	Stamford	Family	56	See 98020M							
Springville Mill	155 West Main Street	Vernon	Family	175	0	0	0	0	0	0	0	0
St. Mary Home	291 Steele Road	West Hartford	Elderly	100	10	1	0	0	0	0	0	11
St. Mary`s Elderly	1451 Main Street	East Hartford	Elderly	56	11	4	0	1	0	0	0	16
St. Mary's Residence	41 Beaver Street	New Britain	Family	51								
St. Maurice	358 Glenbrook Road	Stamford	Elderly	30	3	1	0	1	0	0	0	5
St. Paul`s Co-op	28 Martin Luther King Drive	Norwalk	Family	86	0	0	0	0	0	0	32	32
St. Stephen's Townhouse	13 A-G Rogers Street	Branford	Family	7	3	4	0	0	0	0	0	7
Stamford Green	482 West Main Street	Stamford	Elderly	91	0	5	0	2	2	0	0	9
Station Place	Whitford Court - P.O. Box 655	North Canaan	Family	37	19	2	0	1	0	0	0	22
Sterling Market Lofts	1042-1060 Broad Street	Bridgeport	Family	61	18	20	2	5	0	0	0	45
Stonebridge Apartments	Deming Road	Berlin	Elderly	110	37	7	2	4	0	0	0	50
Stonebridge II Apartments	Deming Road	Berlin	Elderly	84	See 04018M							
Summer Brook Apartments	Darling Street	Southington	Family	180	0	0	0	0	0	0	98	98
Summitwoods	3 Summitwoods	Norwich	Family	120	0	0	0	0	0	0	0	0
Summitwoods II	15 Mopsic Court	Norwich	Family	22	3	2	0	4	2	0	0	11
Summwoods in											++	
Sunrise Terrace	32-38 Old Ridgebury Road	Danbury	SH*	8	17	2	0	0	0	0	0	19

								Ethnic Type				
Development Name	Address	Municipality	Housing Type	Units	Non-Minority	African American	Asian	Hispanic or Latino	American Indian ¹	Other	Unknown ²	Total
Taftville	91 South 2nd Avenue	Norwich	Family	17	0	1	0	1	0	0	0	2
Temple Street	#21 & #29 Temple Street	Hartford	Family	120	0	0	0	0	0	0	0	0
Theresa A. Rook	501 Rook Road	Cromwell	Elderly	64	5	0	0	0	0	0	23	28
Thomas Merton Homes	65 Madison Avenue & 152-168 Catherine Street	Bridgeport	SH*	22	Wait List main	tained by Br	idgeport Ho	using Authorit	ty			
Torrant House	118 Broad Street	Plainville	Family	44	39	6	1	15	2	0	0	63
Torringford West	356 Torringford West Street	Torrington	Elderly	79	47	0	0	0	0	0	0	47
Tower II	1491 Central Avenue	Bridgeport	Elderly	137	2	5	0	20	0	0	0	27
Treadwell Commons	374 Treadwell Street	Hamden	SH*	10	0	0	0	0	0	0	22	22
Truman Park	71 Truman Street	Bridgeport	Elderly	30	32	12	0	4	0	0	0	48
Trumbull Centre	100 Trumbull Street	Hartford	Family	100	0	0	0	0	0	0	0	0
Union Street Co-op.	Jennifer's Way	Manchester	Family	25	5	13	0	6	0	0	0	24
Unity Heights	440 Lyon Terrace	Bridgeport	Family	50	0	1	0	2	0	0	0	3
Valley Park Apartments	412-416 South Main Street	Torrington	SH*	13	7	1	0	0	0	0	0	8
Velvet Mill	185 Pine Street	Manchester	Family	210	0	0	0	0	0	0	0	0
Village Apartments	6 Evansville Avenue	Meriden	Family	22	15	9	0	7	0	0	0	31
Village at Hales Court	1-40 Hales Court	Westport	Family	78	217	36	3	50	18	0	0	324
Village at Killingly	600 Lindenwood Drive	Dayville	Family	116	82	9	0	4	5	0	0	100
Village at Yorkshire	565 Middle Road	Farmington	Elderly	91	27	0	0	2	0	0	0	29
Village Court	70 Mechanic Street	Norwich	Elderly	75	28	3	0	1	1	0	0	33
Watertown Crossings	100 Fulkerson Drive	Waterbury	Family	108	0	0	0	0	0	0	0	0
Watson Farm	Deming Road	South Windsor	Elderly	72	13	4	1	3	0	0	0	21
Wauregan Hotel	25 Broadway	Norwich	Family	70	10	5	0	3	4	0	0	22
Webster St. Mutual Housing	63-75 Webster Street	Hartford	Family	30	1	5	0	8	0	0	0	14
Weguonnoc Village	24 North Fifth Avenue	Taftville	Elderly	97	3	0	0	1	0	0	0	4
West Hartford Fellowship	36-54 Starkel Hill Road	West Hartford	Elderly	70	14	3	1	1	0	0	0	19
Westar Apartments	94 West Street	Vernon	Family	65	0	0	0	0	0	0	0	0
Westport Rotary Centennial House	10 West End Avenue	Westport	SH*	6	0	0	0	0	0	0	9	9
Westwood (fka 58 Progress Dr. or Vidal Court)	58 Progress Drive	Stamford	Family	95	0	0	0	0	0	0	0	0
Westwood Village	170 Shelton Avenue	New Haven	Family	48	0	11	0	0	0	0	0	11
Westwoods Apartments	312-314 Scott Swamp Road	Farmington	Family	34	3	0	0	0	0	0	0	3
Whalley Terrace Supportive Housing	560 Whalley Avenue	New Haven	SH*	22	0	0	0	0	0	0	21	21
Whispering Pines Phase II	100 Whispering Pines	Avon	Elderly	53	4	0	0	0	0	0	0	4
William H. Warner	15-23 Lucy Street	Woodbridge	Elderly	30	0	0	0	0	0	0	36	36
Willow Arms	446 Main Street	East Hartford	Elderly	96	3	2	0	14	0	0	0	19
Willowcrest Apartments	Stoneycrest Drive	Middletown	Family	151	0	1	0	0	1	0	0	2
Winthrop Drive Co-Op	1-6 Winthrop Drive	Farmington	Family	12	0	0	0	0	0	0	0	0
Wintonbury II	3-9 Bestor Lane	Bloomfield	Elderly	84	7	36	1	3	4	0	0	51
Womens Center / CIL Properties	Scattered Sites	New London / Norwich	SH*	4	40	18	0	13	11	0	0	82
Woodland Hills Apartments	330 Highland Avenue	Torrington	Family	176	40	0	0	0	0	0	65	65
Woodraw Wilson	339 Hunting Hill Avenue	Middletown	Family	66	0	0	0	0	0	0	0	0
Woodside Village	8 Dorothy Drive	Bloomfield	Elderly	177	20	25	2	17	0	0	0	64
Woodview Apartments	88 Cobb Street	Oakville	Elderly	80	48	0	0	7	0	0	0	55
Woodward Cliffs	53-55 Woodward Avenue	Norwalk	Family	6	3	10	0	10	0	0	0	23
Wyllys Lisbon	26-28 Lisbon Street	Hartford	Family	35	0	5	0	2	0	0	0	23
Yale Street Commons	100 Yale Street	Bridgeport	Family	44	0 see 94010C	<u>ບ</u>	0	2	U	U	U	
		Pringepoir	anny	-44	300 340100							

20,490 4,272 2,856 264 2,811 483 2 1,313 12,001

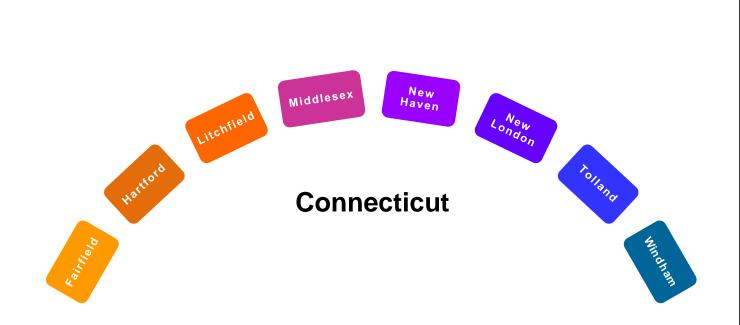
¹ Or Alaska Native, Native Hawaiian, other Pacific Islander, or Other

² In most cases, the number of "unknown" are due to blind wait lists

³ Quinnipiac Terrace maintains one wait list for all three phases

Number of developments reported = 245 (Note: Three of these have Wait List maintained by third party.)
* = Supportive Housing

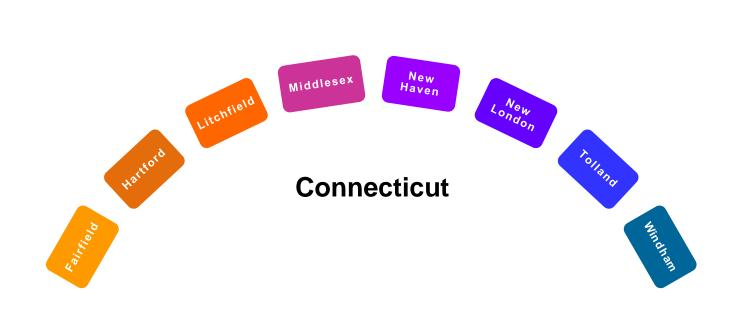
= did not report



Section Seven

Multifamily Portfolio Developments' Tenants Profile State Financed Housing Portfolio

Section 7 provides data on CHFA's state financed housing portfolio. Broken down into three sections data provided during this reporting period include the number of tenants entering residence (Table 7a), tenants in residence (Table 7b), and the number of persons on the waiting list for each development (Table 7c)



State Financed Housing

Table 7a Persons Entering Residence

Section 7a provides data on the number of tenants entering residence (by development) in the Authority's state financed housing portfolio.

						In	come as	Percent	t of Area	Median In	come				Ethnic Ty	ре			
Development Name	Address	Municipality	County	Program	Units	<25%	25% - 50%	51% - 80%	81% - 100%	>100%	Total	Non- Minority	African American	Hispanic or Latino	Native American	Asian	Other	Unknown	Total
J.J. O'Donnell Apartments	63 Woodlawn Avenue	Ansonia	New Haven	SH Elderly	40														
Pompey Hollow	49 Tremko Lane	Ashford	Windham	SH Elderly	32	0	4	0	0	0	4	4	0	0	0	0	0	0	4
Marjorie Moore Village	250 Kensington Road	Berlin	Hartford	SH Elderly Section 8	40	3	3	0	0	0	6	6	0	0	0	0	0	0	6
Percival Heights	31 Colonial Drive	Berlin	Hartford	SH Elderly	30	0	0	0	0	0	0	0	0	0	0	0	0	0	0
Bethel Congregate / Augustana/BC	101 Simeon Rd.	Bethel	Fairfield	SH Congregate	44														
Reynold's Ridge	42-82 Reynold's Ridge	Bethel	Fairfield	SH Elderly	40	2	2	0	0	0	4	3	0	1	0	0	0	0	4
Reynold's Ridge	1-41 Reynold's Ridge	Bethel	Fairfield	SH Elderly Section 8	40	3	1	0	0	0	4	4	0	0	0	0	0	0	4
Ivy Street Apartments	146-190 North Ivy Street	Branford	New Haven	SH Affordable Housing	29	0	1	0	0	0	1	0	0	0	0	0	1	0	1
Parkside Village I	115 South Montowese Stree	et Branford	New Haven	SH Elderly	50	7	2	0	0	0	9	9	0	0	0	0	0	0	9
Parkside Village II	3 Block Island Road	Branford	New Haven	SH Elderly	40	2	1	0	0	0	3	3	0	0	0	0	0	0	3
Helms Housing	66 Hope Street	Bridgeport	Fairfield	SH Affordable Housing	12	0	2	0	0	0	2	0	2	0	0	0	0	0	2
D.J. Komanetsky	81 Grove Avenue	Bristol	Hartford	SH Congregate	44	10	5	0	0	0	15	14	0	0	0	0	1	0	15
Dutton Heights	22 Norris Drive	Bristol	Hartford	SH Moderate Rental	84	6	8	1	0	0	15	13	2	0	0	0	0	0	15
Mt. Laurel Manor	81 Field Street	Bristol	Hartford	SH Elderly Section 8	40	5	0	0	0	0	5	5	0	0	0	0	0	0	5
Zbikowski Park	10 Salladin Road	Bristol	Hartford	SH Moderate Rental	90	6	14	1	0	0	21	20	1	0	0	0	0	0	21
Zbikowski Park Section8	29 Rollison Road	Bristol	Hartford	SH Mod Rental Sec 8 Rehab	32	0	0	0	0	0	0	0	0	0	0	0	0	0	0
Brooks Quarry	3 Brooks Quarry Road	Brookfield	Fairfield	SH Elderly	35	1	0	0	0	0	1	1	0	0	0	0	0	0	1
Tiffany Place	31 Tiffany Street	Brooklyn	Windham	SH Affordable Housing	27	0	0	0	0	0	0	0	0	0	0	0	0	0	0
TWENTY ONE	21 Dowd Avenue	Canton	Hartford	SH Elderly Section 8	40	0	0	0	0	0	0	0	0	0	0	0	0	0	0
Beachport	50 Rumberg Road	Cheshire	New Haven	SH Elderly Section 8	40	2	2	0	0	0	4	4	0	0	0	0	0	0	4
Glenhaven	159 Glenwood Road	Clinton	Middlesex	SH Elderly	30	3	2	1	0	0		5	1	0	0	0	0	0	
	300 Lebanon Road	Colchester	New London	SH Elderly	16	0	2	0	0	0	6	0	0	0	0	0	0	0	6
Dublin Village Annex				,			0	0	0		-				0				
Dublin Village	300 Lebanon Road	Colchester	New London	SH Elderly	24	1				0	1	1	0	0		0	0	0	1
Ponemah Village	283 Westchester Road	Colchester	New London	SH Elderly	30	1	0	0	0	0	1	1	0	0	0	0	0	0	1
Kugeman Village	18 Kugeman Village	Cornwall	Litchfield	SH Moderate Rental	18	0	1	0	0	0	1	1	0	0	0	0	0	0	1
Orchard Hill Estates I	1630 Main Street	Coventry	Tolland	SH Elderly Section 8	40	4	0	0	0	0	4	4	0	0	0	0	0	0	4
Orchard Hill Estates II	1630 Main Street	Coventry	Tolland	SH Elderly	40	4	4	0	0	0	8	8	0	0	0	0	0	0	8
The Godfrey	317 Main Street	Danbury	Fairfield	SH MRD Section 8	9	1	0	0	0	0	1	1	0	0	0	0	0	0	1
Coal Pit Hill	86 Coalpit Hill Rd	Danbury	Fairfield	SH Moderate Rental	114	1	1	0	0	0	2	0	2	0	0	0	0	0	2
Crosby Manor	84 West Wooster Stret	Danbury	Fairfield	SH Elderly	50	2	0	0	0	0	2	1	1	0	0	0	0	0	2
Fairfield Ridge	1-60 Fairfield Ridge Rd	Danbury	Fairfield	SH Moderate Rental	49	0	0	0	0	0	0	0	0	0	0	0	0	0	0
Fairfield Ridge Rehab	80-87 Fairfield Ridge Rd	Danbury	Fairfield	SH Mod Rental Sec 8 Rehab	25	0	0	1	0	0	1	1	0	0	0	0	0	0	1
Glen Apartments	25 Memorial Drive	Danbury	Fairfield	SH Elderly	50	3	1	0	0	0	4	2	1	0	0	0	1	0	4
Glen Apartments	67 Rocky Glen Road	Danbury	Fairfield	SH Elderly	50	2	0	0	0	0	2	2	0	0	0	0	0	0	2
Mill Ridge	1-137 Mill Ridge Road	Danbury	Fairfield	SH Moderate Rental	115	3	2	0	0	0	5	2	3	0	0	0	0	0	5
Mill Ridge Ext	1-16 Mill Ridge Drive	Danbury	Fairfield	SH Moderate Rental	12	0	0	0	0	0	0	0	0	0	0	0	0	0	0
Mill Ridge / Fairfield Ridge	18 - 20 Mill Ridge Drive	Danbury	Fairfield	SH MRD Section 8	30	1	0	0	0	0	1	1	0	0	0	0	0	0	1
Allen O'Neill	1-31Allen-O'Neill Drive	Darien	Fairfield	SH Moderate Rental	41	0	0	0	0	0	0	0	0	0	0	0	0	0	0
Allen O'Neill	1-31Allen-O'Neill Drive	Darien	Fairfield	SH Moderate Rental	12	0	0	0	0	0	0	0	0	0	0	0	0	0	0
Old Town Hall	719 Boston Post Road	Darien	Fairfield	SH Elderly	30	0	2	0	0	0	2	2	0	0	0	0	0	0	2
Kirtland Commons	60 Main Street	Deep River	Middlesex	SH Elderly	26	0	0	0	0	0	0	0	0	0	0	0	0	0	0
Cicia Manor	2-26 Anson Street	Derby	New Haven	SH Elderly	40	2	5	1	0	0	8	8	0	0	0	0	0	0	8
Lakeview Apartments	1-30 Guardino Terrace	Derby	New Haven	SH Elderly	30	1	1	0	0	0	2	2	0	0	0	0	0	0	2
Stygar Terrace	1-35 Stygar Terrace	Derby	New Haven	SH Elderly	36	4	6	0	0	0	10	8	0	2	0	0	0	0	10
Bellwood Court	1 - 31 West Drive	East Hampton	Middlesex	SH Elderly	30	1	0	0	0	0	1	1	0	0	0	0	0	0	1
Chatham Acres	2 - 8 West Drive	East Hampton	Middlesex	SH Elderly	40	0	4	0	0	0	4	4	0	0	0	0	0	0	4
King Court	5-81 King Court Drive	East Hartford	Hartford	SH Moderate Rental	80	0	5	0	0	0	5	0	1	3	0	0	0	1	5
Veteran Terrace	2 Columbus Circle	East Hartford	Hartford	SH Mod Rental Sec 8 Rehab	102	11	1	0	0	0	12	2	2	8	0	0	0	0	12
Veteran Terrace Ext	2-70 Columbus Street	East Hartford	Hartford	SH Mod Rental Sec 8 Rehab	48	5	0	0	0	0	5	1	1	2	0	0	1	0	5
Faylor Apartments	130 Boston Post Road	East Lyme	New London	SH Moderate Rental Developer	36	0	2	4	0	0	6	5	0	0	0	1	0	0	6
Park Hill	76 Park Hill	East Windsor	Hartford	SH Elderly	30	4	- 1	0	0	0	5	5	0	0	0	0	0	0	5
Park Hill Ext	7 Park Hill Street	East Windsor	Hartford	SH Elderly	24	3	1	0	0	0	4	4	0	0	0	0	0	0	4
Park Hill Ext	1 Park Hill Street	East Windsor	Hartford	SH Elderly	30	1	1	0	0	0	4	2	0	0	0	0	0	0	2
Snipsic Village I	20 Main Street	Ellington	Tolland	SH Elderly	30	4	3	0	0	0	2	7	0	0	0	0	0	0	7
Snipsic Village I	20 Main Street	Ellington	Tolland	SH Elderly	12	4	0	0	0	0	0	0	0	0	0	0	0	0	0
						U	U	U	U	U	U	U	U	U	U	U	U	U	U
Pine Grove Manor, Inc.	15 Grove Street	Enfield	Hartford	SH limited Equity	8														
Pleasant St Co-op	38-60 Pleasant Street	Enfield	Hartford	SH limited Equity	12	-	1.5						-						
Green Valley Village	18-102 Green Valley Drive	Enfield	Hartford	SH Moderate Rental	84	5	13	0	0	0	18	11	3	2	0	2	0	0	18

						Inc	come as	Percen	t of Area	Median I	ncome				Ethnic Typ	be			
Development Name	Address	Municipality	County	Program	Units	<25%	25% - 50%	51% - 80%	81% - 100%	>100%	Total	Non- Minority	African American	Hispanic or Latino	Native American	Asian	Other	Unknown	Total
Laurel Park	300-321 Pearl Street	Enfield	Hartford	SH Moderate Rental	90	8	4	0	0	0	12	8	1	2	0	1	0	0	12
Enfield Manor	17 Enfield Terrace	Enfield	Hartford	SH Elderly	50	2	1	0	0	0	3	3	0	0	0	0	0	0	3
Enfield Man Ext	17 Enfield Terrace	Enfield	Hartford	SH Elderly	30	4	4	0	0	0	8	8	0	0	0	0	0	0	8
Windsor Court	1 - 40 Windsor Street	Enfield	Hartford	SH Elderly	20	1	0	0	0	0	1	1	0	0	0	0	0	0	1
Windsor Court Ext	1 - 40 Windsor Street	Enfield	Hartford	SH Elderly	20	0	1	0	0	0	1	1	0	0	0	0	0	0	1
Woodside Park	1-40 Post Road	Enfield	Hartford	SH Elderly	40	4	2	0	0	0	6	6	0	0	0	0	0	0	6
Ella Grasso Manor	25 Central Street	Enfield	Hartford	SH Elderly	40	1	3	0	0	0	4	4	0	0	0	0	0	0	4
Mark Twain Living Center	110 South Road	Enfield	Hartford	SH Congregate	42	3	4	2	0	0	9	9	0	0	0	0	0	0	9
Mark Twain Congregate	110 South Road	Enfield	Hartford	SH Congregate	40	1	2	0	0	0	3	3	0	0	0	0	0	0	3
Essex Court	16 Main Street	Essex	Middlesex	SH Elderly	36	0	3	0	0	0	3	3	0	0	0	0	0	0	3
PineTree Apartments	15 Pine Tree Lane	Fairfield	Fairfield	SH Elderly	20	2	0	0	0	0	2	2	0	0	0	0	0	0	2
PineTree Apartments	15 Pine Tree Lane	Fairfield	Fairfield	SH Elderly	18	2	1	0	1	0	4	4	0	0	0	0	0	0	4
Trefoil Court	20 Trefoil Court	Fairfield	Fairfield	SH Elderly Section 8	30	2	2	0	0	0	4	4	0	0	0	0	0	0	4
Forest Court	1-37 Barry Lane	Farmington	Hartford	SH MRD Section 8	36	2	1	0	0	0	3	3	0	0	0	0	0	0	3
Maple Village	75 Maple Avenue Ext.	Farmington	Hartford	SH Elderly	40	0	0	0	0	0	0	0	0	0	0	0	0	0	0
Hale Farm	12 Stoneybrook Drive	Glastonbury	Hartford	SH Affordable Housing	-40	0	0	0	0	0	0	0	0	0	0	0	0	0	0
Village Green	10 Knox Lane	Glastonbury	Hartford	SH Elderly	50	4	1	0	0	0	5	5	0	0	0	0	0	0	5
							4		0	0			0	0	0	0	0	0	
Center Village Knox Lane Annex	75E New London Turnpike	Glastonbury	Hartford	SH Elderly SH Elderly	50 40	6	4	0	0	0	10	10	1	0	0	0	0	0	10
	10 Knox Lane	Glastonbury		,		· ·		1		-	4	-		0	-	-	-	-	
Herbert Clark House	43 Canine Road	Glastonbury	Hartford	SH Congregate	45	1	4		0	0	6	6	0		0	0	0	0	6
Cobbs Mill Crossing Cooperative	15 Cobbs Mill Lane	Glastonbury	Hartford	SH Limited Equity	32	0	1	0	0	0	1	1	0	0	0	0	0	0	1
Adams Garden Apartments	4-96 Bertolf Road	Greenwich	Fairfield	SH Moderate Rental	80	3	6	0	0	0	9	2	4	3	0	0	0	0	9
Armstrong Court	1-5 Armstrong Court	Greenwich	Fairfield	SH Moderate Rental	144	0	9	0	0	0	9	1	0	6	0	2	0	0	9
Town Hall Annex	27 Havemeyer Place	Greenwich	Fairfield	SH Mod Rental Sec 8 Rehab	28	2	1	0	0	0	3	2	0	1	0	0	0	0	3
Manor at Byram I	70 West Putnam Street	Greenwich	Fairfield	SH Moderate Rental	21	0	1	1	0	0	2	0	1	0	0	1	0	0	2
McKenney Terrace II	73-77 Vinci Drive	Greenwich	Fairfield	SH Elderly	51	0	4	1	0	0	5	2	2	1	0	0	0	0	5
Hill House	10 Riverside Avenue	Greenwich	Fairfield	SH Congregate	38	2	3	0	0	0	5	5	0	0	0	0	0	0	5
Ashland Manor	91 Ashland Street	Griswold	New London	SH Elderly	30	3	0	0	0	0	3	3	0	0	0	0	0	0	3
McCluggage Manor	230 Taylor Hill	Griswold	New London	SH Elderly	30	2	0	0	0	0	2	2	0	0	0	0	0	0	2
Mystic River Homes Congregate	205 Elm Street	Groton	New London	SH Congregate	51	0	6	2	0	0	8	8	0	0	0	0	0	0	8
Pequot Village I	11-65 Village Lane	Groton	New London	SH Elderly	65	4	3	0	0	0	7	5	1	0	0	0	1	0	7
Pequot Village II	66-78 Village Lane	Groton	New London	SH Elderly	40	3	3	1	0	0	7	5	1	0	0	0	1	0	7
Grasso Gardens I	1-115 Governors Circle	Groton	New London	SH Elderly	40	2	1	1	0	0	4	3	0	0	0	0	1	0	4
Grasso Gardens II	1-115 Governors Circle	Groton	New London	SH Elderly	30	2	0	0	0	0	2	1	0	1	0	0	0	0	2
Guilford Court	32 Guilford Court	Guilford	New Haven	SH Elderly	30	0	0	0	0	0	0	0	0	0	0	0	0	0	0
Guilford Court Ext	32 Guilford Court	Guilford	New Haven	SH Elderly	20	1	3	0	0	0	4	4	0	0	0	0	0	0	4
Boston Terrace	41 Boston Terrace	Guilford	New Haven	SH Elderly	40	3	1	0	0	0	4	4	0	0	0	0	0	0	4
Hamden Village	66 Clifford Street	Hamden	New Haven	SH Elderly	60	2	1	0	0	0	3	1	1	0	0	1	0	0	3
Hamden Village Ext	66 Clifford Street	Hamden	New Haven	SH Elderly	50	2	0	0	0	0	2	2	0	0	0	0	0	0	2
Centerville Village	51 Worth Street	Hamden	New Haven	SH Elderly	40	1	2	0	0	0	3		0	0	0	0	0	0	3
Mt. Carmel	33 Woodruff Street	Hamden	New Haven	SH Elderly	40	3	2	0	0	0	5	5	0	0	0	0	0	0	5
						4	3	_			-	5	0	0			-		
Mount Carmel	33 Woodruff Street	Hamden	New Haven	SH Congregate	30			0	0	0	7	/			0	0	0	0	7
Good Cents 1 & 2	249-251 Morse Street	Hamden	New Haven	SH Affordable Housing	4	0	1	0	0	0	1	0	1	0	0	0	0	0	1
95 Vine Street	95 Vine Street	Hartford	Hartford	SH MRD Section 8	31	6	0	0	0	0	6	0	3	3	0	0	0	0	6
Faith Manor	402 Albany Avenue	Hartford	Hartford	SH Elderly	40														
272 Cleveland Ave LLC(fka Cleve. Ave Coop.)	272 Cleveland Avenue	Hartford	Hartford	SH Moderate Rental	10														
Villa Coqui Cooperative	71-73 Chestnut Street	Hartford	Hartford	SH limited Equity	13														
Sheldon Common Cooperative	110 Martin Street	Hartford	Hartford	SH limited Equity	7														
Sheldon Common Cooperative	120-122 Martin Street	Hartford	Hartford	SH limited Equity	2														
Rehoboth Place Cooperative	39-49 Vine Street	Hartford	Hartford	SH limited Equity	15														
Bacon Congregate	43 Morris Street	Hartford	Hartford	SH Congregate	23	2	0	0	0	0	2	0	0	2	0	0	0	0	2
Ward / Affleck	88-90 Ward	Hartford	Hartford	SH Affordable Housing	14	4	2	0	0	0	6	0	0	5	0	0	1	0	6
Harrington Place Cooperative	146-160 Barbour Street	Hartford	Hartford	SH limited Equity	18	0	2	0	0	0	2	0	2	0	0	0	0	0	2
Casa Nueva Apartments	643 Broad Street	Hartford	Hartford	SH MRD Section 8	79	9	0	0	0	0	9	0	0	9	0	0	0	0	9
Casa Verde Sur	60 Wadsworth Street	Hartford	Hartford	SH MRD Section 8	39	1	0	0	0	0	1	0	0	1	0	0	0	0	1
Wolcott Place	82-84 Ward Street	Hartford	Hartford	SH MRD Section 8	18	4	2	0	0	0	6	1	0	5	0	0	0	0	6
Enfield - Magnolia	600 Lindenwood Drive	Hartford	Hartford	SH Moderate Rental Developer		0	0	0	0	0	0	0	0	0	0	0	0	0	0
					20														


						Ine	come as	Percent	t of Area	Median In	ncome				Ethnic Typ	be			
Development Name	Address	Municipality	County	Program	Units	<25%	25% - 50%	51% - 80%	81% - 100%	>100%	Total	Non- Minority	African American	Hispanic or Latino	Native American	Asian	Other	Unknown	Total
96 - 98 Martin Street	96-98 Martin Street	Hartford	Hartford	SH Moderate Rental	6	0	1	0	0	0	1	0	1	0	0	0	0	0	1
655 Garden St	655 Garden Street	Hartford	Hartford	SH Affordable Housing	4	1	0	0	0	0	1	0	0	1	0	0	0	0	1
42 Vernon Street	42 Vernon Street	Hartford	Hartford	SH Affordable Housing	9	0	0	0	0	0	0	0	0	0	0	0	0	0	0
Jackie Schaffer Apts	711 Garden Street	Hartford	Hartford	SH Affordable Housing	10	0	0	0	0	0	0	0	0	0	0	0	0	0	0
Park Terrace I	222-248 Park Terrace	Hartford	Hartford	SH Mutual Housing	41														
Summers Square Cooperative, Inc	152-160 Wooster Street	Hartford	Hartford	SH limited Equity	9	1	1	0	0	0	2	0	2	0	0	0	0	0	2
Rose Garden Cooperative	417-427 Garden Street	Hartford	Hartford	SH limited Equity	8	1	1	0	0	0	2	0	1	1	0	0	0	0	2
M.J. Caruso Gables	65 Eaton Street	Hartford	Hartford	SH Elderly	36	1	1	2	0	0	4	1	1	2	0	0	0	0	4
Bristol Apartments	865 Broad Street	Hartford	Hartford	SH Affordable Housing	15	7	1	1	0	0	9	0	4	5	0	0	0	0	9
Ed O'Neill House	107 Albany Avenue	Hartford	Hartford	SH Affordable Housing	27	0	1	0	0	0	1	0	0	1	0	0	0	0	1
Amistad Court Cooperative	165-171 Westland Street	Hartford	Hartford	SH limited Equity	14														
Townley Street (aka Historic Townley Street)	28-30 Townley Street	Hartford	Hartford	SH Moderate Rental	28	1	8	0	0	0	9	0	9	0	0	0	0	0	9
Horace Bushnell Apartments	4-6 Vine Street	Hartford	Hartford	SH Moderate Rental	89				-	-			-	-					-
Bowles Park	3 Berkely Drive	Hartford	Hartford	SH Moderate Rental	410	15	23	2	0	0	40	6	21	13	0	0	0	0	40
Westbrook Village	22 Mark Twain Drive	Hartford	Hartford	SH Moderate Rental	360	7	26	3	0	0	36	0	14	20	0	1	0	1	36
Stonecroft Village	1 Stonecroft Drive	Hebron	Hartford	SH Elderly	25	0	1	0	0	0	1	1	0	0	0	0	0	0	1
Maple Courts	620 Upper Maple Street	Killingly	Windham	SH Elderly	40	4	3	0	0	0	7	7	0	0	0	0	0	0	7
Maple Courts	620 Upper Maple Street	Killingly	Windham	SH Elderly	40	4	0	0	0	0	0	0	0	0	0	0	0	0	0
Birchwood Terrace	41 Birchwood Terrace	Killingly	Windham	SH Elderly	40	1	1	0	0	0	2	2	0	0	0	0	0	0	2
Maple Court II	620 Upper Maple Street	Killingly	Windham	SH Congregate	40	2	6	2	0	0	10	10	0	0	0	0	0	0	10
King's Corner Manor	31-60 Kings Highway		New London	SH Elderly	30	0	3	0	0	0	3	2	0	0	0	1	0	0	3
Wells Run	130 Doyle Road	Ledyard	Litchfield	SH Elderly	30	1	0	0	0	0	3 1	2	0	0	0	0	0	0	3
Tannery Brook Cooperative, Inc	21 Tannery Brook Road Ext		Litchfield	SH limited Equity	16	1	0	0	0	0		0	0	0	0			0	
						2					1			0		1	0		1
Bantam Falls	130 Doyle Road	Litchfield	Litchfield	SH Elderly	36	2	2	0	0	0	4	4	0	0	0	0	0	0	4
Common Thread Cooperative, Inc.	46 St. James Street	Manchester	Hartford	SH limited Equity	16	-							-	-	-			-	-
Spencer Village	26-50 Pascal Lane	Manchester	Hartford	SH Elderly	40	2	1	0	0	0	3	3	0	0	0	0	0	0	3
Spencer Village Ext.	26-50 Pascal Lane	Manchester	Hartford	SH Elderly	40	4	3	1	0	0	8	5	0	3	0	0	0	0	8
March Inc.	441 South Main Street	Manchester	Hartford	SH MRD Section 8	4	0	0	0	0	0	0	0	0	0	0	0	0	0	0
Westhill Gardens	10 Ada Lane	Manchester	Hartford	SH Congregate	37	4	3	0	0	0	7	7	0	0	0	0	0	0	7
Wright's Village	101-912 Wrights Way	Mansfield	Tolland	SH Elderly	30	1	5	0	0	0	6	6	0	0	0	0	0	0	6
Wright's Village	101-912 Wrights Way	Mansfield	Tolland	SH Elderly	10	0	2	0	0	0	2	1	0	1	0	0	0	0	2
Holinko Estates	1,2,3,4,5 Zygmont Drive	Mansfield	Tolland	SH Moderate Rental	35	0	6	0	0	0	6	0	1	0	0	0	5	0	6
Florence S. Lord	155 South Main Street	Marlborough	Hartford	SH Elderly	24	0	2	1	0	0	3	3	0	0	0	0	0	0	3
Yale Acres	3-79 Gilbert Road	Meriden	New Haven	SH Moderate Rental	162	10	17	0	0	0	27	9	2	16	0	0	0	0	27
Johnson Farms	10-285 Village Lane	Meriden	New Haven	SH Moderate Rental	52	0	9	0	0	0	9	1	0	7	0	1	0	0	9
New Horizons	11 Nutmeg Road	Middlebury	New Haven	SH Affordable Housing	5														
SugarLoaf Terrace	1 SugarLoaf Terrace	Middlefield	Middlesex	SH Elderly Section 8	30	0	0	0	0	0	0	0	0	0	0	0	0	0	0
Santagelo Circle	17-106 Santangelo Circle	Middletown	Middlesex	SH Moderate Rental	50	3	5	0	0	0	8	4	1	3	0	0	0	0	8
Sunset Ridge	400-438 Long Lane	Middletown	Middlesex	SH Moderate Rental	76	1	13	1	0	0	15	4	7	3	0	0	1	0	15
Rockwood Acres	5-91 Daderio Road	Middletown	Middlesex	SH Moderate Rental	72	0	6	1	0	0	7	0	5	2	0	0	0	0	7
Marino Manor	1361 Randolph Street	Middletown	Middlesex	SH Elderly	40	0	0	0	0	0	0	0	0	0	0	0	0	0	0
Luther Manor	624 Congdon Street	Middletown	Middlesex	SH Congregate	45	9	3	2	0	0	14	14	0	0	0	0	0	0	14
Rainbow Court St	38 Ferry Street	Middletown	Middlesex	SH Affordable Housing	4														
C. McKeen Village	101-111 Jepson Dr	Milford	New Haven	SH Elderly	25	0	2	0	0	0	2	2	0	0	0	0	0	0	2
C. McKeen Village	45-56 Jepson Drive	Milford	New Haven	SH Elderly	40	1	5	0	0	0	6	6	0	0	0	0	0	0	6
DeMaio Gardens	24-90 DeMaio Drive	Milford	New Haven	SH Elderly	30	1	2	1	0	0	4	4	0	0	0	0	0	0	4
Alberta Jagoe Commons	101-500 Alberta Jagoe Cour	rt Milford	New Haven	SH Elderly	40	0	2	1	0	0	3	3	0	0	0	0	0	0	3
Fairway Acres	358 Wheeler Road	Monroe	Fairfield	SH Elderly	30	1	1	0	0	0	2	2	0	0	0	0	0	0	2
Independence Village	41 Milefski Drive	Montville	New London	SH Elderly	40	3	1	2	0	0	6	6	0	0	0	0	0	0	6
Freedom Village	81 Liberty Road	Montville	New London	SH Elderly	40	2	0	0	0	0	2	2	0	0	0	0	0	0	2
Eldridge	109 East Street	Morris	Litchfield	SH Elderly	20														
Oak Terrace	53 Conrad Street	Naugatuck	New Haven	SH Elderly	50	3	1	0	0	0	4	4	0	0	0	0	0	0	4
Oak Terrace Ext	53 Conrad Street	Naugatuck	New Haven	SH Elderly	40	2	1	0	0	0	3	3	0	0	0	0	0	0	3
Oak Terrace Ext	53 Conrad Street	Naugatuck	New Haven	SH Elderly	24	1	2	0	0	0	3	3	0	0	0	0	0	0	3
Oak Terrace Ext	53 Conrad Street	Naugatuck	New Haven	SH Elderly	40	2	0	0	0	0	2	0	2	0	0	0	0	0	2
Oak Terrace Ext	53 Conrad Street	Naugatuck	New Haven	SH Elderly	40	2	0	0	0	0	3	3	0	0	0	0	0	0	2
Our IGITAUE EAL				SH Congregate		0	0	0	0	0	3 0	0	0	0	0	0	0	0	3
Robert E. Hutt Congregate	580 Millville Avenue	Naugatuck	New Haven		36														

						Inc	come as	Percent	of Area	Median Ir	ncome				Ethnic Typ	ре			
Development Name	Address	Municipality	County	Program	Units	<25%	25% - 50%	51% - 80%	81% - 100%	>100%	Total	Non- Minority	African American	Hispanic or Latino	Native American	Asian	Other	Unknown	Total
Corbin Heights	Scattered Sites	New Britain	Hartford	SH Moderate Rental	291	1	0	0	0	0	1	0	0	1	0	0	0	0	1
Pinnacle Hts Ext	Scattered Sites	New Britain	Hartford	SH Moderate Rental	100	0	0	0	0	0	0	0	0	0	0	0	0	0	0
Washington School	370 High Street	New Britain	Hartford	SH Moderate Rental Developer	50	1	2	8	2	1	14	6	6	1	0	1	0	0	14
S Main Street Co-op (Willow Brook Estates Condos)	472 So. Main Street	New Britain	Hartford	SH limited Equity	10	1	0	0	0	0	1	0	0	1	0	0	0	0	1
Beechwood Gardens	604 Whalley Avenue	New Haven	New Haven	SH Moderate Rental Developer	82	0	1	8	0	0	9	0	9	0	0	0	0	0	9
Kensington Square Phase II	1339 Chapel Street	New Haven	New Haven	SH MRD Section 8	96														
Ella B. Scantlebury	241 Dixwell Avenue	New Haven	New Haven	SH Congregate	20	2	0	0	0	0	2	1	1	0	0	0	0	0	2
Gordon / Riozzi Courts	1-46 Riozzi Ct	New London	New London	SH Elderly	80	5	9	0	0	0	14	4	4	6	0	0	0	0	14
Carver Building	202 Colman Street	New London	New London	SH Elderly	130	16	2	0	0	0	18	8	8	2	0	0	0	0	18
Londonberry Gardens	220 Third Avenue	New London	New London	SH Moderate Rental Developer	86	10	0	0	0	0	10	2	1	7	0	0	0	0	10
Kelleher Park	241 West Hill Road	Newington	Hartford	SH Elderly	40	8	3	0	0	0	11	9	1	0	0	1	0	0	11
Cedar Village	312-316 Cedar Street	Newington	Hartford	SH Elderly	40	1	3	0	0	0	4	4	0	0	0	0	0	0	4
New Meadow Village	1 Mill Street Ext.	Newington	Hartford	SH Elderly	26	3	0	0	0	0	3	3	0	0	0	0	0	0	3
Hillside Terrace	167-A Branford Rd	North Branford	New Haven	SH Elderly	30	3	1	0	0	0	4	4	0	0	0	0	0	0	4
Hillside Terrace Ext	167 Branford Road	North Branford	New Haven	SH Elderly	30	1	2	0	0	0	3	3	0	0	0	0	0	0	3
Wangum Village	132 Quinn Street	North Canaan	Litchfield	SH Elderly	40	1	3	0	0	0	4	4	0	0	0	0	0	0	4
Parkside Manor	191 Pool Road	North Haven	New Haven	SH Elderly	40	5	1	1	0	0	7	7	0	0	0	0	0	0	7
Temple Pines	555 Pool Road	North Haven	New Haven	SH Elderly	30	0	1	0	0	0	. 1	1	0	0	0	0	0	0	1
Colonial Village	164 West Cedar	Norwalk	Fairfield	SH Mod Rental Sec 8 Rehab	200			, ,	, ,	5			2	5		5	5	2	
4-6 Arch St	4 Arch Street	Norwalk	Fairfield	SH Affordable Housing	8														
16 School St	16 School Street	Norwalk	Fairfield	SH Affordable Housing	34	1	1	0	0	0	2	2	0	0	0	0	0	0	2
Ludlow (Commons) Square Congregate	11 Rogers Square	Norwalk	Fairfield	SH Congregate	44	4	0	0	0	0	4	2	1	1	0	0	0	0	4
The Old Marvin	60 Gregory Boulevard	Norwalk	Fairfield	SH Congregate	50	5	1	0	0	0	6	6	0	0	0	0	0	0	6
Hillside Terrace	2-16 Hillside Court	Norwich	New London	SH Moderate Rental	118	3	20	2	0	0	25	13	4	6	0	0	2	0	25
J.F. Kennedy Heights	2-5 Kennedy Drive, 1-44 Sullivan Driv		New London	SH Moderate Rental	64	1	10	1	0	0	12	4	3	4	0	1	0	0	12
Melrose Park	9 - 60 Melrose	Norwich	New London	SH Moderate Rental	51	3	5	1	0	0	9	- 4	3	6	0	0	0	0	9
Sunset Park	2-32 Elizabeth Street Ext.	Norwich	New London	SH Moderate Rental	53	1	2	0	0	0	3	1	0	2	0	0	0	0	3
		Norwich	New London			4	2			0		4	1	0		0	0	0	
Harry Schwartz Manor	382 Laurel Hill Avenue	Norwich		SH Elderly	48	4		0	0	0	5	4	0	0	0	0	0	0	5
Eastwood Court	1 - 25 Stanley Place		New London	SH Elderly	25		0	0	0	-	4		2	0		-	0	•	4
Rosewood Manor	335 Hamilton Avenue	Norwich	New London	SH Elderly	80	6		0	0	0	13	11			0	0		0	13
Rosewood Manor Ext	335 Hamilton Avenue	Norwich	New London	SH Elderly	30	3	2	0	0	0	5	4	1	0	0	0	0	0	5
Hillside Apartments	27 Mopsic Court	Norwich	New London	SH MRD Section 8	26	1	0	0	0	0	1	0	1	0	0	0	0	0	1
St. Jude Common	3 Myrtle Drive	Norwich	New London	SH Congregate	51	2	4	2	0	0	8	8	0	0	0	0	0	0	8
J.F. Kennedy Apartments	2-18 Overlook Road	Norwich	New London	SH Affordable Housing	40	4	5	0	0	0	9	4	3	2	0	0	0	0	9
Rye Field Manor	99 Ryefield Road	Old Lyme	New London	SH Elderly	39	0	4	0	0	0	4	4	0	0	0	0	0	0	4
Silverbrook Estates	100 Red Cedar Road	Orange	New Haven	SH Congregate	45	0	1	0	0	0	1	1	0	0	0	0	0	0	1
Crestview Ridge	100 Stakum Circle	Oxford	New Haven	SH Elderly	34	0	3	0	0	0	3	3	0	0	0	0	0	0	3
Sunny Acres	41 Sunny Acres	Plainfield	Windham	SH Elderly	40	4	6	0	0	0	10	10	0	0	0	0	0	0	10
Center View Manor	234 East Street	Plainville	Hartford	SH Elderly	30	0	3	0	0	0	3	3	0	0	0	0	0	0	3
Sunset Village	20 Stillwell Drive	Plainville	Hartford	SH Elderly	40	3	1	1	0	0	5	5	0	0	0	0	0	0	5
Woodmoor Village	234 East Street	Plainville	Hartford	SH Elderly	50	4	0	0	0	0	4	4	0	0	0	0	0	0	4
Gosinski Park	31 Gosinski Park	Plymouth	Litchfield	SH Elderly	30	0	2	0	0	0	2	1	0	0	0	1	0	0	2
Gosinski Park Ext	31 Gosinski Park	Plymouth	Litchfield	SH Elderly	30	1	1	0	0	0	2	1	0	0	0	1	0	0	2
Seely Brown Village	400 Deerfield Road	Pomfret	Windham	SH Congregate	32	0	1	1	0	0	2	2	0	0	0	0	0	0	2
Quarry Heights	208 Main Street	Portland	Middlesex	SH Elderly	50	5	1	0	0	0	6	3	1	2	0	0	0	0	6
Quarry Heights Ext	208 Main Street	Portland	Middlesex	SH Elderly	20	4	0	0	0	0	4	4	0	0	0	0	0	0	4
Linclon Park	1-12 Lincoln Park Road	Preston	New London	SH Elderly	40	0	0	0	0	0	0	0	0	0	0	0	0	0	0
Robert Bulger Apartments	218 Woodstock Avenue	Putnam	Windham	SH Elderly Section 8	27	1	1	0	0	1	3	3	0	0	0	0	0	0	3
Walter Crabtree Apartments	6-40 Philip Street	Putnam	Windham	SH Elderly	20	5	0	0	0	0	5	5	0	0	0	0	0	0	5
Wm. St. Onge Apartments	218 Woodstock Avenue	Putnam	Windham	SH Elderly	20	0	1	1	0	0	2	2	0	0	0	0	0	0	2
Ballard Green	21-25 Gilbert Street	Ridgefield	Fairfield	SH Elderly	40	0	2	0	0	0	2	2	0	0	0	0	0	0	2
Ballard Green Ext	21-25 Gilbert Street	Ridgefield	Fairfield	SH Elderly	20	0	1	0	0	0	1	1	0	0	0	0	0	0	1
Prospect Ridge Congregate	51 Prospect Ridge	Ridgefield	Fairfield	SH Congregate	34	0	0	0	0	0	0	0	0	0	0	0	0	0	0
Greenfield Village Coop Assoc. Inc	41A Marshall Road	Rocky Hill	Hartford	SH limited Equity	10														
Rocky Hill Seniors	36 Willow Road	Rocky Hill	Hartford	SH Elderly	40	0	0	0	0	0	0	0	0	0	0	0	0	0	0
Harold J. Murphy Apartments	20 School Street	Rocky Hill	Hartford	SH Elderly	30	0	0	0	0	0	0	0	0	0	0	0	0	0	0
Castle Heights	1-34 Seymour Avenue	Seymour	New Haven	SH Moderate Rental	31	0	0	0	0	0	0	0	0	0	0	0	0	0	0

						Inc	come as	Percen	t of Area	Median In	ncome				Ethnic Typ	be			
Development Name	Address	Municipality	County	Program	Units	<25%	25% - 50%	51% - 80%	81% - 100%	>100%	Total	Non- Minority	African American	Hispanic or Latino	Native American	Asian	Other	Unknown	Total
Smith Acres Ext	24-42 Chamberlain Road	Seymour	New Haven	SH Moderate Rental	26	3	1	0	0	0	4	3	1	0	0	0	0	0	4
Hoffman Heights	18 Chamberlain Road	Seymour	New Haven	SH Moderate Rental	5														
Sharon Ridge	6-14 Sharon Ridge Road	Sharon	Litchfield	SH Moderate Rental	20	2	2	0	0	0	4	4	0	0	0	0	0	0	4
Devaux Apartments	91 Howe Street	Shelton	Fairfield	SH Elderly	40	3	1	0	0	0	4	3	1	0	0	0	0	0	4
Sinsabaugh Heights	187 Meadow Street	Shelton	Fairfield	SH Elderly	40	5	3	2	0	0	10	10	0	0	0	0	0	0	10
Sinsabaugh Heights II	187 Meadow Street	Shelton	Fairfield	SH Elderly	40	0	0	1	0	0	1	1	0	0	0	0	0	0	1
Murphy Apartments	1600 Hopmeadow Street	Simsbury	Hartford	SH Elderly	40	1	3	1	0	0	5	5	0	0	0	0	0	0	5
Murphy Apartments Ext	1600 Hopmeadow Street	Simsbury	Hartford	SH Elderly	30	3	1	0	0	0	4	4	0	0	0	0	0	0	4
Virginia Connolly	1600 Hopmeadow Street	Simsbury	Hartford	SH Congregate	40	1	5	4	0	0	10	8	0	2	0	0	0	0	10
Wapping Mews	50 Elm Street	South Windsor	Hartford	SH Elderly	30														
Flax Hill	30 Foster Street	South Windsor	Hartford	SH Elderly	40														
Gen. Pulaski Terrace	6 Carter Lane	Southington	Hartford	SH Elderly	40	5	2	0	0	0	7	7	0	0	0	0	0	0	7
Forgione Terrace	408 Main Street	Southington	Hartford	SH Elderly	40	5	1	0	0	0	6	6	0	0	0	0	0	0	6
Zdunczyk Terrace	500 Pleasant Street	Southington	Hartford	SH Elderly	40	1	2	1	0	0	4	4	0	0	0	0	0	0	4
Zdunczyk Terrace Ext	500 Pleasant Street	Southington	Hartford	SH Elderly	20	2	0	0	0	0	2	2	0	0	0	0	0	0	2
Lincoln Lewis Terrace	43 Academy Street	Southington	Hartford	SH Elderly	40	3	1	0	0	0	4	4	0	0	0	0	0	0	4
Shetucket Village	8 Wall Street	Sprague	New London	SH Elderly	20	3	0	0	0	0	3	3	0	0	0	0	0	0	3
Avery Park	55 West Street	Stafford	Tolland	SH Elderly	40	6	3	0	0	0	9	8	0	1	0	0	0	0	9
Avery Park Ext	65 West Street	Stafford	Tolland	SH Elderly	40	4	4	0	0	0	8	8	0	0	0	0	0	0	8
Avery Park Ext	55 West Street	Stafford	Tolland	SH Elderly	30	3	3	1	0	0	7	7	0	0	0	0	0	0	7
Oak Park	51-163 Dale Street	Stamford	Fairfield	SH Moderate Rental	168	2	20	1	0	0	23	2	13	7	0	0	0	1	23
Vidal Court	42-74A Merrell Avenue	Stamford	Fairfield	SH Moderate Rental	216	1	0	0	0	0	1	0	1	0	0	0	0	0	1
Lawn Hill Terrace	22-238 Custard Street	Stamford	Fairfield	SH Moderate Rental	206	2	14	0	0	0	16	0	11	4	0	0	1	0	16
Edward Czescik Homes	186 Greenwich Avenue	Stamford	Fairfield	SH Elderly	50	3	0	0	0	0	3	0	2	1	0	0	0	0	3
Wormser Congregate	28 Vine Street	Stamford	Fairfield	SH Congregate	40	2	2	0	0	0	4	4	0	0	0	0	0	0	4
Parkside Gables	295 West Main Street	Stamford	Fairfield	SH Mutual Housing	69	_			-				-	-	-		-		
The Atlantic	221 Atlantic Street	Stamford	Fairfield	SH Elderly	28	1	0	0	0	0	1	1	0	0	0	0	0	0	1
E. K. Richmond Homes	1 Connecticut Avenue	Stonington	New London	SH Elderly	50	4	3	0	0	0	7	7	0	0	0	0	0	0	7
E. K. Richmond Homes Ext	1 Connecticut Avenue	Stonington	New London	SH Elderly	10			Ū	Ū	0	,			0	0	0	0		
Meadowyiew Manor	170 McPadden Drive	Stratford	Fairfield	SH Moderate Rental	100	2	5	1	0	0	8	3	5	0	0	0	0	0	8
Shiloh Gardens	175 Henry Avenue	Stratford	Fairfield	SH Elderly	60	2	5	2	0	0	9	5	4	0	0	0	0	0	9
Lucas Gardens	125 Arbor Street	Stratford	Fairfield	SH Elderly	30	4	0	0	0	0	4	3	4	0	0	0	0	0	4
Lucas Gardens II	125 Arbor Street	Stratford	Fairfield	SH Elderly	23	0	3	0	0	0	4	2	1	0	0	0	0	0	3
Maple Court	81 Bridge Street	Suffield	Hartford	SH Elderly	20	2	2	0	0	0	4	4	0	0	0	0	0	0	4
	-	Suffield	Hartford		30	1	2	0	0	0		2	0	0	0	0	0	0	
Laurel Court Broder Place	133 Bridge Street 125 Bridge Street	Suffield	Hartford	SH Elderly SH Elderly	20	3	1	1	0	0	2	5	0	0	0	0	0	0	2
	-					1						1	0	0				0	
Green Manor	1 Union Street	Thomaston	Litchfield	SH Elderly	30	1	0	0	0	0	1	1	0	0	0	0	0	0	1
Green Manor	1 Union Street	Thomaston	Litchfield	SH Elderly	32								-	-			-		
Gladys Green Apartments	500 Riverside Dr (Rt 12)	Thompson	Windham	SH Elderly	30	3	1	2	0	0	6	6	0	0	0	0	0	0	6
Pineview Court	500 Riverside Dr (Rt 12)	Thompson	Windham	SH Elderly	40	1	1	1	0	0	3	3	0	0	0	0	0	0	3
River Mill Village (formerly Three Rows)	1 Market Street	Thompson	Windham	SH Affordable Housing	53	2	11	8	0	0	21	15	1	5	0	0	0	0	21
Old Post Road	763 Tolland Stage Rd	Tolland	Tolland	SH Elderly	30	0	3	1	0	0	4	4	0	0	0	0	0	0	4
Riverside School Cooperative, Inc.	45 Riverside Avenue	Torrington	Litchfield	SH limited Equity	12														
Stern Village	55-100 Hedgehog Circle	Trumbull	Fairfield	SH Elderly	50	1	3	0	0	0	4	3	1	0	0	0	0	0	4
Stern Village	100-158 Hedgehog Circle	Trumbull	Fairfield	SH Elderly	50	3	1	0	0	0	4	4	0	0	0	0	0	0	4
Stern Village	159-186 Hedgehog Circle	Trumbull	Fairfield	SH Elderly	58	3	3	2	0	0	8	7	0	1	0	0	0	0	8
Stern Village	1-54 Hedgehog Circle	Trumbull	Fairfield	SH Elderly	28														
Henry S. Stern Village	210 Hedgehog Circle	Trumbull	Fairfield	SH Congregate	36	4	1	0	0	0	5	5	0	0	0	0	0	0	5
Grove Court	55 Grove Street	Vernon	Tolland	SH Elderly	24	2	3	0	0	0	5	5	0	0	0	0	0	0	5
Grove Court Ext	55 Grove Street	Vernon	Tolland	SH Elderly	30	4	1	0	0	0	5	5	0	0	0	0	0	0	5
Francis J. Pitkat Congregate	80 Franklin Street	Vernon	Tolland	SH Congregate	43	1	9	1	0	0	11	11	0	0	0	0	0	0	11
Westview Apartments	100 West Street	Vernon	Tolland	SH Moderate Rental Developer	50	3	8	2	0	1	14	4	4	5	0	1	0	0	14
Greenwood Manor	138 Main Street (School Street)	Voluntown	New London	SH Elderly	20	1	3	0	0	0	4	4	0	0	0	0	0	0	4
Ulbrich Heights Ext	1 - 50 McGuire Court	Wallingford	New Haven	SH Moderate Rental	44	2	2	0	0	0	4	4	0	0	0	0	0	0	4
Ulbrich Heights	25-73 Warton Brook Drive	Wallingford	New Haven	SH Moderate Rental	88	5	9	0	0	0	14	14	0	0	0	0	0	0	14
Eastside Terrace	10-39 East Terrace	Wallingford	New Haven	SH Elderly	30	4	1	0	0	0	5	5	0	0	0	0	0	0	5
Southside Terrace	1-40 Southside Terrace	Wallingford	New Haven	SH Elderly	40	6	3	0	0	0	9	9	0	0	0	0	0	0	9

						ind	Joine as	rercen	t of Area	Median Ir	come				Ethnic Typ				
Development Name	Address	Municipality	County	Program	Units	<25%	25% - 50%	51% - 80%	81% - 100%	>100%	Total	Non- Minority	African American	Hispanic or Latino	Native American	Asian	Other	Unknown	Tota
McKenna Court	1-30 Wharton Brook	Wallingford	New Haven	SH Elderly Section 8	30	1	0	0	0	0	1	1	0	0	0	0	0	0	1
John P. Savage	1 - 34 Martin Avenue	Wallingford	New Haven	SH Elderly	35	2	5	0	0	0	7	7	0	0	0	0	0	0	7
Dodge Farms	16 Brinsmade Road	Washington	Litchfield	SH Moderate Rental	14														
Hillside View	140 Fulkerson Drive	Waterbury	New Haven	SH limited Equity	18														
Nilsa Marrero	140 Fulkerson Drive	Waterbury	New Haven	SH limited Equity	18														
Dotti Dewar Cooperative	140 Fulkerson Drive	Waterbury	New Haven	SH limited Equity	12														
Unity Square	140 Fulkerson Drive	Waterbury	New Haven	SH limited Equity	18														
Windy Lane	140-9B Fulkerson Drive	Waterbury	New Haven	SH limited Equity	18														
Sunset Ridge	140 Fulkerson Drive	Waterbury	New Haven	SH limited Equity	18														
Cherry St Cooperative	115-125 Cherry Street	Waterbury	New Haven	SH limited Equity	6														
Lawrence Street	30 Lawrence Street	Waterbury	New Haven	SH limited Equity	19														
William V. Begg Apartments*	1106 Bank Street	Waterbury	New Haven	SH Elderly	76														
Liberty Hall Apartments	575 South Main Street	Waterbury	New Haven	SH Affordable Housing	16	0	2	0	0	0	2	0	0	1	0	1	0	0	2
Truman Terrace	100 Steele Brook Road	Watertown	Litchfield	SH Elderly	40	1	3	0	0	0	4	4	0	0	0	0	0	0	4
Buckingham Terrace	935 Buckingham Street	Watertown	Litchfield	SH Elderly	40	0	0	0	0	0	0	0	0	0	0	0	0	0	(
Country Ridge	1091 Buckingham Street	Watertown	Litchfield	SH Elderly	40	0	3	1	0	0	4	4	0	0	0	0	0	0	4
Brace Dale Cooperative	91-93 Brace Road	West Hartford	Hartford	SH limited Equity	4	0	0	0	0	0	0	0	0	0	0	0	0	0	0
Elm Grove	11 Grove Street	West Hartford	Hartford	SH Elderly	40	3	1	0	0	0	4	3	1	0	0	0	0	0	4
Flagg Road	30 Flagg Road	West Hartford	Hartford	SH limited Equity	10	0	1	0	0	0	1	0	1	0	0	0	0	0	1
Patchogue Place Cooperative	1317 Boston Post Road	Westbrook	Middlesex	SH limited Equity	12														
Worthington Manor	34 Worthington Drive	Westbrook	Middlesex	SH Elderly	32	1	2	1	0	0	4	4	0	0	0	0	0	0	4
Canal Park	5 Canal Street	Westport	Fairfield	SH Elderly Section 8	50	1	0	0	0	0	1	1	0	0	0	0	0	0	1
Sasco Creek Village	1655 Park Road East	Westport	Fairfield	SH Moderate Rental	35	1	1	0	0	0	2	1	0	1	0	0	0	0	2
Comhall Conv	55A Lanchester Road	Wethersfield	Hartford	SH Elderly	1	0	0	0	0	0	0	0	0	0	0	0	0	0	0
Highvue Terrace	83 Highview Avenue	Wethersfield	Hartford	SH Moderate Rental	28	2	1	0	0	0	3	3	0	0	0	0	0	0	3
Adams Apartments	55 Lanchester Road	Wethersfield	Hartford	SH Elderly	29	6	0	0	0	0	6	3	0	3	0	0	0	0	6
James Devlin Court	60 Lanchester Road	Wethersfield	Hartford	SH Elderly	50	4	2	0	0	0	6	6	0	0	0	0	0	0	6
Harvey R. Fuller	31 Butler Street	Wethersfield	Hartford	SH Elderly	32	0	4	0	0	0	4	4	0	0	0	0	0	0	4
Greenwoods Garden Apartments	49 Gay Street	Winchester	Litchfield	SH Elderly	14	2	0	0	0	0	2	2	0	0	0	0	0	0	2
Eastman Curran Terrace	47 Emerald Avenue	Windham	Windham	SH Moderate Rental	78	0	3	0	0	0	3	0	0	3	0	0	0	0	3
Terry Court	102-106 Union Street	Windham	Windham	SH Moderate Rental	68	1	4	1	0	0	6	0	0	6	0	0	0	0	6
Jonathan Trumbull Terrace	10 Valley Street Ext.	Windham	Windham	SH Elderly	40	1	2	0	0	0	3	1	0	1	0	0	0	1	3
Rev. Honan Terrace	19, 20 Coral Street	Windham	Windham	SH Elderly	50	2	0	0	0	0	2	1	0	1	0	0	0	0	2
Hevrin Terrace	22 Emerald Avenue	Windham	Windham	SH Mod Rental Sec 8 Rehab	90	8	2	0	0	0	10	6	0	4	0	0	0	0	1
Jnion St Cooperative, Inc	535 High Street	Windham	Windham	SH limited Equity	7														
Aillbrook Village	35 Mack Street	Windsor	Hartford	SH Elderly	60	10	1	0	0	0	11	8	2	0	0	0	1	0	1
Shad Run Terrace	40 Henry Street	Windsor	Hartford	SH Elderly	30	1	4	0	0	0	5	3	2	0	0	0	0	0	
Shad Run Terrace Ext	40 Henry Street	Windsor	Hartford	SH Elderly	22	1	1	0	0	0	2	2	0	0	0	0	0	0	2
Southwest Terrace Apartments	124 Southwest Avenue	Windsor Locks	Hartford	SH Elderly	40	0	1	1	0	0	2	2	0	0	0	0	0	0	
New Roxbury Village	60 Butts Road	Woodstock	Windham	SH Elderly	24	2	3	0	0	0	5	5	0	0	0	0	0	0	5
					13,950	639	691	100	3	3	1,436	943	222	229	0	20	18	4	1,4

Did not report



State Financed Housing

Table 7b Persons In Residence

Section 7b provides data on the number of tenants in residence (by development) in the Authority's state financed housing portfolio.



						Income as F	ercent of Are	a Median Inco	me				I	Ethnic Type				
Development Name	Address	Municipality	Program	Units	<25%	25% - 50%	51% - 80%	81% - 100%	>100%	Total	Non- Minority	African American	Hispanic or Latino	Native American	Asian	Other	Unknown	Total
J.J. O'Donnell Apartments	63 Woodlawn Avenue	Ansonia	SH Elderly	40														
Pompey Hollow	49 Tremko Lane	Ashford	SH Elderly	32	4	25	3	0	0	32	32	0	0	0	0	0	0	32
Marjorie Moore Village	250 Kensington Road	Berlin	SH Elderly Section 8	40	23	17	0	0	0	40	37	0	2	0	0	1	0	40
Percival Heights	31 Colonial Drive	Berlin	SH Elderly	30	9	17	1	0	0	27	27	0	0	0	0	0	0	27
Bethel Congregate / Augustana/BC	101 Simeon Rd.	Bethel	SH Congregate	44														
Reynold's Ridge	42-82 Reynold's Ridge	Bethel	SH Elderly	40	23	15	1	0	0	39	38	0	1	0	0	0	0	39
Reynold's Ridge	1-41 Reynold's Ridge	Bethel	SH Elderly Section 8	40	29	11	0	0	0	40	39	0	1	0	0	0	0	40
Ivy Street Apartments	146-190 North Ivy Street	Branford	SH Affordable Housing	29	12	12	4	0	0	28	22	3	1	0	0	2	0	28
Parkside Village I	115 South Montowese Street	Branford	SH Elderly	50	31	18	1	0	0	50	50	0	0	0	0	0	0	50
Parkside Village II	3 Block Island Road	Branford	SH Elderly	40	22	15	0	0	0	37	37	0	0	0	0	0	0	37
Helms Housing	66 Hope Street	Bridgeport	SH Affordable Housing	12	2	8	2	0	0	12	1	10	1	0	0	0	0	12
D.J. Komanetsky	81 Grove Avenue	Bristol	SH Congregate	44	21	19	3	0	0	43	41	0	0	0	0	2	0	43
Dutton Heights	22 Norris Drive	Bristol	SH Moderate Rental	84	25	41	3	0	0	43 69	63	6	0	0	0	0	0	43 69
Mt. Laurel Manor	81 Field Street	Bristol	SH Elderly Section 8	40	32	8	0	0	0	40	36	0	4	0	0	0	0	40
Zbikowski Park	10 Salladin Road	Bristol	SH Moderate Rental	90	32	47	6	0	0		82	5	4	0	0	0	0	
Zbikowski Park Zbikowski Park Section8		Bristol	SH Moderate Rental SH Mod Rental Sec 8 Rehab	32	22	9	0	0	0	87	82	3	28	0	0	0	0	87
	29 Rollison Road					-			-	31		-		-				31
Brooks Quarry	3 Brooks Quarry Road	Brookfield	SH Elderly	35	22	12	0	0	0	34	33	0	1	0	0	0	0	34
Tiffany Place	31 Tiffany Street	Brooklyn	SH Affordable Housing	27	2	1	0	0	0	3	2	0	0	0	0	0	1	3
TWENTY ONE	21 Dowd Avenue	Canton	SH Elderly Section 8	40	16	22	0	0	0	38	38	0	0	0	0	0	0	38
Beachport	50 Rumberg Road	Cheshire	SH Elderly Section 8	48	26	20	1	0	0	47	45	1	1	0	0	0	0	47
Glenhaven	159 Glenwood Road	Clinton	SH Elderly	30	19	9	2	0	0	30	29	1	0	0	0	0	0	30
Dublin Village Annex	300 Lebanon Road	Colchester	SH Elderly	16	9	5	0	0	0	14	12	1	0	0	1	0	0	14
Dublin Village	300 Lebanon Road	Colchester	SH Elderly	24	17	7	0	0	0	24	23	1	0	0	0	0	0	24
Ponemah Village	283 Westchester Road	Colchester	SH Elderly	30	22	8	0	0	0	30	29	1	0	0	0	0	0	30
Kugeman Village	18 Kugeman Village	Cornwall	SH Moderate Rental	18	9	7	2	0	0	18	18	0	0	0	0	0	0	18
Orchard Hill Estates I	1630 Main Street	Coventry	SH Elderly Section 8	40	34	6	0	0	0	40	40	0	0	0	0	0	0	40
Orchard Hill Estates II	1630 Main Street	Coventry	SH Elderly	40	19	18	3	0	0	40	40	0	0	0	0	0	0	40
The Godfrey	317 Main Street	Danbury	SH MRD Section 8	9	8	0	0	0	0	8	7	0	1	0	0	0	0	8
Coal Pit Hill	86 Coalpit Hill Rd	Danbury	SH Moderate Rental	114	57	41	3	0	0	101	49	48	0	0	0	4	0	101
Crosby Manor	84 West Wooster Stret	Danbury	SH Elderly	50	40	4	1	0	0	45	35	10	0	0	0	0	0	45
Fairfield Ridge	1-60 Fairfield Ridge Rd	Danbury	SH Moderate Rental	49	22	20	4	0	0	46	23	22	0	0	0	1	0	46
Fairfield Ridge Rehab	80-87 Fairfield Ridge Rd	Danbury	SH Mod Rental Sec 8 Rehab	25	14	3	6	0	0	23	11	4	7	0	0	. 1	0	23
Glen Apartments	25 Memorial Drive	Danbury	SH Elderly	50	40	7	0	0	0	47	36	10	0	0	0	1	0	47
			SH Elderly	50	36	7	0	0	0	47	31	10	0	0	0	1	0	47
Glen Apartments	67 Rocky Glen Road	Danbury				46	7	0	0			46	0	0	0	5	0	
Mill Ridge	1-137 Mill Ridge Road	Danbury	SH Moderate Rental	115	52				-	105	54			0			-	105
Mill Ridge Ext	1-16 Mill Ridge Drive	Danbury	SH Moderate Rental	12	5	1	2	0	0	8	3	5	0	-	0	0	0	8
Mill Ridge / Fairfield Ridge	18 - 20 Mill Ridge Drive	Danbury	SH MRD Section 8	30	22	6	1	0	0	29	16	13	0	0	0	0	0	29
Allen O'Neill	1-31Allen-O'Neill Drive	Darien	SH Moderate Rental	41	11	16	4	0	0	31	19	5	6	0	0	1	0	31
Allen O'Neill	1-31Allen-O'Neill Drive	Darien	SH Moderate Rental	12	4	6	0	0	0	10	6	1	3	0	0	0	0	10
Old Town Hall	719 Boston Post Road	Darien	SH Elderly	30	17	11	2	0	0	30	29	0	0	0	0	1	0	30
Kirtland Commons	60 Main Street	Deep River	SH Elderly	26	15	10	1	0	0	26	26	0	0	0	0	0	0	26
Cicia Manor	2-26 Anson Street	Derby	SH Elderly	40	15	23	2	0	0	40	39	0	1	0	0	0	0	40
Lakeview Apartments	1-30 Guardino Terrace	Derby	SH Elderly	30	14	15	1	0	0	30	30	0	0	0	0	0	0	30
Stygar Terrace	1-35 Stygar Terrace	Derby	SH Elderly	36	14	21	1	0	0	36	34	0	2	0	0	0	0	36
Bellwood Court	1 - 31 West Drive	East Hampton	SH Elderly	30	12	16	2	0	0	30	29	0	0	0	1	0	0	30
Chatham Acres	2 - 8 West Drive	East Hampton	SH Elderly	40	14	26	0	0	0	40	39	0	0	0	1	0	0	40
King Court	5-81 King Court Drive	East Hartford	SH Moderate Rental	80	19	26	4	2	0	51	7	22	19	0	2	0	1	51
Veteran Terrace	2 Columbus Circle	East Hartford	SH Mod Rental Sec 8 Rehab	102	77	23	1	1	0	102	16	39	47	0	0	0	0	102
Veteran Terrace Ext	2-70 Columbus Street	East Hartford	SH Mod Rental Sec 8 Rehab	48	39	7	1	0	0	47	6	17	22	0	1	1	0	47
Faylor Apartments	130 Boston Post Road	East Lyme	SH Moderate Rental Developer	36	2	9	20	2	1	34	33	0	0	0	1	0	0	34
Park Hill	76 Park Hill	East Windsor	SH Elderly	30	15	13	20	0	0	34	28	0	1	0	1	0	0	30
Park Hill Ext	7 Park Hill Street	East Windsor	SH Elderly	24	13	9	0	0	0	22	20	0	0	0	0	0	0	22
Park Hill Ext	1 Park Hill Street	East Windsor		30	13	9	0	0	0		22	0	0	0	0	0	0	
			SH Elderly		19		0		0	26		0	0	-			0	26
Snipsic Village I	20 Main Street	Ellington	SH Elderly	30		12	1	0		30	30	· ·		0	0	0		30
Snipsic Village II	20 Main Street	Ellington	SH Elderly	12	7	5	0	0	0	12	11	1	0	0	0	0	0	12
Pine Grove Manor, Inc.	15 Grove Street	Enfield	SH limited Equity	8														


						Income as F	Percent of Are	a Median Inco	me				E	Ethnic Type				
Development Name	Address	Municipality	Program	Units	<25%	25% - 50%	51% - 80%	81% - 100%	>100%	Total	Non- Minority	African American	Hispanic or Latino	Native American	Asian	Other	Unknown	Total
Pleasant St Co-op	38-60 Pleasant Street	Enfield	SH limited Equity	12														
Ella Grasso Manor	25 Central Street	Enfield	SH Elderly	40	25	15	0	0	0	40	38	1	1	0	0	0	0	40
Enfield Man Ext	17 Enfield Terrace	Enfield	SH Elderly	30	21	8	0	0	0	29	29	0	0	0	0	0	0	29
Enfield Manor	17 Enfield Terrace	Enfield	SH Elderly	50	36	12	0	0	0	48	43	3	0	0	2	0	0	48
Green Valley Village	18-102 Green Valley Drive	Enfield	SH Moderate Rental	84	38	38	4	1	0	81	60	6	3	0	12	0	0	81
Laurel Park	300-321 Pearl Street	Enfield	SH Moderate Rental	90	46	35	5	0	0	86	58	6	13	0	8	1	0	86
Mark Twain Congregate	110 South Road	Enfield	SH Congregate	40	18	19	3	0	0	40	40	0	0	0	0	0	0	40
Mark Twain Living Center	110 South Road	Enfield	SH Congregate	42	14	23	3	1	0	41	41	0	0	0	0	0	0	41
Windsor Court	1 - 40 Windsor Street	Enfield	SH Elderly	20	15	5	0	0	0	20	19	1	0	0	0	0	0	20
Windsor Court Ext	1 - 40 Windsor Street	Enfield	SH Elderly	20	14	5	0	0	0	19	19	0	0	0	0	0	0	19
Woodside Park	1-40 Post Road	Enfield	SH Elderly	40	25	14	1	0	0	40	38	1	1	0	0	0	0	40
Essex Court	16 Main Street	Essex	SH Elderly	36	19	17	0	0	0	36	35	0	0	0	0	1	0	36
PineTree Apartments	15 Pine Tree Lane	Fairfield	SH Elderly	20	13	4	0	1	0	18	17	0	0	0	0	1	0	18
PineTree Apartments	15 Pine Tree Lane	Fairfield	SH Elderly	18	11	5	0	1	0	17	16	0	0	0	0	1	0	17
Trefoil Court	20 Trefoil Court	Fairfield	SH Elderly Section 8	30	15	11	2	0	0	28	27	0	0	0	0	1	0	28
Forest Court	1-37 Barry Lane	Farmington	SH MRD Section 8	36	15	20	0	0	0	35	29	3	1	0	0	2	0	35
Maple Village	75 Maple Avenue Ext.	Farmington	SH Elderly	40	27	12	1	0	0	40	34	0	0	0	4	1	1	40
Center Village	75E New London Turnpike	Glastonbury	SH Elderly	50	26	12	2	1	0	48	46	1	0	0	1	0	0	48
Cobbs Mill Crossing Cooperative	15 Cobbs Mill Lane	Glastonbury	SH Limited Equity	32	4	25	0	0	0	29	16	7	6	0	0	0	0	29
Hale Farm	12 Stoneybrook Drive	Glastonbury	SH Affordable Housing	3	0	2	1	0	0	3	3	0	0	0	0	0	0	3
Herbert Clark House	43 Canine Road	Glastonbury	SH Congregate	45	14	19	9	2	0	44	41	1	0	0	0	2	0	44
Knox Lane Annex	10 Knox Lane	Glastonbury	SH Elderly	40	14	17	4	0	0	38	35	2	0	0	1	0	0	38
Village Green	10 Knox Lane	Glastonbury	SH Elderly	50	17	11	4	0	0	29	28	0	1	0	0	0	0	29
Adams Garden Apartments	4-96 Bertolf Road	Greenwich	SH Moderate Rental	80	30	44	6	0	0		16	27	33	0	2	2	0	
				144	76	54	13		0	80		41	75	0	8	2 1	0	80
Armstrong Court	1-5 Armstrong Court	Greenwich	SH Moderate Rental	38				0		143	18			0				143
Hill House	10 Riverside Avenue	Greenwich	SH Congregate		21	15	2	0	0	38	37	1	0	0	0	0	0	38
Manor at Byram I	70 West Putnam Street	Greenwich	SH Moderate Rental	21	2		11	0	0	21	6	9	5	-	2	0	0	21
McKenney Terrace II	73-77 Vinci Drive	Greenwich	SH Elderly	51	34	16	1		0	51	36	-	-	0	0	1	0	51
Town Hall Annex	27 Havemeyer Place	Greenwich	SH Mod Rental Sec 8 Rehab	28	19	7	2	0	0	28	11	4	11	0	1	1	0	28
Ashland Manor	91 Ashland Street	Griswold	SH Elderly	30	21	2	0	0	0	23	23	0	0	0	0	0	0	23
McCluggage Manor	230 Taylor Hill	Griswold	SH Elderly	30	20	8	0	0	0	28	28	0	0	0	0	0	0	28
Grasso Gardens I	1-115 Governors Circle	Groton	SH Elderly	40	25	14	1	0	0	40	32	6	1	0	0	1	0	40
Grasso Gardens II	1-115 Governors Circle	Groton	SH Elderly	30	18	11	1	0	0	30	27	1	1	0	0	1	0	30
Mystic River Homes Congregate	205 Elm Street	Groton	SH Congregate	51	10	25	15	0	0	50	50	0	0	0	0	0	0	50
Pequot Village I	11-65 Village Lane	Groton	SH Elderly	65	42	19	3	0	0	64	48	8	3	0	1	4	0	64
Pequot Village II	66-78 Village Lane	Groton	SH Elderly	40	22	17	1	0	0	40	33	3	2	0	0	2	0	40
Boston Terrace	41 Boston Terrace	Guilford	SH Elderly	40	24	13	3	0	0	40	38	0	0	0	0	0	2	40
Guilford Court	32 Guilford Court	Guilford	SH Elderly	30	19	8	3	0	0	30	29	0	0	0	0	0	1	30
Guilford Court Ext	32 Guilford Court	Guilford	SH Elderly	20	5	14	1	0	0	20	19	0	1	0	0	0	0	20
Centerville Village	51 Worth Street	Hamden	SH Elderly	40	19	16	2	0	0	37	33	4	0	0	0	0	0	37
Good Cents 1 & 2	249-251 Morse Street	Hamden	SH Affordable Housing	4	0	1	3	0	0	4	0	4	0	0	0	0	0	4
Hamden Village	66 Clifford Street	Hamden	SH Elderly	60	30	23	4	0	0	57	33	18	5	0	1	0	0	57
Hamden Village Ext	66 Clifford Street	Hamden	SH Elderly	50	37	8	1	0	0	46	26	10	10	0	0	0	0	46
Mount Carmel	33 Woodruff Street	Hamden	SH Congregate	30	13	11	3	0	0	27	22	1	4	0	0	0	0	27
Mt. Carmel	33 Woodruff Street	Hamden	SH Elderly	40	22	13	1	0	0	36	29	7	0	0	0	0	0	36
272 Cleveland Ave LLC(fka Cleve. Ave Coop.)	272 Cleveland Avenue	Hartford	SH Moderate Rental	10														
95 Vine Street	95 Vine Street	Hartford	SH MRD Section 8	31	27	2	0	0	0	29	0	22	7	0	0	0	0	29
Faith Manor	402 Albany Avenue	Hartford	SH Elderly	40														
Rehoboth Place Cooperative	39-49 Vine Street	Hartford	SH limited Equity	15														
Sheldon Common Cooperative	110 Martin Street	Hartford	SH limited Equity	7														
Sheldon Common Cooperative	120-122 Martin Street	Hartford	SH limited Equity	2														
Villa Coqui Cooperative	71-73 Chestnut Street	Hartford	SH limited Equity	13														
42 Vernon Street	42 Vernon Street	Hartford	SH Affordable Housing	9	7	2	0	0	0	9	0	1	7	0	0	1	0	9
655 Garden St	655 Garden Street	Hartford	SH Affordable Housing	4	1	1	1	0	0	3	0	2	1	0	0	0	0	3
96 - 98 Martin Street	96-98 Martin Street	Hartford	SH Moderate Rental	6	3	1	0	0	0	4	0	4	0	0	0	0	0	4
																		4

						Income as F	Percent of Are	a Median Inco	me				E	Ethnic Type				
Development Name	Address	Municipality	Program	Units	<25%	25% - 50%	51% - 80%	81% - 100%	>100%	Total	Non- Minority	African American	Hispanic or Latino	Native American	Asian	Other	Unknown	Total
Ashley / Willard	17-21 Ashley Street	Hartford	SH Affordable Housing	57	8	39	3	0	0	50	0	38	12	0	0	0	0	50
Bacon Congregate	43 Morris Street	Hartford	SH Congregate	23	21	2	0	0	0	23	2	2	19	0	0	0	0	23
Bowles Park	3 Berkely Drive	Hartford	SH Moderate Rental	410	64	62	14	2	0	142	6	87	49	0	0	0	0	142
Bristol Apartments	865 Broad Street	Hartford	SH Affordable Housing	15	10	2	1	0	0	13	0	4	9	0	0	0	0	13
Casa Nueva Apartments	643 Broad Street	Hartford	SH MRD Section 8	79	60	6	0	0	0	66	2	5	59	0	0	0	0	66
Casa Verde Sur	60 Wadsworth Street	Hartford	SH MRD Section 8	39	28	10	1	0	0	39	0	2	37	0	0	0	0	39
Ed O'Neill House	107 Albany Avenue	Hartford	SH Affordable Housing	27	12	11	3	0	0	26	0	5	21	0	0	0	0	26
Enfield - Magnolia	600 Lindenwood Drive	Hartford	SH Moderate Rental Developer	20	19	1	0	0	0	20	0	7	13	0	0	0	0	20
Harrington Place Cooperative	146-160 Barbour Street	Hartford	SH limited Equity	18	0	14	3	0	0	17	0	15	2	0	0	0	0	17
Horace Bushnell Apartments	4-6 Vine Street	Hartford	SH Moderate Rental	89								10	-	Ŭ	Ū		0	
Jackie Schaffer Apts	711 Garden Street	Hartford	SH Affordable Housing	10	3	4	2	0	1	10	0	8	2	0	0	0	0	10
M.J. Caruso Gables	65 Eaton Street	Hartford	SH Elderly	36	10	20	3	0	1	34	21	2	11	0	0	0	0	
				41	10	20	3	U	1	34	21	2		0	0	0	0	34
Park Terrace I	222-248 Park Terrace	Hartford	SH Mutual Housing	41		4	0	0	0		0	0		0	0	0	0	
Rose Garden Cooperative	417-427 Garden Street	Hartford	SH limited Equity	-	4		0	-	0	8	-	2	4	0	2	0	0	8
Summers Square Cooperative, Inc	152-160 Wooster Street	Hartford	SH limited Equity	9	4	3	2	0	0	9	0	4	5	0	0	0	0	9
Townley Street (aka Historic Townley Street)	28-30 Townley Street	Hartford	SH Moderate Rental	28	5	18	0	0	0	23	0	17	5	0	1	0	0	23
Ward / Affleck	88-90 Ward	Hartford	SH Affordable Housing	14	10	3	0	0	0	13	0	0	12	0	0	1	0	13
Westbrook Village	22 Mark Twain Drive	Hartford	SH Moderate Rental	360	52	85	20	1	1	159	4	77	74	0	3	0	1	159
Wolcott Place	82-84 Ward Street	Hartford	SH MRD Section 8	18	14	4	0	0	0	18	1	0	17	0	0	0	0	18
Stonecroft Village	1 Stonecroft Drive	Hebron	SH Elderly	25	9	13	1	0	0	23	23	0	0	0	0	0	0	23
Birchwood Terrace	41 Birchwood Terrace	Killingly	SH Elderly	40	8	27	5	0	0	40	40	0	0	0	0	0	0	40
Maple Court II	620 Upper Maple Street	Killingly	SH Congregate	43	9	27	6	1	0	43	42	1	0	0	0	0	0	43
Maple Courts	620 Upper Maple Street	Killingly	SH Elderly	40	12	26	2	0	0	40	40	0	0	0	0	0	0	40
Maple Courts	620 Upper Maple Street	Killingly	SH Elderly	40	8	17	2	0	0	27	27	0	0	0	0	0	0	27
King's Corner Manor	31-60 Kings Highway	Ledyard	SH Elderly	30	11	19	0	0	0	30	28	0	0	0	2	0	0	30
Bantam Falls	130 Doyle Road	Litchfield	SH Elderly	36	17	16	3	0	0	36	36	0	0	0	0	0	0	36
Tannery Brook Cooperative, Inc	21 Tannery Brook Road Extension	Litchfield	SH limited Equity	16	3	8	4	0	0	15	13	1	0	0	1	0	0	15
Wells Run	130 Doyle Road	Litchfield	SH Elderly	30	20	7	1	0	0	28	28	0	0	0	0	0	0	28
Common Thread Cooperative, Inc.	46 St. James Street	Manchester	SH limited Equity	16	20	1		0	0	20	20	0	0	0	0	0	0	20
	441 South Main Street	Manchester	SH MRD Section 8	4	2	2	0	0	0	4	4	0	0	0	0	0	0	4
March Inc.					2	2												
Spencer Village	26-50 Pascal Lane	Manchester	SH Elderly	40	29		0	0	0	36	33	3	0	0	0	0	0	36
Spencer Village Ext.	26-50 Pascal Lane	Manchester	SH Elderly	40	24	11	2	0	0	37	33	1	3	0	0	0	0	37
Westhill Gardens	10 Ada Lane	Manchester	SH Congregate	37	9	21	4	0	0	34	33	1	0	0	0	0	0	34
Holinko Estates	1,2,3,4,5 Zygmont Drive	Mansfield	SH Moderate Rental	35	3	28	4	0	0	35	9	1	3	0	0	22	0	35
Wright's Village	101-912 Wrights Way	Mansfield	SH Elderly	30	13	15	2	0	0	30	29	0	1	0	0	0	0	30
Wright's Village	101-912 Wrights Way	Mansfield	SH Elderly	10	3	6	1	0	0	10	8	0	2	0	0	0	0	10
Florence S. Lord	155 South Main Street	Marlborough	SH Elderly	24	7	11	5	0	0	23	23	0	0	0	0	0	0	23
Johnson Farms	10-285 Village Lane	Meriden	SH Moderate Rental	52	8	33	5	0	0	46	8	5	32	0	1	0	0	46
Yale Acres	3-79 Gilbert Road	Meriden	SH Moderate Rental	162	47	94	11	0	0	152	31	13	107	0	1	0	0	152
New Horizons	11 Nutmeg Road	Middlebury	SH Affordable Housing	5														
SugarLoaf Terrace	1 SugarLoaf Terrace	Middlefield	SH Elderly Section 8	30	0	29	0	0	0	29	29	0	0	0	0	0	0	29
Luther Manor	624 Congdon Street	Middletown	SH Congregate	45	22	17	2	0	0	41	41	0	0	0	0	0	0	41
Marino Manor	1361 Randolph Street	Middletown	SH Elderly	40	25	11	3	0	0	39	36	3	0	0	0	0	0	39
Rainbow Court St	38 Ferry Street	Middletown	SH Affordable Housing	4														
Rockwood Acres	5-91 Daderio Road	Middletown	SH Moderate Rental	72	19	37	10	2	2	70	18	37	14	0	0	0	1	70
Santagelo Circle	17-106 Santangelo Circle	Middletown	SH Moderate Rental	50	16	24	5	0	- 1	46	14	22	9	0	0	0	. 1	46
-	400-438 Long Lane	Middletown	SH Moderate Rental	76	22	41	7	0	0	70	19	37	13	0	0	1	0	70
Sunset Ridge	-					-	3	0	0					0				
Alberta Jagoe Commons	101-500 Alberta Jagoe Court	Milford	SH Elderly	40	19	15				37	35	1	1		0	0	0	37
C. McKeen Village	101-111 Jepson Dr	Milford	SH Elderly	25	18	6	0	0	0	24	24	0	0	0	0	0	0	24
C. McKeen Village	45-56 Jepson Drive	Milford	SH Elderly	40	21	17	1	0	0	39	37	0	1	0	0	1	0	39
DeMaio Gardens	24-90 DeMaio Drive	Milford	SH Elderly	30	8	19	2	0	0	29	26	3	0	0	0	0	0	29
Fairway Acres	358 Wheeler Road	Monroe	SH Elderly	30	17	12	1	0	0	30	28	0	0	0	1	1	0	30
Freedom Village	81 Liberty Road	Montville	SH Elderly	40	25	10	3	0	0	38	38	0	0	0	0	0	0	38
Independence Village	41 Milefski Drive	Montville	SH Elderly	40	18	18	3	0	0	39	37	1	0	0	1	0	0	39
Eldridge	109 East Street	Morris	SH Elderly	20														
Oak Terrace	53 Conrad Street	Naugatuck	SH Elderly	50	21	21	1	0	0	43	42	1	0	0	0	0	0	43
	1			1														<u> </u>

						Income as F	ercent of Are	a Median Inco	me				I	Ethnic Type				
Development Name	Address	Municipality	Program	Units	<25%	25% - 50%	51% - 80%	81% - 100%	>100%	Total	Non- Minority	African American	Hispanic or Latino	Native American	Asian	Other	Unknown	Total
Oak Terrace Ext	53 Conrad Street	Naugatuck	SH Elderly	40	17	21	1	0	0	39	39	0	0	0	0	0	0	39
Oak Terrace Ext	53 Conrad Street	Naugatuck	SH Elderly	24	6	14	1	0	0	21	21	0	0	0	0	0	0	21
Oak Terrace Ext	53 Conrad Street	Naugatuck	SH Elderly	40	15	19	2	0	0	36	33	3	0	0	0	0	0	36
Oak Terrace Ext	53 Conrad Street	Naugatuck	SH Elderly	40	11	24	1	0	0	36	36	0	0	0	0	0	0	36
Robert E. Hutt Congregate	580 Millville Avenue	Naugatuck	SH Congregate	36	17	16	1	0	1	35	34	0	0	0	0	0	1	35
Corbin Heights	Scattered Sites	New Britain	SH Moderate Rental	291	57	58	21	2	0	138	7	17	110	0	0	4	0	138
Pinnacle Hts Ext	Scattered Sites	New Britain	SH Moderate Rental	100	27	29	5	0	0	61	0	7	53	0	0	0	1	61
Security Manor	470 Burritt Street	New Britain	SH Elderly	50	37	12	0	0	0	49	23	5	19	0	2	0	0	49
S Main Street Co-op (Willow Brook Estates Condos)	472 So. Main Street	New Britain	SH limited Equity	10	3	4	3	0	0	10	0	0	10	0	0	0	0	10
Washington School	370 High Street	New Britain	SH Moderate Rental Developer	50	7	11	25	5	2	50	28	14	6	0	2	0	0	50
Beechwood Gardens	604 Whalley Avenue	New Haven	SH Moderate Rental Developer	82	3	16	38	6	1	64	5	58	1	0	0	0	0	64
Ella B. Scantlebury	241 Dixwell Avenue	New Haven	SH Congregate	20	15	4	0	0	0	19	1	18	0	0	0	0	0	19
Kensington Square Phase II	1339 Chapel Street	New Haven	SH MRD Section 8	96					-							-		
Carver Building	202 Colman Street	New London	SH Elderly	130	97	20	1	0	0	118	49	31	16	0	3	0	19	118
Gordon / Riozzi Courts	1-46 Riozzi Ct	New London	SH Elderly	80	51	26	0	0	0	77	22	18	21	0	0	0	16	77
Londonberry Gardens	220 Third Avenue	New London	SH Moderate Rental Developer	86	73	0	0	0	0	73	3	3	66	0	0	1	0	73
Cedar Village	312-316 Cedar Street	Newington	SH Elderly	40	27	13	0	0	0	40	38	1	1	0	0	0	0	40
Kelleher Park	241 West Hill Road	Newington	SH Elderly	40	27	10	0	0	0	37	33	3	0	0	1	0	0	37
New Meadow Village	1 Mill Street Ext.	Newington	SH Elderly	26	12	10	2	0	0	26	26	0	0	0	0	0	0	26
Hillside Terrace	167-A Branford Rd	North Branford	SH Elderly	30	15	14	1	0	0	30	30	0	0	0	0	0	0	30
Hillside Terrace Ext	167 Branford Road	North Branford	SH Elderly	30	10	14	2	0			29	0	0	0	0	-	0	
				40	25	17	2	0	0	29	38	1	0	0	0	0	0	29
Wangum Village	132 Quinn Street	North Canaan	SH Elderly				0			39		0		0				39
Parkside Manor	191 Pool Road	North Haven	SH Elderly	40	29	11	-	0	0	40	40	-	0	-	0	0	0	40
Temple Pines	555 Pool Road	North Haven	SH Elderly	30	20	9	0	0	0	29	29	0	0	0	0	0	0	29
16 School St	16 School Street	Norwalk	SH Affordable Housing	34	17	13	4	0	0	34	8	19	7	0	0	0	0	34
4-6 Arch St	4 Arch Street	Norwalk	SH Affordable Housing	8														
Colonial Village	164 West Cedar	Norwalk	SH Mod Rental Sec 8 Rehab	200														
Ludlow (Commons) Square Congregate	11 Rogers Square	Norwalk	SH Congregate	44	37	6	0	0	0	43	17	17	9	0	0	0	0	43
The Old Marvin	60 Gregory Boulevard	Norwalk	SH Congregate	50	29	16	2	1	0	48	43	2	0	0	0	2	1	48
Eastwood Court	1 - 25 Stanley Place	Norwich	SH Elderly	25	22	3	0	0	0	25	20	2	3	0	0	0	0	25
Harry Schwartz Manor	382 Laurel Hill Avenue	Norwich	SH Elderly	48	40	7	1	0	0	48	40	3	3	0	1	1	0	48
Hillside Apartments	27 Mopsic Court	Norwich	SH MRD Section 8	26	21	4	1	0	0	26	17	7	0	0	1	1	0	26
Hillside Terrace	2-16 Hillside Court	Norwich	SH Moderate Rental	118	34	69	11	1	0	115	67	20	21	0	4	3	0	115
J.F. Kennedy Apartments	2-18 Overlook Road	Norwich	SH Affordable Housing	40	17	20	0	0	0	37	19	7	11	0	0	0	0	37
J.F. Kennedy Heights	2-5 Kennedy Drive, 1-44 Sullivan Drive	Norwich	SH Moderate Rental	64	17	39	6	2	0	64	38	10	12	0	2	2	0	64
Melrose Park	9 - 60 Melrose	Norwich	SH Moderate Rental	51	19	26	6	0	0	51	30	7	13	0	1	0	0	51
Rosewood Manor	335 Hamilton Avenue	Norwich	SH Elderly	80	58	18	0	0	0	76	63	5	5	0	1	2	0	76
Rosewood Manor Ext	335 Hamilton Avenue	Norwich	SH Elderly	30	18	11	0	0	0	29	24	3	0	0	1	1	0	29
St. Jude Common	3 Myrtle Drive	Norwich	SH Congregate	51	9	30	11	0	0	50	50	0	0	0	0	0	0	50
Sunset Park	2-32 Elizabeth Street Ext.	Norwich	SH Moderate Rental	53	9	32	10	0	0	51	27	6	15	0	1	2	0	51
Rye Field Manor	99 Ryefield Road	Old Lyme	SH Elderly	39	17	19	2	0	0	38	37	1	0	0	0	0	0	38
Silverbrook Estates	100 Red Cedar Road	Orange	SH Congregate	45	13	26	6	0	0	45	42	0	0	0	0	3	0	45
Crestview Ridge	100 Stakum Circle	Oxford	SH Elderly	34	6	26	2	0	0	34	34	0	0	0	0	0	0	34
Sunny Acres	41 Sunny Acres	Plainfield	SH Elderly	40	14	23	3	0	0	40	40	0	0	0	0	0	0	40
Center View Manor	234 East Street	Plainville	SH Elderly	30	10	18	1	0	0	29	29	0	0	0	0	0	0	29
Sunset Village	20 Stillwell Drive	Plainville	SH Elderly	40	16	19	4	0	0	39	38	1	0	0	0	0	0	39
Woodmoor Village	234 East Street	Plainville	SH Elderly	50	26	19	2	0	0	47	47	0	0	0	0	0	0	47
Gosinski Park	31 Gosinski Park	Plymouth	SH Elderly	30	18	7	0	0	0	25	6	0	0	0	18	0	1	25
Gosinski Park Ext	31 Gosinski Park	Plymouth	SH Elderly	30	16	9	0	0	0	25	11	0	0	0	14	0	0	25
Seely Brown Village	400 Deerfield Road	Pomfret	SH Congregate	32	6	14	5	1	1	27	27	0	0	0	0	0	0	27
Quarry Heights	208 Main Street	Portland	SH Elderly	50	35	12	0	0	0	47	43	2	2	0	0	0	0	47
Quarry Heights Ext	208 Main Street	Portland	SH Elderly	20	15	3	- 1	0	0	19	17	- 1	- 1	0	0	0	0	19
Linclon Park	1-12 Lincoln Park Road	Preston	SH Elderly	40	24	13	2	0	0	39	36	2	0	0	0	1	0	39
Robert Bulger Apartments	218 Woodstock Avenue	Putnam	SH Elderly Section 8	27	9	13	2	0	2	26	26	0	0	0	0	0	0	26
Walter Crabtree Apartments	6-40 Philip Street	Putnam	SH Elderly	20	15	5	0	0	2	20	20	0	0	0	0	0	0	20

						Income as F	ercent of Are	a Median Inco	me				E	Ethnic Type				
Development Name	Address	Municipality	Program	Units	<25%	25% - 50%	51% - 80%	81% - 100%	>100%	Total	Non- Minority	African American	Hispanic or Latino	Native American	Asian	Other	Unknown	Total
Ballard Green	21-25 Gilbert Street	Ridgefield	SH Elderly	40	21	17	0	0	0	38	37	0	1	0	0	0	0	38
Ballard Green Ext	21-25 Gilbert Street	Ridgefield	SH Elderly	20	13	5	1	0	0	19	19	0	0	0	0	0	0	19
Prospect Ridge Congregate	51 Prospect Ridge	Ridgefield	SH Congregate	34	19	12	0	0	0	31	30	0	1	0	0	0	0	31
Greenfield Village Coop Assoc. Inc	41A Marshall Road	Rocky Hill	SH limited Equity	10														
Harold J. Murphy Apartments	20 School Street	Rocky Hill	SH Elderly	30	13	14	2	0	0	29	27	1	1	0	0	0	0	29
Rocky Hill Seniors	36 Willow Road	Rocky Hill	SH Elderly	40	19	19	1	0	1	40	39	1	0	0	0	0	0	40
Castle Heights	1-34 Seymour Avenue	Seymour	SH Moderate Rental	31	11	17	2	0	0	30	26	4	0	0	0	0	0	30
Hoffman Heights	18 Chamberlain Road	Seymour	SH Moderate Rental	5	1	4	0	0	0	5	4	1	0	0	0	0	0	5
Smith Acres	1-23 Chamberlain Road	Seymour	SH Moderate Rental	19	4	12	3	0	0	19	16	3	0	0	0	0	0	19
Smith Acres Ext	24-42 Chamberlain Road	Seymour	SH Moderate Rental	26	13	11	2	0	0	26	20	5	0	0	1	0	0	26
Sharon Ridge	6-14 Sharon Ridge Road	Sharon	SH Moderate Rental	20	4	11	2	0	0	17	16	1	0	0	0	0	0	17
Devaux Apartments	91 Howe Street	Shelton	SH Elderly	40	28	5	0	0	0	33	28	4	0	0	0	1	0	33
Sinsabaugh Heights	187 Meadow Street	Shelton	SH Elderly	40	20	14	2	0	0	36	32	1	3	0	0	0	0	36
Sinsabaugh Heights II	187 Meadow Street	Shelton	SH Elderly	40	6	29	5	0	0	40	37	1	1	0	0	1	0	40
Murphy Apartments	1600 Hopmeadow Street	Simsbury	SH Elderly	40	22	16	1	0	0	39	36	0	0	0	0	3	0	39
Murphy Apartments Ext	1600 Hopmeadow Street	Simsbury	SH Elderly	30	17	12	0	0	0	29	29	0	0	0	0	0	0	29
Virginia Connolly	1600 Hopmeadow Street	Simsbury	SH Congregate	40	9	24	7	0	0	40	38	0	2	0	0	0	0	40
Flax Hill	30 Foster Street	South Windsor	SH Elderly	40	5		,	U	5	-70	50	v	-	v		5	5	
Wapping Mews	50 Elm Street	South Windsor	SH Elderly	30														
Forgione Terrace	408 Main Street	Southington	SH Elderly	40	20	20	0	0	0	40	40	0	0	0	0	0	0	40
Gen. Pulaski Terrace	6 Carter Lane	Southington	SH Elderly	40	20	16	3	0	0	40	40	0	0	0	0	0	0	40
Lincoln Lewis Terrace		-		40	16	19	3	0	0	38	37	0	0	0	0	1	0	38
	43 Academy Street	Southington	SH Elderly SH Elderly	40	16	19	5	0	0	40	40	0	0	0	0	0	0	
Zdunczyk Terrace Zdunczyk Terrace Ext	500 Pleasant Street 500 Pleasant Street	Southington	SH Elderly	20	10	19	5	0	0		20	0	0	0	0	0	0	40
		Southington			-	4	1	0	-	20		0	0	0		-		20
Shetucket Village	8 Wall Street	Sprague	SH Elderly	20	8			-	0	13	13	-		-	0	0	0	13
Avery Park	55 West Street	Stafford	SH Elderly	40	22	16	1	0	0	39	38	0	1	0	0	0	0	39
Avery Park Ext	65 West Street	Stafford	SH Elderly	40	23	15	2	0	0	40	39	0	1	0	0	0	0	40
Avery Park Ext	55 West Street	Stafford	SH Elderly	30	13	15	2	0	0	30	30	0	0	0	0	0	0	30
Edward Czescik Homes	186 Greenwich Avenue	Stamford	SH Elderly	50	42	4	0	0	0	46	4	20	16	0	1	0	5	46
Lawn Hill Terrace	22-238 Custard Street	Stamford	SH Moderate Rental	206	83	109	3	0	0	195	9	135	41	0	1	2	7	195
Oak Park	51-163 Dale Street	Stamford	SH Moderate Rental	168	62	98	5	0	0	165	7	111	39	0	1	3	4	165
Parkside Gables	295 West Main Street	Stamford	SH Mutual Housing	69														
The Atlantic	221 Atlantic Street	Stamford	SH Elderly	28	15	13	0	0	0	28	16	9	3	0	0	0	0	28
Vidal Court	42-74A Merrell Avenue	Stamford	SH Moderate Rental	216	47	53	2	0	0	102	3	71	24	0	1	2	1	102
Wormser Congregate	28 Vine Street	Stamford	SH Congregate	40	18	19	1	0	1	39	34	4	0	0	0	1	0	39
E. K. Richmond Homes	1 Connecticut Avenue	Stonington	SH Elderly	50	19	27	4	0	0	50	49	0	0	0	1	0	0	50
E. K. Richmond Homes Ext	1 Connecticut Avenue	Stonington	SH Elderly	10	3	5	2	0	0	10	10	0	0	0	0	0	0	10
Lucas Gardens	125 Arbor Street	Stratford	SH Elderly	30	12	17	1	0	0	30	26	4	0	0	0	0	0	30
Lucas Gardens II	125 Arbor Street	Stratford	SH Elderly	23	7	14	1	0	0	22	19	3	0	0	0	0	0	22
Meadowview Manor	170 McPadden Drive	Stratford	SH Moderate Rental	100	35	44	13	1	0	93	30	62	0	0	0	1	0	93
Shiloh Gardens	175 Henry Avenue	Stratford	SH Elderly	60	39	15	4	0	0	58	37	21	0	0	0	0	0	58
Broder Place	125 Bridge Street	Suffield	SH Elderly	20	8	8	2	0	0	18	18	0	0	0	0	0	0	18
Laurel Court	133 Bridge Street	Suffield	SH Elderly	30	17	9	3	0	0	29	29	0	0	0	0	0	0	29
Maple Court	81 Bridge Street	Suffield	SH Elderly	20	16	4	0	0	0	20	19	1	0	0	0	0	0	20
Green Manor	1 Union Street	Thomaston	SH Elderly	30	16	14	0	0	0	30	30	0	0	0	0	0	0	30
Green Manor	1 Union Street	Thomaston	SH Elderly	32	19	13	0	0	0	32	32	0	0	0	0	0	0	32
Gladys Green Apartments	500 Riverside Dr (Rt 12)	Thompson	SH Elderly	30	16	9	2	0	0	27	27	0	0	0	0	0	0	27
Pineview Court	500 Riverside Dr (Rt 12)	Thompson	SH Elderly	40	17	19	1	0	0	37	37	0	0	0	0	0	0	37
River Mill Village (formerly Three Rows)	1 Market Street	Thompson	SH Affordable Housing	53	5	22	12	0	2	41	32	2	7	0	0	0	0	41
Old Post Road	763 Tolland Stage Rd	Tolland	SH Elderly	30	11	14	2	0	0	27	26	- 1	0	0	0	0	0	27
Riverside School Cooperative, Inc.	45 Riverside Avenue	Torrington	SH limited Equity	12			-	, , , , , , , , , , , , , , , , , , ,					, , , , , , , , , , , , , , , , , , ,		Ű	, , , , , , , , , , , , , , , , , , ,	ÿ	
Henry S. Stern Village	210 Hedgehog Circle	Trumbull	SH Congregate	36	17	17	0	0	0	34	33	1	0	0	0	0	0	34
Stern Village	55-100 Hedgehog Circle	Trumbull	SH Congregate	50	22	22	6	0	0	34 50	45	4	1	0	0	0	0	50
Stern Village		Trumbull	SH Elderly	50	22	17	5	0	0		45	4	1	0	0	0	0	
	100-158 Hedgehog Circle	Trumbull	SH Elderly	50	28	17	5	0	2	50	48	0	1	0	0	0	0	50
Stern Village	159-186 Hedgehog Circle						-	-		57		-		-	-			57
Stern Village	1-54 Hedgehog Circle	Trumbull	SH Elderly	28	10	13	2	2	0	27	26	0	1	0	0	0	0	27

								a Median Inco	-					Ethnic Type				<u> </u>
Development Name	Address	Municipality	Program	Units	<25%	25% - 50%	51% - 80%	81% - 100%	>100%	Total	Non- Minority	African American	Hispanic or Latino	Native American	Asian	Other	Unknown	То
Francis J. Pitkat Congregate	80 Franklin Street	Vernon	SH Congregate	43	9	29	5	0	0	43	43	0	0	0	0	0	0	4
Grove Court	55 Grove Street	Vernon	SH Elderly	24	9	13	1	0	0	23	23	0	0	0	0	0	0	2
Grove Court Ext	55 Grove Street	Vernon	SH Elderly	30	12	18	0	0	0	30	30	0	0	0	0	0	0	3
Vestview Apartments	100 West Street	Vernon	SH Moderate Rental Developer	50	10	25	8	3	1	47	17	19	10	0	1	0	0	4
Greenwood Manor	138 Main Street (School Street)	Voluntown	SH Elderly	20	7	9	2	0	0	18	17	0	0	0	0	0	1	1
Eastside Terrace	10-39 East Terrace	Wallingford	SH Elderly	30	16	11	1	0	0	28	28	0	0	0	0	0	0	2
John P. Savage	1 - 34 Martin Avenue	Wallingford	SH Elderly	35	6	23	2	0	0	31	31	0	0	0	0	0	0	3
McGuire Court	1-50 McGuire Court	Wallingford	SH Elderly	50	23	20	1	0	0	44	44	0	0	0	0	0	0	4
McKenna Court	1-30 Wharton Brook	Wallingford	SH Elderly Section 8	30	14	14	2	0	0	30	30	0	0	0	0	0	0	3
Southside Terrace	1-40 Southside Terrace	Wallingford	SH Elderly	40	25	10	2	0	0	37	37	0	0	0	0	0	0	3
Ulbrich Heights	25-73 Warton Brook Drive	Wallingford	SH Moderate Rental	88	28	47	6	0	0	81	78	0	3	0	0	0	0	8
Ulbrich Heights Ext	1 - 50 McGuire Court	Wallingford	SH Moderate Rental	44	20	16	4	1	0	41	38	0	3	0	0	0	0	4
Dodge Farms	16 Brinsmade Road	Washington	SH Moderate Rental	14								-	-	-	-	-	-	
Cherry St Cooperative	115-125 Cherry Street	Waterbury	SH limited Equity	6														
Dotti Dewar Cooperative	140 Fulkerson Drive	Waterbury	SH limited Equity	12														
Hillside View	140 Fulkerson Drive	Waterbury	SH limited Equity	12														
Lawrence Street	30 Lawrence Street	Waterbury	SH limited Equity	10														
Nilsa Marrero	140 Fulkerson Drive	Waterbury	SH limited Equity	19														
Sunset Ridge	140 Fulkerson Drive	,		18														
•		Waterbury	SH limited Equity															
Unity Square	140 Fulkerson Drive	Waterbury	SH limited Equity	18														
Windy Lane	140-9B Fulkerson Drive	Waterbury	SH limited Equity	18	-						-	-	-					-
iberty Hall Apartments	575 South Main Street	Waterbury	SH Affordable Housing	16	2	8	3	0	0	13	0	2	8	0	1	2	0	1
William V. Begg Apartments*	1106 Bank Street	Waterbury	SH Elderly	76														4
Buckingham Terrace	935 Buckingham Street	Watertown	SH Elderly	40	16	20	4	0	0	40	37	0	0	0	0	0	3	4
Country Ridge	1091 Buckingham Street	Watertown	SH Elderly	40	13	24	3	0	0	40	39	0	0	0	0	0	1	4
Truman Terrace	100 Steele Brook Road	Watertown	SH Elderly	40	18	22	0	0	0	40	39	0	0	0	0	0	1	4
Brace Dale Cooperative	91-93 Brace Road	West Hartford	SH limited Equity	4	0	2	2	0	0	4	3	0	1	0	0	0	0	4
Elm Grove	11 Grove Street	West Hartford	SH Elderly	40	29	8	2	0	0	39	31	4	2	0	0	2	0	39
Flagg Road	30 Flagg Road	West Hartford	SH limited Equity	10	2	2	4	1	1	10	8	2	0	0	0	0	0	10
Patchogue Place Cooperative	1317 Boston Post Road	Westbrook	SH limited Equity	12														
Worthington Manor	34 Worthington Drive	Westbrook	SH Elderly	32	13	17	1	0	1	32	32	0	0	0	0	0	0	32
Canal Park	5 Canal Street	Westport	SH Elderly Section 8	50	35	9	0	0	0	44	39	1	4	0	0	0	0	4
Sasco Creek Village	1655 Park Road East	Westport	SH Moderate Rental	35	15	16	2	0	0	33	23	2	8	0	0	0	0	33
Comhall Conv	55A Lanchester Road	Wethersfield	SH Elderly	1	1	0	0	0	0	1	1	0	0	0	0	0	0	1
Adams Apartments	55 Lanchester Road	Wethersfield	SH Elderly	29	25	4	0	0	0	29	22	1	6	0	0	0	0	29
Harvey R. Fuller	31 Butler Street	Wethersfield	SH Elderly	32	12	18	2	0	0	32	30	2	0	0	0	0	0	32
Highvue Terrace	83 Highview Avenue	Wethersfield	SH Moderate Rental	28	15	10	2	0	0	27	11	4	12	0	0	0	0	27
James Devlin Court	60 Lanchester Road	Wethersfield	SH Elderly	50	34	13	1	0	0	48	34	7	7	0	0	0	0	48
Greenwoods Garden Apartments	49 Gay Street	Winchester	SH Elderly	14	7	7	0	0	0	14	14	0	0	0	0	0	0	14
Eastman Curran Terrace	47 Emerald Avenue	Windham	SH Moderate Rental	78	20	31	17	1	0	69	28	1	40	0	0	0	0	69
Hevrin Terrace	22 Emerald Avenue	Windham	SH Mod Rental Sec 8 Rehab	90	46	25	9	2	2	84	29	10	45	0	0	0	0	84
Jonathan Trumbull Terrace	10 Valley Street Ext.	Windham	SH Elderly	40	24	8	0	0	0	32	19	1	11	0	0	0	1	3
Rev. Honan Terrace	19, 20 Coral Street	Windham	SH Elderly	50	34	13	0	0	0	47	35	0	12	0	0	0	0	4
Terry Court	102-106 Union Street	Windham	SH Moderate Rental	68	18	30	9	1	0	58	19	1	38	0	0	0	0	5
Union St Cooperative, Inc	535 High Street	Windham	SH limited Equity	7	10				0	50	15			v			Ŭ	
Millbrook Village	35 Mack Street	Windsor	SH Elderly	60	45	11	3	0	0	59	39	16	1	0	0	3	0	59
Shad Run Terrace	40 Henry Street	Windsor	SH Elderly	30	45	10	1	0	0	30	18	10	1	0	0	0	0	3
Shad Run Terrace Ext		Windsor	SH Elderly	30 22	19	5	1	0		20	18	7	1	0	0	0	0	_
	40 Henry Street		,	40	14		1	0	0		37	1	1	0	1	0	0	2
Southwest Terrace Apartments New Roxbury Village	124 Southwest Avenue 60 Butts Road	Windsor Locks Woodstock	SH Elderly SH Elderly			22			0	40				-	0			4
				24	7	16	0	0	0	23	23	0	0	0	1 ()	0	0	23



State Financed Housing

Table 7c Ethnic Composition of Waiting List

Section 7c provides data on the number of persons on a wait list (by development) in the Authority's state financed housing portfolio.



									Ethnic	Туре			
Development Name	Address	Municipality	County	Program	Units	Non-Minority	African American	Hispanic	Native American	Asian	Other	Unknown	Totals
J.J. O'Donnell Apartments	63 Woodlawn Avenue	Ansonia	New Haven	SH Elderly	40								
Pompey Hollow	49 Tremko Lane	Ashford	Windham	SH Elderly	32	10	0	0	0	0	0	0	10
Marjorie Moore Village	250 Kensington Road	Berlin	Hartford	SH Elderly Section 8	40	14	0	0	0	0	0	0	14
Percival Heights	31 Colonial Drive	Berlin	Hartford	SH Elderly	30	6	0	0	0	0	0	0	6
Bethel Congregate / Augustana/BC	101 Simeon Rd.	Bethel	Fairfield	SH Congregate	44								
Reynold's Ridge	42-82 Reynold's Ridge	Bethel	Fairfield	SH Elderly	40	0	0	0	0	0	0	96	96
Reynold's Ridge	1-41 Reynold's Ridge	Bethel	Fairfield	SH Elderly Section 8	40	See Reynold's	Ridge above						0
Ivy Street Apartments	146-190 North Ivy Street	Branford	New Haven	SH Affordable Housing	29	21	6	13	0	0	7	0	47
Parkside Village I	115 South Montowese Street	Branford	New Haven	SH Elderly	50	80	1	1	0	0	0	0	82
Parkside Village II	3 Block Island Road	Branford	New Haven	SH Elderly	40	See Parkside V	/illage I above						0
Helms Housing	66 Hope Street	Bridgeport	Fairfield	SH Affordable Housing	12	2	8	1	0	0	0	0	11
D.J. Komanetsky	81 Grove Avenue	Bristol	Hartford	SH Congregate	44	4	0	0	0	0	0	0	4
Dutton Heights	22 Norris Drive	Bristol	Hartford	SH Moderate Rental	84	2	2	5	0	0	0	0	9
Mt. Laurel Manor	81 Field Street	Bristol	Hartford	SH Elderly Section 8	40	39	5	10	0	0	0	0	54
Zbikowski Park	10 Salladin Road	Bristol	Hartford	SH Moderate Rental	90	11	2	14	0	0	0	0	27
Zbikowski Park Section8	29 Rollison Road	Bristol	Hartford	SH Mod Rental Sec 8 Rehab	32	47	18	76	3	0	0	0	144
Brooks Quarry	3 Brooks Quarry Road	Brookfield	Fairfield	SH Elderly	35	47	0	0	0	0	0	0	47
Tiffany Place	31 Tiffany Street	Brooklyn	Windham	SH Affordable Housing	27	0	0	0	0	0	0	0	0
TWENTY ONE	21 Dowd Avenue	Canton	Hartford	SH Elderly Section 8	40	0	0	0	0	0	0	4	4
Beachport	50 Rumberg Road	Cheshire	New Haven	SH Elderly Section 8	48	19	7	0	0	0	0	0	26
Glenhaven	159 Glenwood Road	Clinton	Middlesex	SH Elderly	30	60	0	0	0	0	0	0	60
Dublin Village Annex	300 Lebanon Road	Colchester	New London	SH Elderly	16	0	0	0	0	0	0	74	74
Dublin Village	300 Lebanon Road	Colchester	New London	SH Elderly	24	See Dublin Villa	age Annex						0
Ponemah Village	283 Westchester Road	Colchester	New London	SH Elderly	30	See Dublin Villa	-						0
Kugeman Village	18 Kugeman Village	Cornwall	Litchfield	SH Moderate Rental	18	23	1	1	0	0	0	0	25
Orchard Hill Est.I	1630 Main Street	Coventry	Tolland	SH Elderly Section 8	40	26	0	0	0	0	0	0	26
Orchard Hill Est.II	1630 Main Street	Coventry	Tolland	SH Elderly	40	See Orchard H		-	-	-	-		0
The Godfrey	317 Main Street	Danbury	Fairfield	SH MRD Section 8	9	14	1	3	0	1	0	0	19
Coal Pit Hill	86 Coalpit Hill Rd	Danbury	Fairfield	SH Moderate Rental	114	40	37	156	0	4	1	0	238
Crosby Manor	84 West Wooster Stret	Danbury	Fairfield	SH Elderly	50	91	15	70	0	4	1	0	181
Fairfield Ridge	1-60 Fairfield Ridge Rd	Danbury	Fairfield	SH Moderate Rental	49	See Coal Pit Hi		10	0		1	0	0
Fairfield Ridge Rehab	80-87 Fairfield Ridge Rd	Danbury	Fairfield	SH Mod Rental Sec 8 Rehab	25	24	21	83	0	2	0	0	130
Glen Apartments	25 Memorial Drive	Danbury	Fairfield	SH Elderly	50	See Crosby Ma		00	0	2	0	0	0
Glen Apartments	67 Rocky Glen Road	Danbury	Fairfield	SH Elderly	50	See Crosby Ma							0
Mill Ridge	1-137 Mill Ridge Road	Danbury	Fairfield	SH Moderate Rental	115	See Crosby Wa							0
Mill Ridge Ext	1-16 Mill Ridge Drive	Danbury	Fairfield	SH Moderate Rental	115	See Coal Pit Hi See Coal Pit Hi							0
-	· · · · ·		Fairfield	SH MRD Section 8	30								0
Mill Ridge / Fairfield Ridge	18 - 20 Mill Ridge Drive	Danbury				See Fairfield Ri	-	40	0	1	0	0	-
Allen O'Neill	1-31Allen-O'Neill Drive	Darien	Fairfield	SH Moderate Rental	41	28	13	12	0	1	0	0	54
Allen O'Neill	1-31Allen-O'Neill Drive	Darien	Fairfield	SH Moderate Rental	12	See Allen O'Ne			<u>^</u>			-	0
Old Town Hall	719 Boston Post Road	Darien	Fairfield	SH Elderly	30	35	0	1	0	2	1	0	39
Kirtland Commons	60 Main Street	Deep River	Middlesex	SH Elderly	26	42	2	0	0	0	0	0	44
Cicia Manor	2-26 Anson Street	Derby	New Haven	SH Elderly	40	58	7	13	0	0	0	0	78
Lakeview Apartments	1-30 Guardino Terrace	Derby	New Haven	SH Elderly	30	See Cicia Mano	-						0
Stygar Terrace	1-35 Stygar Terrace	Derby	New Haven	SH Elderly	36	See Cicia Mano	-						0
Bellwood Court	1 - 31 West Drive	East Hampton	Middlesex	SH Elderly	30	18	0	0	0	0	0	0	18
Chatham Acres	2 - 8 West Drive	East Hampton	Middlesex	SH Elderly	40	See Bellwood C	Court						0

							African		Ethnic Native				
Development Name	Address	Municipality	County	Program	Units	Non-Minority	American	Hispanic	American	Asian	Other	Unknown	Tota
(ing Court	5-81 King Court Drive	East Hartford	Hartford	SH Moderate Rental	80	5	42	35	0	3	6	0	9
/eteran Terrace	2 Columbus Circle	East Hartford	Hartford	SH Mod Rental Sec 8 Rehab	102	44	150	187	0	4	2	0	3
Veteran Terrace Ext	2-70 Columbus Street	East Hartford	Hartford	SH Mod Rental Sec 8 Rehab	48	See Veterans	Terrace above						
Faylor Apartments	130 Boston Post Road	East Lyme	New London	SH Moderate Rental Developer	36	3	0	0	0	0	0	0	:
Park Hill	76 Park Hill	East Windsor	Hartford	SH Elderly	30	16	1	0	0	0	0	0	1
Park Hill Ext	7 Park Hill Street	East Windsor	Hartford	SH Elderly	24	See Park Hill							
Park Hill Ext	1 Park Hill Street	East Windsor	Hartford	SH Elderly	30	See Park Hill							
Snipsic Village I	20 Main Street	Ellington	Tolland	SH Elderly	30	45	1	0	0	2	0	0	4
Snipsic Village II	20 Main Street	Ellington	Tolland	SH Elderly	12	See Snipsic Vi	llage I						
Pine Grove Manor, Inc.	15 Grove Street	Enfield	Hartford	SH limited Equity	8								
Pleasant St Co-op	38-60 Pleasant Street	Enfield	Hartford	SH limited Equity	12								
Ella Grasso Manor	25 Central Street	Enfield	Hartford	SH Elderly	40	33	1	1	0	0	0	0	3
Enfield Man Ext	17 Enfield Terrace	Enfield	Hartford	SH Elderly	30	See Ella Grass	50						(
Enfield Manor	17 Enfield Terrace	Enfield	Hartford	SH Elderly	50	See Ella Grass	30						(
Green Valley Village	18-102 Green Valley Drive	Enfield	Hartford	SH Moderate Rental	84	32	6	14	0	0	12	0	6
Laurel Park	300-321 Pearl Street	Enfield	Hartford	SH Moderate Rental	90	See Green Val	lley Village						
Vark Twain Congregate	110 South Road	Enfield	Hartford	SH Congregate	40	9	0	0	0	0	0	0	9
Mark Twain Living Center	110 South Road	Enfield	Hartford	SH Congregate	42	See Mark Twa	in Congregate						(
Windsor Court	1 - 40 Windsor Street	Enfield	Hartford	SH Elderly	20	See Ella Grass	50						
Windsor Court Ext	1 - 40 Windsor Street	Enfield	Hartford	SH Elderly	20	See Ella Grass	30						
Woodside Park	1-40 Post Road	Enfield	Hartford	SH Elderly	40	See Ella Grass	30						(
Essex Court	16 Main Street	Essex	Middlesex	SH Elderly	36	27	0	1	0	0	0	0	2
PineTree Apartments	15 Pine Tree Lane	Fairfield	Fairfield	SH Elderly	20	0	0	0	0	0	0	90	9
PineTree Apartments	15 Pine Tree Lane	Fairfield	Fairfield	SH Elderly	18	See Pine Tree	Apts						(
Trefoil Court	20 Trefoil Court	Fairfield	Fairfield	SH Elderly Section 8	30	See Pine Tree	Apts						(
Forest Court	1-37 Barry Lane	Farmington	Hartford	SH MRD Section 8	36	8	0	0	0	0	0	0	8
Vaple Village	75 Maple Avenue Ext.	Farmington	Hartford	SH Elderly	40	49	3	7	0	3	2	0	6
Center Village	75E New London Turnpike	Glastonbury	Hartford	SH Elderly	50	16	3	2	0	1	0	0	2
Cobbs Mill Crossing Cooperative	15 Cobbs Mill Lane	Glastonbury	Hartford	SH Limited Equity	32	2	2	2	0	0	0	0	6
Hale Farm	12 Stoneybrook Drive	Glastonbury	Hartford	SH Affordable Housing	3	15	6	15	0	0	0	0	3
Herbert Clark House	43 Canine Road	Glastonbury	Hartford	SH Congregate	45	34	0	0	0	0	0	0	3
Knox Lane Annex	10 Knox Lane	Glastonbury	Hartford	SH Elderly	40	See Center Vil	lage						(
Village Green	10 Knox Lane	Glastonbury	Hartford	SH Elderly	50	See Center Vil	lage						(
Adams Garden Apartments	4-96 Bertolf Road	Greenwich	Fairfield	SH Moderate Rental	80	116	304	234	0	23	9	0	68
Armstrong Court	1-5 Armstrong Court	Greenwich	Fairfield	SH Moderate Rental	144	See Adams Ga	arden						(
Hill House	10 Riverside Avenue	Greenwich	Fairfield	SH Congregate	38	78	0	0	0	0	0	0	7
Manor at Byram I	70 West Putnam Street	Greenwich	Fairfield	SH Moderate Rental	21	See Adams Ga	arden						(
McKenney Terrace II	73-77 Vinci Drive	Greenwich	Fairfield	SH Elderly	51	109	22	26	0	13	14	0	18
Town Hall Annex	27 Havemeyer Place	Greenwich	Fairfield	SH Mod Rental Sec 8 Rehab	28	See Adams Ga							(
Ashland Manor	91 Ashland Street	Griswold	New London	SH Elderly	30	30	0	0	0	0	0	0	3
VcCluggage Manor	230 Taylor Hill	Griswold	New London	SH Elderly	30	See Ashland M	lanor						
Grasso Gardens I	1-115 Governors Circle	Groton	New London	SH Elderly	40	0	0	0	0	0	0	7	
Grasso Gardens II	1-115 Governors Circle	Groton	New London	SH Elderly	30	See Grasso G					Ŭ		
Mystic River Homes Congregate	205 Elm Street	Groton	New London	SH Congregate	51	46	0	1	0	0	1	0	4
Pequot Village I	11-65 Village Lane	Groton	New London	SH Elderly	65	See Grasso G		1		0		0	
oquor village i	11 00 village Laite	GIOLOIT	LONGON	OT LIGHTY	00	000 010330 0	0100110						· · · ·

							African		Ethnic Native				
Development Name	Address	Municipality	County	Program	Units	Non-Minority	American	Hispanic	American	Asian	Other	Unknown	Tota
Boston Terrace	41 Boston Terrace	Guilford	New Haven	SH Elderly	40	56	2	0	0	0	0	0	5
Guilford Court	32 Guilford Court	Guilford	New Haven	SH Elderly	30	See Boston Te	errace						(
Guilford Court Ext	32 Guilford Court	Guilford	New Haven	SH Elderly	20	See Boston Te	errace						(
Centerville Village	51 Worth Street	Hamden	New Haven	SH Elderly	40	0	0	0	0	0	0	150	15
Good Cents 1 & 2	249-251 Morse Street	Hamden	New Haven	SH Affordable Housing	4	0	0	0	0	0	0	25	2
Hamden Village	66 Clifford Street	Hamden	New Haven	SH Elderly	60	See Centerville	e Village						0
Hamden Village Ext	66 Clifford Street	Hamden	New Haven	SH Elderly	50	See Centerville	e Village						(
Nount Carmel	33 Woodruff Street	Hamden	New Haven	SH Congregate	30	0	0	0	0	0	0	6	(
Mt. Carmel	33 Woodruff Street	Hamden	New Haven	SH Elderly	40	See Centerville	e Village						(
272 Cleveland Ave LLC(fka Cleve.	A 272 Cleveland Avenue	Hartford	Hartford	SH Moderate Rental	10								
95 Vine Street	95 Vine Street	Hartford	Hartford	SH MRD Section 8	31	0	18	11	0	0	0	0	29
Faith Manor	402 Albany Avenue	Hartford	Hartford	SH Elderly	40								
Rehoboth Place Cooperative	39-49 Vine Street	Hartford	Hartford	SH limited Equity	15								
Sheldon Common Cooperative	110 Martin Street	Hartford	Hartford	SH limited Equity	7								
Sheldon Common Cooperative	120-122 Martin Street	Hartford	Hartford	SH limited Equity	2								
Villa Coqui Cooperative	71-73 Chestnut Street	Hartford	Hartford	SH limited Equity	13								
42 Vernon Street	42 Vernon Street	Hartford	Hartford	SH Affordable Housing	9	0	0	0	0	0	0	0	0
655 Garden St	655 Garden Street	Hartford	Hartford	SH Affordable Housing	4	0	0	0	0	0	0	0	(
96 - 98 Martin Street	96-98 Martin Street	Hartford	Hartford	SH Moderate Rental	6	0	0	0	0	0	0	0	(
Amistad Court Cooperative	165-171 Westland Street	Hartford	Hartford	SH limited Equity	14								
Ashley / Willard	17-21 Ashley Street	Hartford	Hartford	SH Affordable Housing	57	0	0	1	0	0	0	0	1
Bacon Congregate	43 Morris Street	Hartford	Hartford	SH Congregate	23	4	6	0	0	0	0	0	1
Bowles Park	3 Berkely Drive	Hartford	Hartford	SH Moderate Rental	410	0	0	0	0	0	0	324	32
Bristol Apartments	865 Broad Street	Hartford	Hartford	SH Affordable Housing	15							-	<u> </u>
Casa Nueva Apartments	643 Broad Street	Hartford	Hartford	SH MRD Section 8	79	0	0	0	0	0	0	137	13
Casa Verde Sur	60 Wadsworth Street	Hartford	Hartford	SH MRD Section 8	39	4	6	112	0	0	0	0	12
Ed O'Neill House	107 Albany Avenue	Hartford	Hartford	SH Affordable Housing	27	0	7	15	0	0	0	0	2
Enfield - Magnolia	600 Lindenwood Drive	Hartford	Hartford	SH Moderate Rental Developer	20	0	0	0	0	0	0	0	0
Harrington Place Cooperative	146-160 Barbour Street	Hartford	Hartford	SH limited Equity	18	0	1	0	0	0	0	0	1
Horace Bushnell Apartments	4-6 Vine Street	Hartford	Hartford	SH Moderate Rental	89							-	
Jackie Schaffer Apts	711 Garden Street	Hartford	Hartford	SH Affordable Housing	10	0	51	33	0	0	0	0	8
M.J. Caruso Gables	65 Eaton Street	Hartford	Hartford	SH Elderly	36	0	0	0	0	0	0	0	0
Park Terrace I	222-248 Park Terrace	Hartford	Hartford	SH Mutual Housing	41	-	-	-	-	-	-	-	
Rose Garden Cooperative	417-427 Garden Street	Hartford	Hartford	SH limited Equity	8	0	0	0	0	0	0	0	0
Summers Square Cooperative, Inc	152-160 Wooster Street	Hartford	Hartford	SH limited Equity	9	0	0	0	0	0	0	0	0
Townley Street (aka Historic Townle		Hartford	Hartford	SH Moderate Rental	28	0	1	0	0	0	0	0	1
Ward / Affleck	88-90 Ward	Hartford	Hartford	SH Affordable Housing	14				Ū	0		0	
Westbrook Village	22 Mark Twain Drive	Hartford	Hartford	SH Moderate Rental	360	See Bowles Pa	ark						
Wolcott Place	82-84 Ward Street	Hartford	Hartford	SH MRD Section 8	18	42	10	42	0	0	0	0	9
Stonecroft Village	1 Stonecroft Drive	Hebron	Hartford	SH Elderly	25	42	0	42	0	0	0	0	9
Birchwood Terrace	41 Birchwood Terrace	Killingly	Windham	SH Elderly	40	0	0	0	0	0	0	94	9
Maple Court II	620 Upper Maple Street	Killingly	Windham	SH Congregate	40	0	0	0	0	0	0	38	3
Maple Courts	620 Upper Maple Street	Killingly	Windham	SH Congregate SH Elderly	43	See Birchwood	0	0	U	0	U	30	3
•													
Maple Courts	620 Upper Maple Street	Killingly	Windham	SH Elderly	40	See Birchwood	0 1 errace	0	0	0	0	C0	
King's Corner Manor	31-60 Kings Highway	Ledyard	New London	SH Elderly	30	0	U	U	U	U	0	60	6

							African		Ethnic Native	туре			
Development Name	Address	Municipality	County	Program	Units	Non-Minority	American	Hispanic	American	Asian	Other	Unknown	Total
Tannery Brook Cooperative, Inc	21 Tannery Brook Road Extension	Litchfield	Litchfield	SH limited Equity	16	0	0	0	0	0	0	0	0
Wells Run	130 Doyle Road	Litchfield	Litchfield	SH Elderly	30								
Common Thread Cooperative, Inc.	46 St. James Street	Manchester	Hartford	SH limited Equity	16								
March Inc.	441 South Main Street	Manchester	Hartford	SH MRD Section 8	4	0	0	0	0	0	0	0	0
Spencer Village	26-50 Pascal Lane	Manchester	Hartford	SH Elderly	40	0	0	0	0	0	0	111	111
Spencer Village Ext.	26-50 Pascal Lane	Manchester	Hartford	SH Elderly	40	See Spencer V	/illage						0
Westhill Gardens	10 Ada Lane	Manchester	Hartford	SH Congregate	37	0	0	0	0	0	0	5	5
Holinko Estates	1,2,3,4,5 Zygmont Drive	Mansfield	Tolland	SH Moderate Rental	35	14	4	8	0	11	0	0	37
Wright's Village	101-912 Wrights Way	Mansfield	Tolland	SH Elderly	30	18	1	0	0	0	1	0	20
Wright's Village	101-912 Wrights Way	Mansfield	Tolland	SH Elderly	10	See Wright's V	'illage						0
Florence S. Lord	155 South Main Street	Marlborough	Hartford	SH Elderly	24	20	0	0	0	0	0	0	20
Johnson Farms	10-285 Village Lane	Meriden	New Haven	SH Moderate Rental	52	See Yale Acres	5						0
Yale Acres	3-79 Gilbert Road	Meriden	New Haven	SH Moderate Rental	162	20	11	68	0	0	0	0	99
New Horizons	11 Nutmeg Road	Middlebury	New Haven	SH Affordable Housing	5								
SugarLoaf Terrace	1 SugarLoaf Terrace	Middlefield	Middlesex	SH Elderly Section 8	30	0	0	0	0	0	0	17	17
Luther Manor	624 Congdon Street	Middletown	Middlesex	SH Congregate	45	7	0	1	0	0	0	0	8
Marino Manor	1361 Randolph Street	Middletown	Middlesex	SH Elderly	40	46	5	0	0	0	0	0	51
Rainbow Court St	38 Ferry Street	Middletown	Middlesex	SH Affordable Housing	4								
Rockwood Acres	5-91 Daderio Road	Middletown	Middlesex	SH Moderate Rental	72	4	18	5	0	1	0	0	28
Santagelo Circle	17-106 Santangelo Circle	Middletown	Middlesex	SH Moderate Rental	50	See Rockwood	Acres						0
Sunset Ridge	400-438 Long Lane	Middletown	Middlesex	SH Moderate Rental	76	See Rockwood	Acres						0
Alberta Jagoe Commons	101-500 Alberta Jagoe Court	Milford	New Haven	SH Elderly	40	145	48	27	0	0	2	0	222
C. McKeen Village	101-111 Jepson Dr	Milford	New Haven	SH Elderly	25	See Alberta Ja	goe Commons	5					0
C. McKeen Village	45-56 Jepson Drive	Milford	New Haven	SH Elderly	40	See Alberta Ja	goe Commons	6					0
DeMaio Gardens	24-90 DeMaio Drive	Milford	New Haven	SH Elderly	30	See Alberta Ja	goe Commons	6					0
Fairway Acres	358 Wheeler Road	Monroe	Fairfield	SH Elderly	30	28	0	1	0	0	0	0	29
Freedom Village	81 Liberty Road	Montville	New London	SH Elderly	40	20	0	1	0	0	1	0	22
Independence Village	41 Milefski Drive	Montville	New London	SH Elderly	40	See Freedom \	Village						0
Eldridge	109 East Street	Morris	Litchfield	SH Elderly	20								
Oak Terrace	53 Conrad Street	Naugatuck	New Haven	SH Elderly	50	97	3	0	0	0	0	0	100
Oak Terrace Ext	53 Conrad Street	Naugatuck	New Haven	SH Elderly	40	See Oak Terra	се						0
Oak Terrace Ext	53 Conrad Street	Naugatuck	New Haven	SH Elderly	24	See Oak Terra	се						0
Oak Terrace Ext	53 Conrad Street	Naugatuck	New Haven	SH Elderly	40	See Oak Terra	се						0
Dak Terrace Ext	53 Conrad Street	Naugatuck	New Haven	SH Elderly	40	See Oak Terra	се						0
Robert E. Hutt Congregate	580 Millville Avenue	Naugatuck	New Haven	SH Congregate	36	10	0	0	0	0	0	0	10
Corbin Heights	Scattered Sites	New Britain	Hartford	SH Moderate Rental	291	0	0	0	0	0	0	0	0
Pinnacle Hts Ext	Scattered Sites	New Britain	Hartford	SH Moderate Rental	100	0	0	0	0	0	0	0	0
Security Manor	470 Burritt Street	New Britain	Hartford	SH Elderly	50	1	0	1	0	0	0	0	2
S Main Street Co-op (Willow Brook I		New Britain	Hartford	SH limited Equity	10	0	0	0	0	0	0	0	0
Washington School	370 High Street	New Britain	Hartford	SH Moderate Rental Developer	50	0	2	0	0	0	0	0	2
Beechwood Gardens	604 Whalley Avenue	New Haven	New Haven	SH Moderate Rental Developer	82	0	10	0	0	0	0	0	10
Ella B. Scantlebury	241 Dixwell Avenue	New Haven	New Haven	SH Congregate	20	1	19	0	0	0	0	0	20
Kensington Square Phase II	1339 Chapel Street	New Haven	New Haven	SH MRD Section 8	96					-	-		
Carver Building	202 Colman Street	New London	New London	SH Elderly	130	29	8	15	0	0	2	0	54
Gordon / Riozzi Courts	1-46 Riozzi Ct	New London	New London	SH Elderly	80	See Carver Bu	- ildina		-	-	_		
				- ·		Du						1	1

							African		Ethnic Native	Type			
Development Name	Address	Municipality	County	Program	Units	Non-Minority	American	Hispanic	American	Asian	Other	Unknown	Tota
Cedar Village	312-316 Cedar Street	Newington	Hartford	SH Elderly	40	39	1	2	0	1	0	0	43
Kelleher Park	241 West Hill Road	Newington	Hartford	SH Elderly	40	See Cedar Villa	ige						0
New Meadow Village	1 Mill Street Ext.	Newington	Hartford	SH Elderly	26	See Cedar Villa	ige						0
Hillside Terrace	167-A Branford Rd	North Branford	New Haven	SH Elderly	30	67	0	0	0	0	0	0	67
Hillside Terrace Ext	167 Branford Road	North Branford	New Haven	SH Elderly	30	See Hillside Te	rrace						0
Wangum Village	132 Quinn Street	North Canaan	Litchfield	SH Elderly	40	6	0	0	0	0	0	0	6
Parkside Manor	191 Pool Road	North Haven	New Haven	SH Elderly	40	0	0	0	0	0	0	128	12
Temple Pines	555 Pool Road	North Haven	New Haven	SH Elderly	30	See Parkside N	lanor						
16 School St	16 School Street	Norwalk	Fairfield	SH Affordable Housing	34	25	29	19	0	0	0	0	73
4-6 Arch St	4 Arch Street	Norwalk	Fairfield	SH Affordable Housing	8								
Colonial Village	164 West Cedar	Norwalk	Fairfield	SH Mod Rental Sec 8 Rehab	200	See 16 School	St						0
udlow (Commons) Square Congreg	a 11 Rogers Square	Norwalk	Fairfield	SH Congregate	44								
The Old Marvin	60 Gregory Boulevard	Norwalk	Fairfield	SH Congregate	50	104	12	6	0	0	0	0	12
Eastwood Court	1 - 25 Stanley Place	Norwich	New London	SH Elderly	25	22	6	5	0	3	4	0	40
Harry Schwartz Manor	382 Laurel Hill Avenue	Norwich	New London	SH Elderly	48	See Eastwood	Court						0
Hillside Apartments	27 Mopsic Court	Norwich	New London	SH MRD Section 8	26								
Hillside Terrace	2-16 Hillside Court	Norwich	New London	SH Moderate Rental	118	6	6	6	0	1	0	0	19
J.F. Kennedy Apartments	2-18 Overlook Road	Norwich	New London	SH Affordable Housing	40	2	4	2	0	2	0	0	1(
J.F. Kennedy Heights	2-5 Kennedy Drive, 1-44 Sullivan Drive	Norwich	New London	SH Moderate Rental	64	See Hillside Te	rrace						0
Velrose Park	9 - 60 Melrose	Norwich	New London	SH Moderate Rental	51	See Hillside Te	rrace						0
Rosewood Manor	335 Hamilton Avenue	Norwich	New London	SH Elderly	80	See Eastwood							0
Rosewood Manor Ext	335 Hamilton Avenue	Norwich	New London	SH Elderly	30	See Eastwood Court							0
St. Jude Common	3 Myrtle Drive	Norwich	New London	SH Congregate	51	20	1	0	0	0	0	0	21
Sunset Park	2-32 Elizabeth Street Ext.	Norwich	New London	SH Moderate Rental	53	See Hillside Terrace			-	-	-		0
Rye Field Manor	99 Ryefield Road	Old Lyme	New London	SH Elderly	39	0	0	0	0	0	0	20	20
Silverbrook Estates	100 Red Cedar Road	Orange	New Haven	SH Congregate	45	48	1	1	0	2	0	0	52
Crestview Ridge	100 Stakum Circle	Oxford	New Haven	SH Elderly	34	30	1	0	0	1	2	0	34
Sunny Acres	41 Sunny Acres	Plainfield	Windham	SH Elderly	40	4	0	0	0	0	0	0	4
Center View Manor	234 East Street	Plainville	Hartford	SH Elderly	30	87	2	3	0	0	0	0	92
Sunset Village	20 Stillwell Drive	Plainville	Hartford	SH Elderly	40	See Center Vie	-		•	0		0	0
Woodmoor Village	234 East Street	Plainville	Hartford	SH Elderly	50	See Center Vie							0
Gosinski Park	31 Gosinski Park	Plymouth	Litchfield	SH Elderly	30	See Center vie	w manoi						- 0
Gosinski Park Ext	31 Gosinski Park	Plymouth	Litchfield	SH Elderly	30								<u> </u>
	400 Deerfield Road		Windham			27	1	0	0	0	0	0	
Seely Brown Village		Pomfret	Middlesex	SH Congregate	32 50	7	1	0	0	0	0	0	28
Quarry Heights	208 Main Street	Portland		SH Elderly				0	0	0	0	0	
Quarry Heights Ext	208 Main Street	Portland	Middlesex	SH Elderly	20	See Quarry He	-	^	6	<u> </u>		40	0
Linclon Park	1-12 Lincoln Park Road	Preston	New London	SH Elderly	40	0	0	0	0	0	0	19	19
Robert Bulger Apartments	218 Woodstock Avenue	Putnam	Windham	SH Elderly Section 8	27	23	0	0	0	0	1	0	24
Walter Crabtree Apartments	6-40 Philip Street	Putnam	Windham	SH Elderly	20	25	0	0	0	0	1	0	26
Wm. St. Onge Apartments	218 Woodstock Avenue	Putnam	Windham	SH Elderly	20	See Walter Cra					-		0
Ballard Green	21-25 Gilbert Street	Ridgefield	Fairfield	SH Elderly	40	59	0	1	0	0	0	0	60
Ballard Green Ext	21-25 Gilbert Street	Ridgefield	Fairfield	SH Elderly	20	See Ballard Gre							0
Prospect Ridge Congregate	51 Prospect Ridge	Ridgefield	Fairfield	SH Congregate	34	See Ballard Gre	een						0
Greenfield Village Coop Assoc. Inc	41A Marshall Road	Rocky Hill	Hartford	SH limited Equity	10								
Harold J. Murphy Apartments	20 School Street	Rocky Hill	Hartford	SH Elderly	30	0	0	0	0	0	0	45	45
Rocky Hill Seniors	36 Willow Road	Rocky Hill	Hartford	SH Elderly	40	See Harold J M	lurphy Apts.	<u> </u>					0

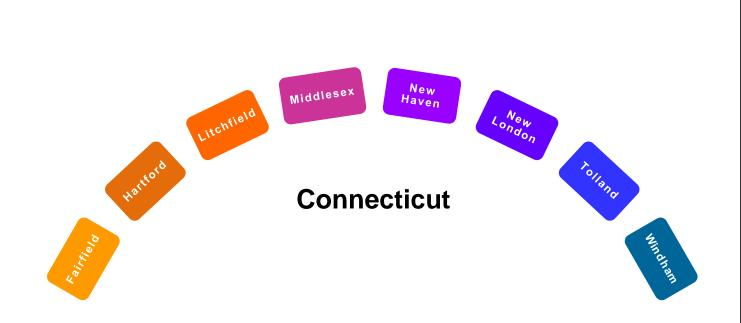
Section Seven Multifamily Developments' Tenants Profile State Housing Portfolio

									Ethnic	Туре			
Development Name	Address	Municipality	County	Program	Units	Non-Minority	African American	Hispanic	Native American	Asian	Other	Unknown	Totals
Castle Heights	1-34 Seymour Avenue	Seymour	New Haven	SH Moderate Rental	31	58	35	27	1	2	0	0	123
Hoffman Heights	18 Chamberlain Road	Seymour	New Haven	SH Moderate Rental	5	See Castle Hei	ghts						0
Smith Acres	1-23 Chamberlain Road	Seymour	New Haven	SH Moderate Rental	19	See Castle Hei	ghts						0
Smith Acres Ext	24-42 Chamberlain Road	Seymour	New Haven	SH Moderate Rental	26	See Castle Hei	ghts						0
Sharon Ridge	6-14 Sharon Ridge Road	Sharon	Litchfield	SH Moderate Rental	20	39	1	1	0	0	0	1	42
Devaux Apartments	91 Howe Street	Shelton	Fairfield	SH Elderly	40	55	6	9	0	0	0	0	70
Sinsabaugh Heights	187 Meadow Street	Shelton	Fairfield	SH Elderly	40	See Devaux Ap	ots						0
Sinsabaugh Heights II	187 Meadow Street	Shelton	Fairfield	SH Elderly	40	See Devaux Ap	ots						0
Murphy Apartments	1600 Hopmeadow Street	Simsbury	Hartford	SH Elderly	40	2	1	0	0	0	0	0	3
Murphy Apartments Ext	1600 Hopmeadow Street	Simsbury	Hartford	SH Elderly	30	See Murphy Ap	ots.						0
Virginia Connolly	1600 Hopmeadow Street	Simsbury	Hartford	SH Congregate	40	12	0	0	0	0	2	0	14
Flax Hill	30 Foster Street	South Windsor	Hartford	SH Elderly	40								
Wapping Mews	50 Elm Street	South Windsor	Hartford	SH Elderly	30								
Forgione Terrace	408 Main Street	Southington	Hartford	SH Elderly	40	170	2	1	0	1	0	0	174
Gen. Pulaski Terrace	6 Carter Lane	Southington	Hartford	SH Elderly	40	See Forgione T	errace						0
Lincoln Lewis Terrace	43 Academy Street	Southington	Hartford	SH Elderly	40	See Forgione T	errace						0
Zdunczyk Terrace	500 Pleasant Street	Southington	Hartford	SH Elderly	40	See Forgione T	errace						0
Zdunczyk Terrace Ext	500 Pleasant Street	Southington	Hartford	SH Elderly	20	See Forgione T	errace						0
Shetucket Village	8 Wall Street	Sprague	New London	SH Elderly	20	14	0	0	0	0	0	0	14
Avery Park	55 West Street	Stafford	Tolland	SH Elderly	40	9	0	0	0	0	0	0	9
Avery Park Ext	65 West Street	Stafford	Tolland	SH Elderly	40	See Avery Park	(0
Avery Park Ext	55 West Street	Stafford	Tolland	SH Elderly	30	See Avery Park	(0
Edward Czescik Homes	186 Greenwich Avenue	Stamford	Fairfield	SH Elderly	50	0	0	1	0	0	0	0	1
Lawn Hill Terrace	22-238 Custard Street	Stamford	Fairfield	SH Moderate Rental	206	2	35	20	0	6	0	0	63
Oak Park	51-163 Dale Street	Stamford	Fairfield	SH Moderate Rental	168	See Lawn Hill T	errace						0
Parkside Gables	295 West Main Street	Stamford	Fairfield	SH Mutual Housing	69								
The Atlantic	221 Atlantic Street	Stamford	Fairfield	SH Elderly	28	19	9	3	0	0	0	0	31
Vidal Court	42-74A Merrell Avenue	Stamford	Fairfield	SH Moderate Rental	216	See Lawn Hill T	errace						0
Wormser Congregate	28 Vine Street	Stamford	Fairfield	SH Congregate	40	35	3	1	0	1	0	0	40
E. K. Richmond Homes	1 Connecticut Avenue	Stonington	New London	SH Elderly	50	40	0	0	0	0	0	0	40
E. K. Richmond Homes Ext	1 Connecticut Avenue	Stonington	New London	SH Elderly	10	See E.K. Richn	nond						0
Lucas Gardens	125 Arbor Street	Stratford	Fairfield	SH Elderly	30	95	80	50	0	1	0	0	226
Lucas Gardens II	125 Arbor Street	Stratford	Fairfield	SH Elderly	23	See Lucas Gar	dens						0
Meadowview Manor	170 McPadden Drive	Stratford	Fairfield	SH Moderate Rental	100	15	60	26	0	0	2	0	103
Shiloh Gardens	175 Henry Avenue	Stratford	Fairfield	SH Elderly	60	See Lucas Gar	dens						0
Broder Place	125 Bridge Street	Suffield	Hartford	SH Elderly	20	0	0	0	0	0	0	15	15
Laurel Court	133 Bridge Street	Suffield	Hartford	SH Elderly	30	See Broder Pla	•		-	-	-		0
Maple Court	81 Bridge Street	Suffield	Hartford	SH Elderly	20	See Broder Place							0
Green Manor	1 Union Street	Thomaston	Litchfield	SH Elderly	30	0	0	0	0	0	0	46	46
Green Manor	1 Union Street	Thomaston	Litchfield	SH Elderly	32	See Green Mar					Ŭ		0
Gladys Green Apartments	500 Riverside Dr (Rt 12)	Thompson	Windham	SH Elderly	30	0	0	0	0	0	0	14	14
Pineview Court	500 Riverside Dr (Rt 12)	Thompson	Windham	SH Elderly	40	See Gladys Gr							0
River Mill Village (formerly Three R		Thompson	Windham	SH Affordable Housing	53	0	0	0	0	0	0	0	0
Old Post Road	763 Tolland Stage Rd	Tolland	Tolland	SH Elderly	30	44	0	0	0	0	0	0	44
Riverside School Cooperative, Inc.		Torrington	Litchfield	SH limited Equity	12		0	0	0	U	0	U	
					36	0	0	0	0	0	0	6	6
Henry S. Stern Village	210 Hedgehog Circle	Trumbull	Fairfield	SH Congregate	36	0	0	0	0	0	0	6	6

							African		Ethnic Native	Type			
Development Name	Address	Municipality	County	Program	Units	Non-Minority	American	Hispanic	American	Asian	Other	Unknown	Tota
Stern Village	55-100 Hedgehog Circle	Trumbull	Fairfield	SH Elderly	50	0	0	0	0	0	0	51	51
Stern Village	100-158 Hedgehog Circle	Trumbull	Fairfield	SH Elderly	50	See Stern Villa	ge						0
Stern Village	159-186 Hedgehog Circle	Trumbull	Fairfield	SH Elderly	58	See Stern Villa	ge						0
Stern Village	1-54 Hedgehog Circle	Trumbull	Fairfield	SH Elderly	28	See Stern Villa	ge						0
Francis J. Pitkat Congregate	80 Franklin Street	Vernon	Tolland	SH Congregate	43	1	0	0	0	1	0	0	2
Grove Court	55 Grove Street	Vernon	Tolland	SH Elderly	24	33	0	0	0	2	1	0	36
Grove Court Ext	55 Grove Street	Vernon	Tolland	SH Elderly	30	See Grove Cou	ırt						0
Westview Apartments	100 West Street	Vernon	Tolland	SH Moderate Rental Developer	50	0	0	0	0	0	0	0	0
Greenwood Manor	138 Main Street (School Street)	Voluntown	New London	SH Elderly	20	13	0	0	0	0	0	0	13
Eastside Terrace	10-39 East Terrace	Wallingford	New Haven	SH Elderly	30	172	2	6	0	1	1	0	18
John P. Savage	1 - 34 Martin Avenue	Wallingford	New Haven	SH Elderly	35	See Eastside T	errace						
McGuire Court	1-50 McGuire Court	Wallingford	New Haven	SH Elderly	50	See Eastside T	errace						
McKenna Court	1-30 Wharton Brook	Wallingford	New Haven	SH Elderly Section 8	30	See Eastside T	errace						
Southside Terrace	1-40 Southside Terrace	Wallingford	New Haven	SH Elderly	40	See Eastside T	errace						
Ulbrich Heights	25-73 Warton Brook Drive	Wallingford	New Haven	SH Moderate Rental	88	331	20	38	0	0	1	0	39
Ulbrich Heights Ext	1 - 50 McGuire Court	Wallingford	New Haven	SH Moderate Rental	44	e Ulbrich Heigh							
Dodge Farms	16 Brinsmade Road	Washington	Litchfield	SH Moderate Rental	14	je snanovje							
Cherry St Cooperative	115-125 Cherry Street	Waterbury	New Haven	SH limited Equity	6								
Dotti Dewar Cooperative	140 Fulkerson Drive	Waterbury	New Haven	SH limited Equity	12								
Hillside View	140 Fulkerson Drive	Waterbury	New Haven	SH limited Equity	18	-							
Lawrence Street	30 Lawrence Street	Waterbury	New Haven	SH limited Equity	10								
Nilsa Marrero	140 Fulkerson Drive	Waterbury	New Haven	SH limited Equity	18								
Sunset Ridge	140 Fulkerson Drive	Waterbury	New Haven	SH limited Equity	18								
Unity Square	140 Fulkerson Drive	Waterbury	New Haven	SH limited Equity	18								
Windy Lane	140-9B Fulkerson Drive	Waterbury	New Haven	SH limited Equity	18								
Liberty Hall Apartments	575 South Main Street	Waterbury	New Haven	SH Affordable Housing	16	0	5	9	0	2	0	0	10
, ,					76	0	0	0	0	0	0	0	0
William V. Begg Apartments*	1106 Bank Street	Waterbury	New Haven	SH Elderly			0		-	0	-	-	-
Buckingham Terrace	935 Buckingham Street	Watertown	Litchfield	SH Elderly	40	35	•	0	0	0	0	0	35
Country Ridge	1091 Buckingham Street	Watertown	Litchfield	SH Elderly	40	See Buckingha							0
Truman Terrace	100 Steele Brook Road	Watertown	Litchfield	SH Elderly	40	See Buckingha							0
Brace Dale Cooperative	91-93 Brace Road	West Hartford	Hartford	SH limited Equity	4	0	0	0	0	0	0	0	0
Elm Grove	11 Grove Street	West Hartford	Hartford	SH Elderly	40	1	0	2	0	0	0	0	3
Flagg Road	30 Flagg Road	West Hartford	Hartford	SH limited Equity	10	0	0	0	0	0	0	0	0
Patchogue Place Cooperative	1317 Boston Post Road	Westbrook	Middlesex	SH limited Equity	12								
Worthington Manor	34 Worthington Drive	Westbrook	Middlesex	SH Elderly	32	18	0	0	0	0	0	0	18
Canal Park	5 Canal Street	Westport	Fairfield	SH Elderly Section 8	50	16	1	2	0	0	0	0	19
Sasco Creek Village	1655 Park Road East	Westport	Fairfield	SH Moderate Rental	35	103	35	27	0	2	2	0	16
Comhall Conv	55A Lanchester Road	Wethersfield	Hartford	SH Elderly	1	0	0	0	0	0	0	0	0
Adams Apartments	55 Lanchester Road	Wethersfield	Hartford	SH Elderly	29	16	2	5	0	0	0	0	23
Harvey R. Fuller	31 Butler Street	Wethersfield	Hartford	SH Elderly	32	3	0	2	0	0	0	0	5
Highvue Terrace	83 Highview Avenue	Wethersfield	Hartford	SH Moderate Rental	28	17	6	16	0	0	0	0	39
James Devlin Court	60 Lanchester Road	Wethersfield	Hartford	SH Elderly	50	7	2	3	0	0	0	0	1
Greenwoods Garden Apartments	49 Gay Street	Winchester	Litchfield	SH Elderly	14	24	0	0	0	0	0	0	2
Eastman Curran Terrace	47 Emerald Avenue	Windham	Windham	SH Moderate Rental	78	27	16	52	0	0	2	0	9
Hevrin Terrace	22 Emerald Avenue	Windham	Windham	SH Mod Rental Sec 8 Rehab	90	18	8	50	0	0	1	0	77
Jonathan Trumbull Terrace	10 Valley Street Ext.	Windham	Windham	SH Elderly	40	0	0	0	0	0	0	0	0

									Ethnic	: Туре						
Development Name	Address	Municipality	County	Program	Units	Non-Minority	African American	Hispanic	Native American	Asian	Other	Unknown	Totals			
Rev. Honan Terrace	19, 20 Coral Street	Windham	Windham	SH Elderly	50	0	0	0	0	0	0	0	0			
Terry Court	102-106 Union Street	Windham	Windham	SH Moderate Rental	68	14	5	19	0	0	0	0	38			
Union St Cooperative, Inc	535 High Street	Windham	Windham	SH limited Equity	7											
Millbrook Village	35 Mack Street	Windsor	Hartford	SH Elderly	60	16	10	2	0	0	2	0	30			
Shad Run Terrace	40 Henry Street	Windsor	Hartford	SH Elderly	30	See Millbrook	Village						0			
Shad Run Terrace Ext	40 Henry Street	Windsor	Hartford	SH Elderly	22	See Millbrook	See Millbrook Village See Millbrook Village						0			
Southwest Terrace Apartments	124 Southwest Avenue	Windsor Locks	Hartford	SH Elderly	40	44	3	4	0	1	0	0	52			
New Roxbury Village	60 Butts Road	Woodstock	Windham	SH Elderly	24	3	0	0	0	0	0	0	3			
-				330	13,950	4,175	1,330	1,746	4	105	84	1,583	9,027 9,027			

Did not report



Section Eight

Promotion of Fair Housing Choice & Racial & Economic Integration

Section 8 illustrates how CHFA fulfills its mission of increasing the supply and availability of affordable housing for low- and moderate-income households while mindful of promoting fair housing choice, racial and economic integration in Connecticut.

PROMOTION OF FAIR HOUSING CHOICE and RACIAL AND ECONOMIC INTEGRATION

The Connecticut Housing Finance Authority (CHFA) is committed to promoting social, racial, and economic integration in all of its housing programs in accordance with CGS Sec. 8-37bb. This section describes the general policy framework in which CHFA operates its programs and the practices of the Authority that support promoting fair housing choice and racial and economic integration. These efforts promote housing choice for renters and prospective first-time homebuyers.

POLICY FRAMEWORK

The Connecticut Housing Finance Authority (CHFA) operates under the general policy objectives of the:

2005 – 2010 Conservation and Development Policies Plan (the "C&D Plan") 2010 – 2015 Consolidated Plan for Housing and Community Development (the "ConPlan") 2010 – 2015 State Long-Range Housing Plan ("Long Range Plan")

By statute, the Authority's Annual Budget and Plan must be consistent with the Long Range Housing Plan, developed by the Department of Economic and Community Development (DECD) in collaboration with the Authority, other state agencies, and advocacy groups. The Annual Budget and Plan of Operations is adopted each year by the Authority's Board of Directors of whose members include the Secretary of the Office of Policy and Management, the Commissioners of the Departments of Economic and Community Development and Banking, and the State Treasurer and members of the public.

2005 - 2010 Conservation and Development Policies Plan (the "C&D Plan")

The role of the C&D Plan provides the policies that guide the planning and decision-making processes of state government. The Plan provides six Growth Management Principals (GMPs) with the first two most directly relevant to Authority's activities:

<u>Growth Management Principal #1</u> - Redevelop and Revitalize Regional Centers and Areas with Existing or Currently Planned Physical Infrastructure.

<u>Growth Management Principal #2</u> - Expand Housing Opportunities and Design Choices to Accommodate a Variety of Housing Types and Needs.

<u>Growth Management Principal #3</u> – Concentrate Development Around Transportation Nodes and Along Major Transportation Corridors to Support the Viability of Transportation Options.

<u>Growth Management Principal #4 –</u> Conserve and Restore the Natural Environment, Cultural and Historical Resources, and Traditional Rural Lands.

<u>Growth Management Principal #5 –</u> Protect and Ensure the Integrity of Environmental Assets Critical to Public Health and Safety.

<u>Growth Management Principal #6 –</u> Promote Integrated Planning Across All Levels of Government to Address Issues on a Statewide, Regional and Local Basis.

the "C&D Plan" continued

Recent amendments to state statutes have delayed the revision process for the Conservation and Development Policies Plan for 2013 – 2018. The current State C&D Plan, which was adopted in 2005, will remain in effect until the 2013 legislative session when the General Assembly is scheduled to vote on adopting the next plan revision.

2010 - 2015 Consolidated Plan for Housing and Community Development (the "ConPlan")

Developed by the State Department of Economic and Community Development (DECD), with the assistance and support of CHFA, the State's ConPlan is a comprehensive five-year plan designed to help ensure continued funding for housing and community development activities. Designed to work in harmony with the State Long-Range Housing Plan, the ConPlan focuses on the state's administration of four federal housing and community block grant programs.

The ConPlan identifies the housing needs and priorities within the State and provides annual updates and performance reports. This framework guides the Authorities financing for multifamily rental housing, Low-Income Housing Tax Credit (LIHTC) allocation, the targeting of home mortgage programs for municipalities and non-profit organizations, and other Authority development programs.

2010 – 2015 State Long-Range Housing Plan ("Long Range Plan")

The Department of Economic and Community Development (DECD) together with the Connecticut Housing Finance Authority (CHFA) developed the proposed State Long Range Housing Plan 2010-2015. The Long Range Plan incorporates responsible growth as an overarching policy to guide development that will "enhance the long-term quality of life for current and future generations of Connecticut residents. Responsible growth supports a vibrant and resilient economy and maximizes previous investments in infrastructure in Connecticut while preserving its natural resources, distinctive landscapes, historic structures, landmarks, and villages."

Consistent with this overarching policy the 2010-2015 Long Range Plan identifies three goals to guide state housing programs through:

- Promoting fair housing and housing choice,
- Increasing and preserving the supply of quality affordable housing; and
- Emphasizing the need for homeless prevention, rapid re-housing, and supportive housing

The Authority pursues its specific financing programs for homeownership, rental and special needs housing mindful of and consistent with the guidance provided by these State-planning documents. In addition, CHFA works to eliminate housing discrimination and to ensure equal housing opportunity for all people through education, outreach, public policy initiatives, and enforcement. All housing developed through the Authority's financing programs is subject to Fair Housing laws and Affirmative Fair Marketing requirements.

CHFA achieves these objectives while promoting economic integration and choice by:

- Working with community based organizations, developers, and local policy makers on the need for affordable housing, fair growth and the promotion of racial and economic integration;
- Identifying and eliminating predatory lending practices of lenders that damage the economic structure of lowincome communities;
- Providing lower cost permanent mortgage financing to developers and individuals statewide; making feasible affordable rental housing and first-time home purchases; providing affordable housing choices statewide;
- Providing financing to those wishing to reinvest in existing affordable assisted rental housing to improve the quality of life for residents and ensure that this housing remains a viable choice for low-income residents long into the future;
- Providing emergency mortgage assistance and other special initiatives to help current homeowners avoid foreclosure and stay in their homes;
- Providing technical assistance to developers to make them aware of, and remain in compliance with, the latest ADA requirements for affordable rental housing;
- Establishing architectural standards in the design of rental housing to ensure that units are barrier-free and promote accessibility;
- Working with and supporting Community Development Financial Institutions (CDFI's) and technical assistance providers to enhance their investment programs and technical support initiatives across the State; and
- Organizing homebuyer training for real estate agents, property owners and managers, social service agencies and others involved in the housing industry; provide homebuyer training and counseling to educate borrowers on how to apply for and/or obtain safe, decent, and affordable housing.

CHFA PROGRAM ACTIVITY

The Connecticut Housing Finance Authority (CHFA) continues its mission to provide citizens with safe, decent and affordable housing through a range of programs designed to foster new housing development, homeownership, and expanded housing choice.

HOMEOWNERSHIP PROGRAMS AND ACTIVITIES

Helping First-Time and Current Homebuyers

The Authority's single-family mortgage programs provide low cost first mortgage financing for qualified low-and moderate-income first-time homebuyers. It also provides down-payment assistance in the form of a second mortgage, for those homebuyers seeking a low cost CHFA first mortgage loan but lacking funds for downpayment and closing costs. CHFA provides opportunities to purchase homes in urban areas without regard to income (providing certain sales price limits are met).

Several programs offered to expand homeownership choices are available to specific targeted groups:

- Homeownership Program aimed at residents living in subsidized housing,
- Home of Your Own (HOYO) program to assist persons with disabilities achieve the dream of homeownership,
- Section 8 Homeownership Voucher program helps very low-income renters use their voucher to help pay their monthly mortgage payment.
- Military, Police officers, and Teachers Programs offers reduced mortgage rates
- Reverse Annuity Mortgage (RAM) program allows elderly homeowners with long-term care needs help pay for services while in their own home rather than in an institution. During this reporting period, staff assisted with eleven legislative-sponsored senior fairs across the state attended by over 1,100 individuals. Presentations were given on eligibility guidelines for the Reverse Annuity Mortgage (RAM) program designed for homeowners of single family houses or condos who are at least 70 years old and have a long-term care need.

CHFA strives to better educate Connecticut residents on their programs as well as to prepare prospective first time homebuyers how to make the right choices while purchasing their first home. CHFA-approved housing counselors provide free services to Connecticut homeowners and in isolated cases may assist in identifying possible solutions to their financial issues. During this reporting period, Authority staff participated in 31 seminars and/or outreach events with over 2,700 attendees promoting CHFA Homebuyer Programs. Attendees included prospective homebuyers and Realtors® seeking to understand the programs offered by CHFA.

The Authority continues to help Connecticut homeowners avoid foreclosure. CHFA has partaken in ten foreclosure prevention fairs and expositions to help current homeowners maintain their current residence. These events drew over 3,900 individuals. The Federal Emergency Homeowners' Loan Program (FEHLP), a foreclosure prevention program launched by the Department of Urban Development (HUD) in April 2010 was a huge success.

HUD initially allocated \$33 million to CHFA with a goal of helping 640 homeowners in Connecticut, but overwhelming response to the program prompted HUD to provide additional funding for Connecticut, increasing the amount for loan assistance to \$55 million. With this funding, CHFA was able to provide a total of 968 assistance loans to homeowners.

Continued:

CHFA also administers the following refinancing and loan programs to assist distressed homeowners:

<u>CT FAMLIES</u> Program – designed to help individuals and families who are delinquent or anticipate becoming delinquent on their Fixed or Adjustable Rate Mortgage (ARM) refinance to a low-interest, 30-year fixed rate mortgage.

<u>Homeowner's Equity Recovery Opportunity</u> (HERO) Program – authorizes the Authority to purchase eligible mortgages directly from lenders, make available alternative financing to borrowers in the form of HERO loans that provide for affordable repayment plans and finance the purchase of foreclosed properties.

<u>Emergency Mortgage Assistance Program</u> (EMAP) – designed to provide loans for emergency mortgage assistance payments to eligible homeowners suffering a financial hardship.

The Authority's' Call Center, designed to assist homeowners facing foreclosure, made 2,340 referrals to housing counseling agencies for foreclosure prevention counseling services. CHFA's network of counseling agencies served 4,346 clients: 2,137 for pre-purchase counseling and 2,209 for foreclosure prevention counseling.

All Authority single-family program mortgage loans are designed to assist Connecticut residents in obtaining a low, fixed-rate 30-year mortgage loan and are originated through a network of over 100 participating lenders across the state. All lenders enter into a Master Commitment Agreement for Mortgage Purchase with the Authority, in which they represent and agree that each loan has been originated in compliance with all requirements of federal and state law, including laws relative to equal opportunity in credit and home mortgage lending. Additionally, all lenders must specifically agree and warrant that they will not discriminate or permit discrimination against any persons or groups of persons on the grounds of race, color, creed, national origin and ancestry, religion, sex, marital status, physical or mental disability, or in any manner prohibited by the laws of the United States or the State of Connecticut.

RENTAL HOUSING DEVELOPMENT

Programs and Activities

In its effort to increase the supply and availability of affordable housing for low- and moderate-income households, CHFA offers financing tools to both for-profit and not-for-profit developers. This assists developers achieve feasibility for rental housing development and provide additional affordable housing opportunities and choices that otherwise would not be available. All owners of developments financed by the Authority are required to provide an Affirmative Fair Housing Marketing Plan, which identifies the following key components:

- Description of the area of the development;
- Media to be used for marketing;
- Methods to market units to attract prospective buyers or tenants of all minority and majority groups; and
- Group (s) least likely to apply without special outreach.

Continued:

This Plan must describe the efforts that the project and management will maintain throughout the life of the property to ensure that residents are provided with decent, safe, and sanitary housing. Throughout the term of the mortgage, progress is monitored to ensure that units meet program qualifications and promote Fair Housing while protecting assets and bondholders' investments in CHFA bonds.

Other Related Activities That Support Housing Choice And Opportunity for Low-Income Households

During this reporting period, CHFA engaged in various activities to ensure the quality management and maintenance of affordable rental homes under its oversight, and to enhance the quality of life for residents of these properties. This important long term work is put into action to ensure that this affordable housing continues to provide long term quality housing opportunities for those in need. A summary of these activities follows:

<u>Professional Development</u>: CHFA's multifamily underwriting division reached out to members of the affordable housing development community by holding training seminars to help the development community provide quality affordable housing opportunities for low-income households. Events focused on the technical aspects of available programs, including the Low-Income Housing Tax Credit (LIHTC) and Housing Tax Credit Contribution (HTCC) Programs. Participants of these seminars included developers, contractors, architects, owners, financial consultants, and housing authority personnel. In addition to the valuable knowledge gained from the training seminars, all brought their collective experience to the table and shared ideas with one another.

<u>Process Improvement</u>: Improvements to the CHFA/DECD Consolidated Application continue as enhanced communication and processing between the two agencies work together to improve the delivery of affordable housing. This application will be used by Multifamily Rental Housing Developers to apply for funding from CHFA and/or DECD; rollout date is expected in the 4th quarter of 2011.

<u>Fair Housing Training</u>: CHFA sponsored an in-house staff training session on Fair Housing that included current case law and resources available for residents as well as case studies that will better equip CHFA staff in responding to issues that may arise at the property level as a part of CHFA's ongoing asset management oversight.

<u>Property Performance</u>: Enhancements made to a risk-rating model that stores valuable data on a properties' performance. Data stored comes in areas of management, physical conditions, and health and safety issues.

<u>Property Compliance Training</u>: In its effort to preserve tax credits allocated, Authority staff offered Tax Credit Compliance training to educate and provide owners and property managers with the information needed to remain in compliance with the program, while keeping these units available to very low-income residents.

CHFA will continue its focus on planning for the preservation of publicly financed rental housing for low-and moderateincome households throughout the State. By embarking on new and innovative ways to meet the social needs of those currently residing in Authority-financed developments as well as those seeking to utilize Authority programs, CHFA will continue to support availability of these safe, decent, and affordable housing opportunities as a choice for low- and moderate-income households.